

> UNITED STATES DEPARTMENT OF THE INTERIOR NATIONAL PARK SERVICE

NATIONAL REGISTER OF HISTORIC PLACES PROPERTY PHOTOGRAPH FORM

FOR NPS	USE O	NLY		
RECEIVE	D			
DATE EN	TERED			

SEE INSTRUCTIONS IN HOW TO COMPLETE NATIONAL REGISTER FORMS TYPE ALL ENTRIES ENCLOSE WITH PHOTOGRAPH

1 NAME

HISTORIC Los Alamos Scientific Laboratory


AND/OR COMMON Los Alamos Scientific Laboratory

2 LOCATION			_	
CITY, TOWN Los Alamos	VICINITY OF State Route 4	COUNTY Los Alamos	STATE New Mexico	
3 PHOTO REFERENC	E	· · · · · · · · · · · · · · · · · · ·		
PHOTO CREDIT National Park Service		DATE OF PHOTO July 1974		
NEGATIVE FILED AT SWRO: National Regist	er Property photo fil	e Neg. No. 15690		
IDENTIFICATION				

DESCRIBE VIEW, DIRECTION, ETC. IF DISTRICT, GIVE BUILDING NAME & STREET

PHOTO NO.

Private residence; Fermor Church House, 1984 Peach Street from the east



> UNITED STATES DEPARTMENT OF THE INTERIOR NATIONAL PARK SERVICE

NATIONAL REGISTER OF HISTORIC PLACES PROPERTY PHOTOGRAPH FORM

FOR NPS L	JSE ONLY	
RECEIVED		
DATE ENTI	PED	

SEE INSTRUCTIONS IN HOW TO COMPLETE NATIONAL REGISTER FORMS TYPE ALL ENTRIES ENCLOSE WITH PHOTOGRAPH

1	NAME
2 - k	

HISTORIC

Los Alamos Scientific Laboratory

AND/OR COMMON

Los Alamos Scientific Laboratory

2 LOCATION


	city.town Los Alamos	VICINITY OF State Route 4	COUNTY Los Alamos	state New Mexico	
3	PHOTO REFERENC	E			
	PHOTO CREDIT National Park Service NEGATIVE FILED AT SWRO: National Registe	er Property photo file	DATE OF PHOTO July 1974 Neg. No. 15693		
4	IDENTIFICATION			•	
	DESCRIBE VIEW, DIRECTION, ETC. IF DI Baker House 1999 Junip			PHOTO NO.	

"Spruce Cottage."



> UNITED STATES DEPARTMENT OF THE INTERIOR NATIONAL PARK SERVICE

NATIONAL REGISTER OF HISTORIC PLACES PROPERTY PHOTOGRAPH FORM



SEE INSTRUCTIONS IN HOW TO COMPLETE NATIONAL REGISTER FORMS TYPE ALL ENTRIES ENCLOSE WITH PHOTOGRAPH

1 NAME

HISTORIC

Los Alamos Scientific Laboratory

AND/OR COMMON

Los Alamos Scientific Laboratory

2	LOCATION			
	CITY, TOWN Los Alamos	VICINITY OF State Route 4	COUNTY Los Alamos	STATE New Mexico
3	PHOTO REFERENCE	Etter -		
	PHOTO CREDIT		DATE OF PHOTO	
	National Park Service NEGATIVE FILED AT		July 1974	
	SWRO: National Register	Property photo file	Neg. No. 15696	
4	IDENTIFICATION			

DESCRIBE VIEW, DIRECTION, ETC. IF DISTRICT, GIVE BUILDING NAME & STREET Ashley Pond; Central Avenue toward Trinity Drive. Los Alamos PHOTO NO.

Community Center on left.



UNITED STATES DEPARTMENT OF THE INTERIOR NATIONAL PARK SERVICE

NATIONAL REGISTER OF HISTORIC PLACES PROPERTY PHOTOGRAPH FORM

FOR NP	SUSE	NIY		
RECEIV	ED			
DATEE	NTEREC			

SEE INSTRUCTIONS IN HOW TO COMPLETE NATIONAL REGISTER FORMS TYPE ALL ENTRIES ENCLOSE WITH PHOTOGRAPH

1 NAME

HISTORIC

Los Alamos Scientific Laboratory

AND/OR COMMON

Los Alamos Scientific Laboratory

2	LOCATION				
	CITY, TOWN Los Alamos	State Route 4	COUNTY Los Alamos	New Mexico	
3	PHOTO REFEREN	ICE			
	PHOTO CREDIT Benjamin Levy		DATE OF PHOT 1974	ro	
	NEGATIVE FILED AT Washington Office				


IDENTIFICATION

DESCRIBE VIEW. DIRECTION, ETC. IF DISTRICT, GIVE BUILDING NAME & STREET Front (south) facade: 1967 Peach Street PHOTO NO.



> UNITED STATES DEPARTMENT OF THE INTERIOR NATIONAL PARK SERVICE

NATIONAL REGISTER OF HISTORIC PLACES PROPERTY PHOTOGRAPH FORM



SEE INSTRUCTIONS IN HOW TO COMPLETE NATIONAL REGISTER FORMS TYPE ALL ENTRIES ENCLOSE WITH PHOTOGRAPH

1 NAME

HISTORIC

Los Alamos Scientific Laboratory

AND/OR COMMON

Los Alamos Scientific Laboratory

LOCATION

city, town Los Alamos	VICINITY OF State Route 4	COUNTY Los Alamos	STATE New Mexico	
3 PHOTO REFEREN	CE			
рното скедіт Benjamin Levy		DATE OF РНОТО 1974		
NEGATIVE FILED AT Washington Office				

IDENTIFICATION


DESCRIBE VIEW, DIRECTION, ETC. IF DISTRICT, GIVE BUILDING NAME & STREET Rear (east) facade: 1315 20th Street.

PHOTO NO.



> UNITED STATES DEPARTMENT OF THE INTERIOR NATIONAL PARK SERVICE

NATIONAL REGISTER OF HISTORIC PLACES PROPERTY PHOTOGRAPH FORM



SEE INSTRUCTIONS IN HOW TO COMPLETE NATIONAL REGISTER FORMS TYPE ALL ENTRIES ENCLOSE WITH PHOTOGRAPH

1 NAME

HISTORIC Los Alamos Scientific Laboratory

AND/OR COMMON Los Álamos Scientific Laboratory

2 LOCATION				
CITY, TOWN Los Alamos	VICINITY OF State Route 4	COUNTY Los Alamos	state New Mexico	
3 PHOTO REFERE			New Mexico	
PHOTO CREDIT		DATE OF PHOTO		
Benjamin Levy NEGATIVE FILED AT		1974		
Washington Office				
IDENTIFICATIO	NT			

IDENTIFICATION

DESCRIBE VIEW, DIRECTION, ETC. IF DISTRICT, GIVE BUILDING NAME & STREET


PHOTO NO.

Front (south) facade of the original power house, 2150 Juniper Street.



UNITED STATES DEPARTMENT OF THE INTERIOR NATIONAL PARK SERVICE

NATIONAL REGISTER OF HISTORIC PLACES **PROPERTY PHOTOGRAPH FORM**



SEE INSTRUCTIONS IN HOW TO COMPLETE NATIONAL REGISTER FORMS TYPE ALL ENTRIES ENCLOSE WITH PHOTOGRAPH



NAME

HISTORIC Los Alamos Scientific Laboratory

AND/OR COMMON

Los Alamos Scientific Laboratory

LOCATION

	CITY, TOWN	VICINITY OF	COUNTY	STATE	
	Los Alamos	State Route 4	Los Alamos	New Mexico	
3	PHOTO REFERENCE				
	PHOTO CREDIT		DATE OF PHOTO		
	National Park Service		July 1974		
	NEGATIVE FILED AT		· ·		
	SWRO: National Register Pr	operty photo file Neg.	No. 15695		
4	IDENTIFICATION				
	DESCRIBE VIEW, DIRECTION, ETC. IF DISTRIC	, GIVE BUILDING NAME & STREET		PHOTO NO.	
	2133 Central Avenue. Full	er Lodge from the SW s	howing additions to	the	
		- 4			

original vertical log structure.



> UNITED STATES DEPARTMENT OF THE INTERIOR NATIONAL PARK SERVICE

NATIONAL REGISTER OF HISTORIC PLACES PROPERTY PHOTOGRAPH FORM

FOR NPS	USE C	NLY		
RECEIVE	D			
DATE EN	TEPEN			

SEE INSTRUCTIONS IN HOW TO COMPLETE NATIONAL REGISTER FORMS TYPE ALL ENTRIES ENCLOSE WITH PHOTOGRAPH

HISTORIC

Los Alamos Scientific Laboratory

AND/OR COMMON

Los Alamos Scientific Laboratory

LOCATION

	city, town Los Alamos	State	VICINITY OF Route 4		COUNTY Los Alamos	New	state Mexico	
3	PHOTO REFERENCE							
	PHOTO CREDIT National Park Service NEGATIVE FILED AT	9			DATE OF PHOTO July 1974			
	SWRO: National Regis	ster Pr	operty photo	file Neg.	No. 15694			

IDENTIFICATION

DESCRIBE VIEW, DIRECTION, ETC. IF DISTRICT, GIVE BUILDING NAME & STREET PHOTO NO. 2133 Central Avenue. Fuller Lodge from the east. Shows additions on north and south end of original log structure.