1197

CLASSIFIED STRUCTURE FIELD INVENTORY REPORT (Attach 4" x 5" Black and White Photograph)

REGION RMRO PARK/AREA NAME Canyonlands Natl. Park PARK NUMBER	1340
STRUCTURE NAME "Cowboy Cave" STRUCTURE NUMBER	NEED - 2
LOCATION OF STRUCTURE Vicinity of Cave Springs PARK LOCATION CODE	PG
NATIONAL REGISTER DATE:/MANAGEMENT CATEGORY:	(A) (B) (C) (D)
NPS LEGAL INTEREST Fee MANAGEMENT AGREEMENT	r:NO
Check all of the following categories for which NPS has treatment resp	oonsibility:
Stabilization()X Cyclic Maintenance() Routine Maintenance() Approved Ul	timate Treatment{\hat{\chi}}
(ROCKY MOUNTAIN REGION USE ONLY)	
APPROVED ULTIMATE TREATMENT OR RESOURCE MANAGEMENT PLAN, CULTURAL COME	PONENT DESIGNATION:
Preservation (PP) Restoration (RR) Reconstruction Adaptive Preservation (AP) Adaptive Restoration (AR) Adaptive Reconstruction (NG) Remove (RM) No Approved Trees	
Approval Document()Document Date:	/_/_
Stabilization: \$ Date: // Estimate: (A) (B) Approved Treatment: \$ Date: // Estimator: (Region	
STATEMENT OF SÍGNIFICANCE:	
Date of Construction: ca//1890 Date of Alterations: <a al="" canyons,"="" cattleman="" href="mailto://www.data-data-data-data-data-data-data-data</td><td>arly & Late (VI G2cs. Cattle (VII A4) Le Co</td></tr><tr><td>Bibliography: Neal Lambert, " of="" scorup,="" the="" uta<br="">Quarterly 32 (Summer 1964): 301-320.	ah Historical
Representation in Other Surveys: 1975 LCS	
If structure has been removed, how? N/A Date:	
Report prepared by: S. Mehls Date:	4 /23/ 86
Condition: G Documentation:G	

Condition: G
Documentation:G
Significance: L
Internal Imp: L/POP
External Imp: L/POP

CONTINUATIO	ON FROM PRONT SHEE	T - STRUCTURE NAME "Cowboy Cav	e"
LOCATION:	Section20	State <u>Utah</u>	USE: CURRENT INTERIOR USE (NPS 28 CODE) VC
	Township30S	County San Juan	Original Use Stock Tending
	Range 20E		Intermediate Uses
			PERIOD OF CONSTRUCTION (NPS 28 CODE) HI
OWNERSHIP:	Present Owner:	NPS	DRAWING NO.
	Original Owner:	Scorup Bros. Cattle Co.	NEGATIVE NO. CAB 6, # 5, 6, 7
	Intermediate Own	er(s): Scorup-Sommerville Cattle	

PHYSICAL DESCRIPTION

(DESCRIPTION AND BACKGROUND HISTORY INCLUDING CONSTRUCTION DATE(S), PHYSICAL DIMENSIONS, MATERIALS, MAJOR ALTERATIONS, EXTANT EQUIPMENT, AND IMPORTANT BUILDERS, ARCHITECTS, ENGINEERS, ETC.)

Type:

OT (Cave) and FE

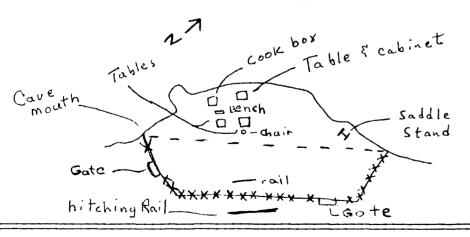
Material:

ST/WD

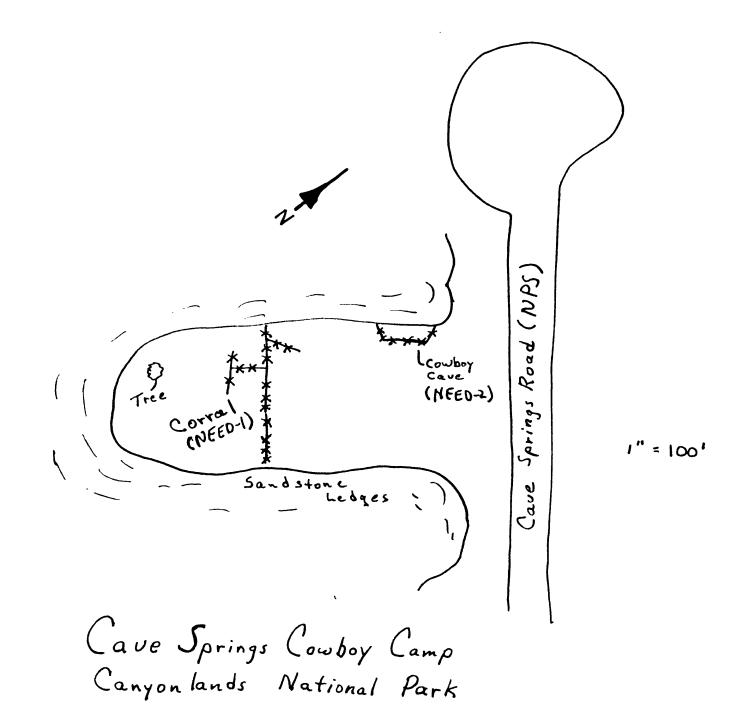
Dimensions:

75'+ (widest) x 38'+ (deepest)

The site is a natural rock shelter that had been occupied by cowboys as a line camp in the area. Fence is mostly of juniper poles, some wire.



-XX - Fence



•

NPS Form 10-900-a (8-86) CMB Approvel No. 1024-0018

United States Department of the Interior National Park Service

National Register of Historic Places Continuation Sheet

Section nun	nber	Page	3 3
-------------	------	------	------------

Cave Springs Cowboy Camp Complex(ranching theme):

Cave Springs Cowboy Camp Cave Springs Cowboy Camp Corrals

These two resources take advantage of natural rock formations as the basis for their presence. The Cowboy Camp is a formed by a rock overhang and evidences the work of man in the material culture items present including tables, chairs, cots, a cookbox and stove/fire area, rather than through built features. The corrals, associated with the camp, are vernacular in style, made of wood and metal wire. The camp was abandoned, with the cultural materials left in situ, when the National Park Service ended grazing in the immediate area. Since then the National Park Service has maintained the camp as part of a self-guided hiking tour and not bothered or moved the materials left when cowboys last used the camp. The resources have a high degree of physical integrity and are in their original location. Because of the material culture in the Cowboy Camp its interior is considered significant.

CLASSIFIED STRUCTURE FIELD INVENTORY REPORT (Attach 4" x 5" Black and White Photograph)

REGION RMRO PARK/AREA NAME Canyonlands	Natl. Park PARK NUMBER 1340
STRUCTURE NAME Cave Springs Corral	STRUCTURE NUMBER NEED - 1
LOCATION OF STRUCTURE Cave Springs	PARK LOCATION CODE PG
NATIONAL REGISTERDATE:/_/	MANAGEMENT CATEGORY: (A) (B) (C) (D)
NPS LEGAL INTERESTFee	MANAGEMENT AGREEMENT: NO
Check all of the following categories for which	NPS has treatment responsibility:
Stabilization(XXCyclic Maintenance(X) Routine Ma	intenance (* Approved Ultimate Treatment (*)
(ROCKY MOUNTAIN REGION USE ONLY)	
APPROVED ULTIMATE TREATMENT OR RESOURCE MANAGEM	ENT PLAN, CULTURAL COMPONENT DESIGNATION:
Preservation (PP) Restoration Adaptive Preservation (AP) Adaptive Restoration Neglect (NG) Remove	(RR) Reconstruction (CC) n (AR) Adaptive Reconstruction (AC) (RM) No Approved Treatment (NO)
Approval Document - Estimated Treatment Costs	()Document Date:/_/
Stabilization: \$ Date: // Approved Treatment: \$ Date: //	Level of Estimate: (A) (B) (C) Estimator: (Region) (DSC) (A&E)
Date of Construction: ca / /1890 Date of A Architect/Designer: Unknown Historica History of Structure: This corral, closely ass line camp in a cave (NEED-2), was used by the Scor Scorup-Sommerville Cattle Companies as a line camp of Canyonlands National Park in 1964. Scorup and cattle operations were at their times among the la Evaluation of Structure: Historic Theme Contril National Register Criteria: A XXB XXC D (Inclue The site retains integrity of location and due to rangers office, its integrity (physical) as well. material culture items left when it was abandoned. Bibliography: Neal Lambert, "Al Scorup, Cattlemas Quarterly 32 (Summer 1964): 301-320. Representation in Other Surveys: 1975 LCS	1 Theme(s): Ranching/Early & Late (VI G2 ociated with a cowboy (VII A4 up Bros., and later . It was abandoned after creation the later Scorup-Sommerville rgest in southeastern Utah. buting XX Non-Contributing de integrity statement) its proximity to the district At the site there are two (2) n of the Canyons," Utah Historical
If structure has been removed, how? N/A	Date: / /
Report prepared by: <u>S. Mehls</u>	Date: <u>4 /23 / 86</u>
Condition: G Documentation: G Significance: L Internal Impacts: L/POP External Impacts: L/POP	

LOCATION:	Section 20	- STRUCTURE NAMECove Sprin	USE: CURRENT INTERIOR USE (NPS 28 CODE) VC	,
20011110111	Township 30S	County San Juan	Original Use Stock Tending	
	Range 20E		Intermediate Uses	
			PERIOD OF CONSTRUCTION (NPS 28 CODE)HI	,
OWNERSHIP:	Present Owner:	NPS	DRAWING NO.	
	Original Owner:	Scorup Bros. Cattle Co.	NEGATIVE NO. CAB 5, # 24, CAB 6, # 2, 3, 4	
	Intermediate Owne	r(s): Scorup-Sommerville Catt	le Co.	
		•		

PHYSICAL DESCRIPTION

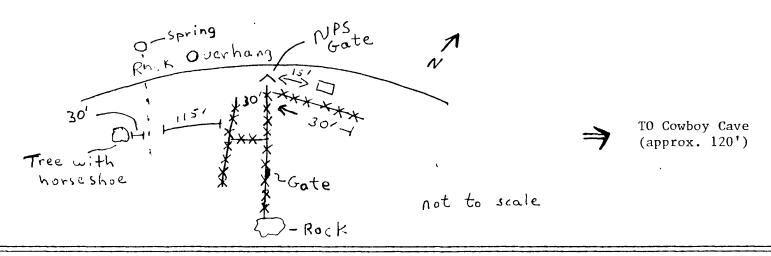
(DESCRIPTION AND BACKGROUND HISTORY INCLUDING CONSTRUCTION DATE(S), PHYSICAL DIMENSIONS, MATERIALS, MAJOR ALTERATIONS, EXTANT EQUIPMENT, AND IMPORTANT BUILDERS, ARCHITECTS, ENGINEERS, ETC.)

Type: FE

Materials:

WD, MT

Major Feature: feed box (wood with metal hinges and metal cansom seams/ wire/nails & horse-shoe nails) box is $7'x3'9'' \times 5'4''$ max. height with salt-box type lid.



SIGNIFICANT ARCHITECTURAL FEATURES (INCLUDING INTERIOR AND SETTING) FOR PARK PLANNING PURPOSES: