

Flagstaff OCMU - Ocmulgee National Monument Bibb Co., GA View from S IDLCS 91398 may 1995



Palisade Trenches (Lamar)

OCMU - Ocmulgee National Monument Bibb Co., GA IDLC5 91394

10LCS 9130 May 1995



Mound X OCMU - Ocmulgee National Monument Bibb Co. GA View from N IDLCS 91395 May 1995



Corn Storage Pits OCMU - OCMUJER National Monument Bibb Co., GA View from N IDLCS 91397 may 1995



Prehistoric Trenches

- OCMU- ocnulgee National Monument
- Bibb Co., GA View From W
 - 10LCS 91396 May 1995



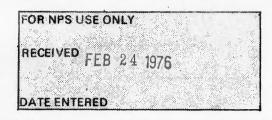
OCMULGEE NATIONAL MONUMENT VISITOR MAY 2 1 1979 Center Macon, Georgia Staff, Ocmulgee National Monument 1975 Filed Ocmulgee Nat. Mon View lobking north at frontx of VC



Form No. 10-301a (Pev. 10-7'+)

> UNITED STATES DEPARTMENT OF THE INTERIOR NATIONAL PARK SERVICE

NATIONAL REGISTER OF HISTORIC PLACES PROPERTY PHOTOGRAPH FORM



SEE INSTRUCTIONS IN HOW TO COMPLETE NATIONAL REGISTER FORMS TYPE ALL ENTRIES ENCLOSE WITH PHOTOGRAPH

1	NAME							
	HISTORIC	Lamar Mounds'						
	AND/OR COMMON							
2	LOCATIO	N						
	CITY, TOWN	Macon	VICINITY OF	Bibb	COUNTY	Georgia	STATE	
3	PHOTO R	EFERENCE						-
100.00	PHOTO CREDIT	B.Berg			DATE OF F	рното 1965		
			•					

NEGATIVE FILED AT Ocmulgee National Monument

IDENTIFICATION

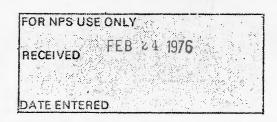
DESCRIBE VIEW, DIRECTION, ETC. IF DISTRICT. GIVE BUILDING NAME & STREET PHOTO NO. Aerial view of Lamar Mounds tract facing Northwest. Partial boundary is eliminated by dirt roads, Ocmulgee River is located 800' to the West of Lamar Mounds.




Form No. 10-301a (Pev. 10-7'+)

> UNITED STATES DEPARTMENT OF THE INTERIOR NATIONAL PARK SERVICE

NATIONAL REGISTER OF HISTORIC PLACES PROPERTY PHOTOGRAPH FORM



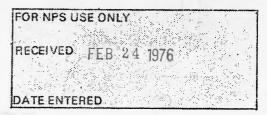
			NS IN <i>HOW TO COM</i> PE ALL ENTRIES				IS
1	NAME		- Ocmulgee Nati				
<u></u>	AND/OR COMM	10N	•				
2	LOCAT	ION					
	CITY, TOWN	Macon	VICINITY OF	Bibb	COUNTY	Georgia	STATE
5.	РНОТО	REFERENCE					
	PHOTO CREDIT	B.Berg			DATE OF PHC	January	y, 1974
	NEGATIVE FILE	DAT Ocmulgee Natio	onal Monument				,
0	IDENTI	FICATION					
	DESCRIBE VIEW	, DIRECTION, ETC. IF DISTRI	CT, GIVE BUILDING NAME &	STREET		РНО	DTO NO.
		Camera facing	North. Aerial ph	otograp	h		



Form No. 10-301a (Pev. 10-7')

UNITED STATES DEPARTMENT OF THE INTERIOR NATIONAL PARK SERVICE

NATIONAL REGISTER OF HISTORIC PLACES PROPERTY PHOTOGRAPH FORM



	S	EE INSTRUCTIONS IN				
1	NAME		LE ENTITIES	ENCLOSE	WITH PHOTO	JGRAPH
	HISTORIC	Great Temple Moun	d –			
	AND/OR COMMON	Mound A				
	LOCATIO	N				
	CITY, TOWN	Macon	VICINITY OF	Bibb	COUNTY	STATE Georgia
	PHOTO R	EFERENCE				
1	PHOTO CREDIT	D.Hannah, NPS			. DATE OF PHO	00 October, 1970
1	NEGATIVE FILED AT	Ocmulgee National	Monument			,
	IDENTIFI	CATION				
ſ	View form 1 Mound (Lef	OWLANDS ETC. IF DISTRICT. GIV OWLANDS looking to t) and their poss- ant flat tops chara	o West at Gre ible common s	eat Temple sub mound	base.	PHOTO NO. ght) and Lesser Temple

Steps to top of Great Temple Mound are also visible in this picture.



Form No. 10-301a (Pev. 10-7'+)

UNITED STATES DEPARTMENT OF THE INTERIOR NATIONAL PARK SERVICE

NATIONAL REGISTER OF HISTORIC PLACES PROPERTY PHOTOGRAPH FORM

FOR NP	SUSE	ONLY	2		
RECEIV		EB 2	4 1971	6	

			TIONS IN HOW TO C TYPE ALL ENTRIES				RMS
1	NAME						
	HISTORIC	Lesser Temple	Mound				
	AND/OR COM	MON Mound B, 1	Bi 2				
2	LOCAT	ION					
E-	CITY, TOWN	Macon		^{DF} Bibb	COUNTY	Georgia	STATE
3	РНОТС	REFERENC	E				
			•				

NEGATIVE FILED AT OCTUIGE National Monument

IDENTIFICATION

DESCRIBE VIEW, DIRECTION, ETC. IF DISTRICT, GIVE BUILDING NAME & STREET

PHOTO NO.

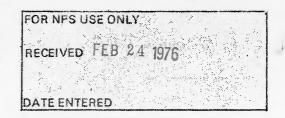
View from top of Great Mound, showing its association with nearby Lesser Temple Mound- both mounds being possibly part of one larger base mound. Steps show angle and height or remnant of this mound. Camera is facing North and field area of park and outside monument housing and Ft. Hawkins blockhouse show in background.



Form No. 10-301a (Pev. 10-7')

UNITED STATES DEPARTMENT OF THE INTERIOR NATIONAL PARK SERVICE

NATIONAL REGISTER OF HISTORIC PLACES PROPERTY PHOTOGRAPH FORM



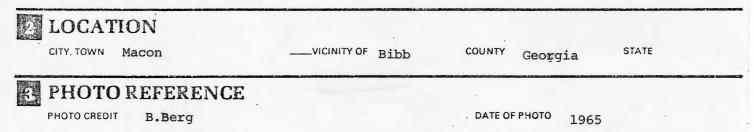
SEE INSTRUCTIONS IN HOW TO COMPLETE NATIONAL REGISTER FORMS TYPE ALL ENTRIES ENCLOSE WITH PHOTOGRAPH

HISTORIC

NAME

Funeral Mound

AND/OR COMMON Mound C, 1 Bi 1



NEGATIVE FILED AT Ocmulgee National Monument




IDENTIFICATION

DESCRIBE VIEW, DIRECTION, ETC. IF DISTRICT, GIVE BUILDING NAME & STREET

PHOTO NO.

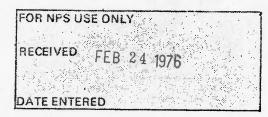
View of Funeral Mound with camera facing Northwest from top of Great Temple Mound. This shot shows outline of remnant of this once huge mound, and its association with the village field and wooded area outside the monument. Railroad right of way shows behind mound as level line in middle distance.



Form No. 10-301a (Pev. 10-7 +)

> UNITED STATES DEPARTMENT OF THE INTERIOR NATIONAL PARK SERVICE

NATIONAL REGISTER OF HISTORIC PLACES PROPERTY PHOTOGRAPH FORM



	, S	EE INSTRUCTIONS I	N HOW TO CO	MPLETE N	ATIONAL	REGISTER FO	RMS	
-	/	ТҮРЕ А	ALL ENTRIES	ENCLOS	E WITH PH	OTOGRAPH		
1	NAME							
	HISTORIC	Cornfield Mound						
	AND/OR COMMON	Mound D, 1 Bi3						
2	LOCATIC	N						
	CITY, TOWN	Macon	VICINITY OF	Bibb	COUNTY	Georgia	STATE	
R.	PHOTO R	EFERENCE						
	PHOTO CREDIT	B.Berg			. DATE OF	рното 1965	0.1915	
	NEGATIVE FILED AT	Ocmulgee National	l Monument					
L'	IDENTIFI	CATION						
	View facing	RECTION ETC IF DISTRICT GI g Northwest from E ing sections and t	arthlodge fi	eld showi	ing remnan	t of Cornfi	PHOTO NO. eld Mound show	ing
	in 1930's.	Tree line on righ	it is locatio	n of Pre-	-Historic	ditches of	undetermined u	s.se.

Portion of West Boundary of monument shows, with Ft. Hawkins School on horizon.



Form No. 10-301a (Pev. 10-7'+)

> UNITED STATES DEPARTMENT OF THE INTERIOR NATIONAL PARK SERVICE

NATIONAL REGISTER OF HISTORIC PLACES PROPERTY PHOTOGRAPH FORM

FOR N	PS US	E ON	LY	1. 48 3	<u> </u>	
		224 64		Section -		1. 64
1.4.9	8.497	E D	0 1 4	200		e - 22
RECE	VED	LD	64	9/0	et a	S
	6. MM			9	1994	
1840		48 S.M				
	ENTER	2200		Control 1	89. S () (

SEE INSTRUCTIONS IN HOW TO COMPLETE NATIONAL REGISTER FORMS TYPE ALL ENTRIES ENCLOSE WITH PHOTOGRAPH

NAME						
HISTORIC	Trading Post Sit	e				
AND/OR COMMC)N					
LOCATI	ON					
CITY, TOWN	Macon	VICINITY OF	Bibb	COUNTY	Georgia	STATE
PHOTO	REFERENCE					
PHOTO CREDIT	B.Berg			DATE OF P	ното	1965
NEGATIVE FILED	AT Ocmulgee National	l Monument				,

IDENTIFICATION

DESCRIBE VIEW, DIRECTION, ETC. IF DISTRICT, GIVE BUILDING NAME & STREET

PHOTO NO.

Aerial view looking South showing location of Trading Post Site-marked by logs, on the Middle Plateau, and its relationship to the Greater and Lesser Temple Mounds, and the Ocmulgee River on the far horizon



Form No. 10-301a (Pev. 10-7+)

> UNITED STATES DEPARTMENT OF THE INTERIOR NATIONAL PARK SERVICE

NATIONAL REGISTER OF HISTORIC PLACES PROPERTY PHOTOGRAPH FORM

FOR	NPS USE ONLY	
	FEB 24 1	070
RECE	EIVED FEB 24 1	9/0
DATE	ENTERED	알 수 철말하는

SEE INSTRUCTIONS IN HOW TO COMPLETE NATIONAL REGISTER FORMS TYPE ALL ENTRIES ENCLOSE WITH PHOTOGRAPH

1	NAME		
	HISTORIC	McDougal Mound	
	AND/OR COMMON	1 Bi 5	•
2	LOCATIO	N MaconVICINITY OF	COUNTY Georgia STATE
3	PHOTO R	EFERENCE	
	PHOTO CREDIT	B.Berg	DATE OF PHOTO 1973
	NEGATIVE FILED AT	Ocmulgee National Monument	
27	IDENTIFI	CATION	

DESCRIBE VIEW, DIRECTION, ETC. IF DISTRICT, GIVE BUILDING NAME & STREET

PHOTO NO.

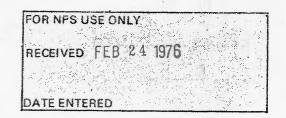
View from park with camera facing North, along West boundary line of monument marked by the fence line. Area outside, left of fence line, was excavated in 1930's, but mound destruction had taken place prior to that due to road fill excavations in the 1920's. Mound is steep and area beyond mound is a sharp drop to a dead end housing



Form No. 10-301a (Pev. 10-7 +)

UNITED STATES DEPARTMENT OF THE INTERIOR NATIONAL PARK SERVICE

NATIONAL REGISTER OF HISTORIC PLACES PROPERTY PHOTOGRAPH FORM



SEE INSTRUCTIONS IN HOW TO COMPLETE NATIONAL REGISTER FORMS TYPE ALL ENTRIES ENCLOSE WITH PHOTOGRAPH

						Uludharn		
1	NAME							
	HISTORIC	Southeast Mound						
	AND/OR COMMON	· · · · · · · · · · · · · · · · · · ·						
		lBi 4						
2	LOCATIC	N			References and an and a constant			
	CITY, TOWN	Macon	VICINITY OF	Bibb	COUNTY	Georgia	STATE	
3	PHOTO R	EFERENCE						
	PHOTO CREDIT	3, Berg			DATE OF	рното 1965		
	NEGATIVE FILED AT	Ocmulgee National	Monument					
	IDENTIFI	CATION						
	View with Plateau se finate mou	RECTION.ETC. IF DISTRICT.GIV camera facing West ction of the monum nd. Site is in an ne forest area.	to unexcava ent. Figure	ated port standing	at crest	und located gives scale	e of small but	de-



Form No. 10-301a (Pev. 10-7 +)

> UNITED STATES DEPARTMENT OF THE INTERIOR NATIONAL PARK SERVICE

NATIONAL REGISTER OF HISTORIC PLACES PROPERTY PHOTOGRAPH FORM

FOR NE	SUSE O	NLY			
		FEB 2	4 1971	53. A	4
RECEIV	ED				•
					ş.
		te de la seconda d seconda de la seconda de			

SEE INSTRUCTIONS IN HOW TO COMPLETE NATIONAL REGISTER FORMS TYPE ALL ENTRIES ENCLOSE WITH PHOTOGRAPH NAME HISTORIC Dunlap Mound

VICINITY OF

Bibb

AND/OR COMMON

LOCATION

1 Bi 6

Macon



CITY, TOWN

3	рното	REFER	ENCE
---	-------	-------	------

PHOTO CREDIT B.Berg DATE OF PHOTO January, 1974

Georgia

COUNTY

NEGATIVE FILED AT

Ocmulgee National Monument

IDENTIFICATION


DESCRIBE VIEW, DIRECTION, ETC. IF DISTRICT, GIVE BUILDING NAME & STREET

PHOTO NO.

STATE

Camera facing West from Dunlap House yard to adjacent Dunlap Mound, between house and park entrance road.

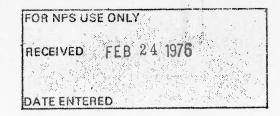
Figure on mound gives scale for this obvious but small mound, located on the highest natural elevation in the monument.



Form No. 10-201a (Pev. 10-7'+)

UNITED STATES DEPARTMENT OF THE INTERIOR NATIONAL PARK SERVICE

NATIONAL REGISTER OF HISTORIC PLACES PROPERTY PHOTOGRAPH FORM



SEE INSTRUCTIONS IN HOW TO COMPLETE NATIONAL REGISTER FORMS TYPE ALL ENTRIES ENCLOSE WITH PHOTOGRAPH

	NAME						
	HISTORIC	Dunlap House					
	AND/OR COMMON	Residence #1	-				
2	LOCATIO	N					
	CITY, TOWN	Macon	VICINITY OF	Bibb	COUNTY	Georgia	· STATE
3	PHOTO R	EFERENCE					
	PHOTO CREDIT	D. Hannah			. DATE OF P	ното 197	0
	NEGATIVE FILED AT	Ocmulgee National	Monument				,

IDENTIFICATION

DESCRIBE VIEW, DIRECTION, ETC. IF DISTRICT, GIVE BUILDING NAME & STREET

PHOTO NO.

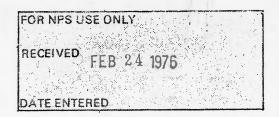
Camera facing East showing the front and side of structure. Built in 1856, this is the only remaining structure of the plantation farm that was the historic use of what became of the monument. It has been refurbished twice and is the present residence of the monument Superintendent.



rm No. 10-301a (Pev. 10-7'+)

> UNITED STATES DEPARTMENT OF THE INTERIOR NATIONAL PARK SERVICE

NATIONAL REGISTER OF HISTORIC PLACES PROPERTY PHOTOGRAPH FORM



SEE INSTRUCTIONS IN HOW TO COMPLETE NATIONAL REGISTER FORMS TYPE ALL ENTRIES ENCLOSE WITH PHOTOGRAPH

1	N	A	N	1	and and

HISTORIC

Fortification- Civil War

AND/OR COMMON

2	LOCATIO	Ň						
	CITY, TOWN	Macon	VICINITY OF	Bibb	COUNTY	Georgia	STATE	
100	PHOTO R	EFERENCE						
F.C	PHOTO CREDIT	B.Berg			DATE OF I	рното Jan	uary, 1974	

NEGATIVE FILED AT Ocmulgee National Monument

IDENTIFICATION

DESCRIBE VIEW, DIRECTION, ETC. IF DISTRICT, GIVE BUILDING NAME & STREET

PHOTO NO.

Camera facing East from top of earthen embankment across enclosed area to embankment on opposite side. Figure is standing at edge of embankment. Foot placement shows the angle of incline of the embankment.



Form No. 10-301a (Pev. 10-7+)

> UNITED STATES DEPARTMENT OF THE INTERIOR NATIONAL PARK SERVICE

NATIONAL REGISTER OF HISTORIC PLACES PROPERTY PHOTOGRAPH FORM

FOR	NPS U	SE ONL	Y		
	$_{\rm c}$				127
RECE	IVED	FFB	24	1976	
DATE	ENTER	COR			See.

SEE INSTRUCTIONS IN HOW TO COM	PLETE NATIONAL REGISTER FORMS	
TYPE ALL ENTRIES	ENCLOSE WITH PHOTOGRAPH	

1	NAME HISTORIC	Earthlodge					· · · ·
	AND/OR COMMON	Council House					
2	LOCATIO	N Macon	VICINITY OF	Bibb	G	eorgia STATE	
3	PHOTO R	EFERENCE		· · · · · · · · · · · · · · · · · · ·			Tribulium Managar
	PHOTO CREDIT	B.Berg			DATE OF PHOTO	1968	
	NEGATIVE FILED AT	Ocmulgee National	Monument			,	
	TTATA TRITTA						

157.44
61.3 25
1. 23
100

IDENTIFICATION

DESCRIBE VIEW DIRECTION.ETC. IF DISTRICT. GIVE BUILDING NAME & STREET PHOTO NO. View looking to North showing restored outside of ceremonial earthlodge. Predominant are the long low entry way shown by the large log frame, the sloping sides, and the sharply peaked roof that is so characteristic of this type of structure , and so distinct from solid temple mounds. Covering the lodge is grass.