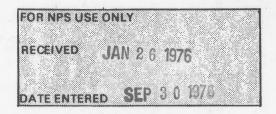


Form No. 10-301a (Rev. 10-74)

> UNITED STATES DEPARTMENT OF THE INTERIOR NATIONAL PARK SERVICE

# NATIONAL REGISTER OF HISTORIC PLACES PROPERTY PHOTOGRAPH FORM



#### SEE INSTRUCTIONS IN HOW TO COMPLETE NATIONAL REGISTER FORMS TYPE ALL ENTRIES -- ENCLOSE WITH PHOTOGRAPH

## NAME

HISTORIC	The Diamond of t	he Plain		
AND/OR CO	оммом Diamond Spring	1-10-71		
2 LOCA	TION	he was the stand	· ·	
CITY, TOWI	Wilsey	X_VICINITY OF	COUNTY Morris	STATE Kansas
PHOT	<b>FO REFERENCE</b>	firm Nill In		
PHOTO CRI	EDIT Larry Jochims Historic Sites	Survey	ДАТЕ ОГ РНОТО Au	g. 23, 1975
NEGATIVE	FILED AT			
	Kanege State Hi	storical Society		

# IDENTIFICATION

DESCRIBE VIEW, DIRECTION, ETC. IF DISTRICT, GIVE BUILDING NAME & STREET

PHOTO NO. 3


View from the west showing the setting of Diamond Spring. On the left is an interior farm lane. The spring is hidden from view but is located at the lower center of the photograph.



Form No. 10-301a (Rev. 10-74)

UNITED STATES DEPARTMENT OF THE INTERIOR NATIONAL PARK SERVICE

# NATIONAL REGISTER OF HISTORIC PLACES PROPERTY PHOTOGRAPH FORM



#### SEE INSTRUCTIONS IN HOW TO COMPLETE NATIONAL REGISTER FORMS TYPE ALL ENTRIES -- ENCLOSE WITH PHOTOGRAPH

1	NAME
---	------

HISTORIC

The Diamond of the Plains

AND/OR COMMON

Diamond Spring



### LOCATION

CITY. TOWN Wilsey

\_X\_VICINITY OF

COL

COUNTY Morris S

STATE Kansas

PHOTO NO 2

# **PHOTO REFERENCE**

PHOTO CREDIT Richard Pankratz Historic Sites Survey DATE OF PHOTO Nov. 7, 1975

NEGATIVE FILED AT

Kansas State Historical Society

# **4 IDENTIFICATION**

DESCRIBE VIEW, DIRECTION, ETC. IF DISTRICT, GIVE BUILDING NAME & STREET

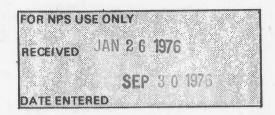
Close-up view from the northwest showing the concrete coping which encloses the spring. Leaves and other debris cover the water to the right.



Form No. 10-301a (Rev. 10-74)

UNITED STATES DEPARTMENT OF THE INTERIOR NATIONAL PARK SERVICE

# NATIONAL REGISTER OF HISTORIC PLACES PROPERTY PHOTOGRAPH FORM



### SEE INSTRUCTIONS IN HOW TO COMPLETE NATIONAL REGISTER FORMS TYPE ALL ENTRIES -- ENCLOSE WITH PHOTOGRAPH

## NAME

HISTORIC

The Diamond of the Plain

AND/OR COMMON

Diamond Spring

# 2 LOCATION

CITY. TOWN Wilsey

X VICINITY OF

COUNTY

STATE Kansas

### PHOTO REFERENCE

PHOTO CREDIT Richard Pankratz Historic Sites Survey DATE OF PHOTO Nov. 7, 1975

Morris

NEGATIVE FILED AT

Kansas State Historical Society

## **IDENTIFICATION**

DESCRIBE VIEW, DIRECTION, ETC. IF DISTRICT, GIVE BUILDING NAME & STREET PHOTO NO. View of Diamond Spring from the northwest. In the center is the concrete coping which now encloses the spring. The spring water runs off to the right.