
### UNITED STATES DEPARTMENT OF THE INTERIOR NATIONAL PARK SERVICE

#### NATIONAL REGISTER OF HISTORIC PLACES INVENTORY -- NOMINATION FORM



#### CONTINUATION SHEET

ITEM NUMBER

PAGE 2

4

- 1. Parke County Commissioners (County owned); Courthouse; Rockville, Ind., 47872

  The following covered bridges, as identified by number, are the property of Parke County and under the jurisdiction of the Parke County Commissioners

  Numbers 2, 4, 5, 6, 7, 9, 10, 11, 12, 14, 18, 19, 20, 22, 23, 24, 25, 28, 29, 30, 31, 32, 33, 35, 36, 38, and 39.
- Parke County Park Board (County owned); Courthouse; Rockville, Ind. 47872

  The following covered bridges are county owned property under the jurisdiction of the Parke County Park Board:


  Numbers 8, 16, 21, and 26.
- Y 3. Indiana Department of Natural Resources; Turkey Run State Park; Marshall, Indiana 47859.
  - Bridge No. 37 is cared for by Turkey Run State Park
- Parke County Golf Course, Inc.; U.S. 41 North; Rockville, Ind. 47872

  Bridge No 13, located on the golf course, is county owned and under the jurisdiction of the Parke County Golf Course, Inc.
- 5. Joe Woody (privately owned); Tangier Road; Bloomingdale, Ind. 47832 Bridge No. 27 is located on land owned by the Joe Woody family.
  - 6. Lee Alan Bryant Health Care Facility, Inc., R.R. 1; Rockville, Ind. 37872

    Bridge No. 1 is located on land owned by the Lee Alan Bryant Health
    Care Facility, Inc., and is under their care.

### UNITED STATES DEPARTMENT OF THE INTERIOR NATIONAL PARK SERVICE

## NATIONAL REGISTER OF HISTORIC PLACES INVENTORY -- NOMINATION FORM



CONTINUATION SHEET

ITEM NUMBER

PAGE

7

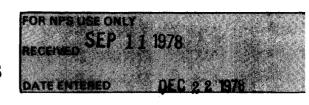
5

- Marrows Bridge 1 span, 121' in length, built in 1882 by J. A. Britton.

  Crosses Sugar Creek at Turkey Run State Park. Burr Arch construction. Retired from service 1957. It is a part of the State Park. A brown asphalt shingle roof has been installed.
- #38 <u>Beeson Bridge</u> 1 span, 55' in length, built in 1906 by Frankfort Construction. Crosses Roaring Creek. In county road system. Burr Arch construction.
- #39 <u>Billie Creek Bridge</u> 1 span, 62' in length, built in 1895 by J. J. Daniels. Crosses Williams Creek. Burr Arch construction. Located within Billie Creek Village. In county road system.

### UNITED STATES DEPARTMENT OF THE INTERIOR NATIONAL PARK SERVICE

# NATIONAL REGISTER OF HISTORIC PLACES INVENTORY -- NOMINATION FORM



4

PAGE

10

ITEM NUMBER

	CONTINUATION SHEET		
/	#26	West Union Bridge Quad Map, Montezuma U.T.M. 16/471280/4411510	
	#27	J. H. Russell Bridge Quad Map, Kingman, Ind. U.T.M. 16/477770/4414520	
V	#28	Jackson Bridge Quad Map, Kingman, Ind. U.T.M. 16/475850/4414280	
V	#29	Marshall Bridge Quad Map, Kingman, Ind. U.T.M. 16/472100/4414660	
کی	/#30	Rush Creek Bridge Quad Map, Kingman, Ind. U.T.M. 16/473100/4416360	
Ĵ	#31	Mill Creek Bridge Quad Map, Kingman, Ind. U.T.M. 16/469170/4417450	
N	#32	Bowsher Ford Bridge Quad Map, Kingman, Ind. U.T.M. 16/469940/4419820	
<b>V</b>	#33	Coal Creek Bridge Quad Map, Newport U.T.M. 16/465510/4421830	
V	#35	Wilkins Mill Bridge Quad Map, Wallace, Ind. U.T.M. 16/480080/4416290	
<b>√</b> /	#36	Cox Ford Bridge Quad Map, Wallace, Ind. U.T.M. 16/480870/4414840	
J	#37	Narrows Bridge Quad Map, Wallace, Ind. U.T.M. 16/484160/4415470	