

Form No. 10-301a (7/72)

UNITED STATES DEPARTMENT OF THE INTERIOR NATIONAL PARK SERVICE


NATIONAL REGISTER OF HISTORIC PLACES

AIIONAL	KLO	IJIEK	0		OKIC	LACL
PROPER	TY	ното	GRA	PH I	FORM	

(Type all entries - attach to or enclose with photograph)

ILY
DATE
+

P86000000000000000000000000000000000000	OCATION STREET AND NUMBER: Route 10		
	CITY OR TOWN: Benn's Church, near Smithf:	ield	
	STATE: Virginia	CODE COUNTY: 51 Isle of Wight	093
	PHOTO REFERENCE PHOTO CREDIT: James Dillon DATE OF PHOTO: 1974 NEGATIVE FILED AT: National History	ric Landmark File, NPS Washington.	20
	DENTIFICATION DESCRIBE VIEW, DIRECTION, ETC.		
	East, traceried wall.		



Form No. 10-301a (7/72)


UNITED STATES DEPARTMENT OF THE INTERIOR NATIONAL PARK SERVICE

NATIONAL	REGISTER	OF	HISTORIC	PLACES
PPOPER	TY PHOTO	GP	PH FORM	

(Type all entries - attach to or enclose with photograph)

STATE	
Virginia	
OUNTY	·····
Isle of Wig	ht
FOR NPS USE OF	NLY
ENTRY NUMBER	DATE

·			
NAME			
соммом: Old Brick, Newport Pa	rish Church; S	aint Luke's Smithfield	
AND/OR HISTORIC: Saint Luke's			
LOCATION			
STREET AND NUMBER:			
Route 10			
CITY OR TOWN:			
Benn's Church, n	ear Smithfield		
STATE:		COUNTY:	CODE
Virginia	51	Isle of Wight	093
. PHOTO REFERENCE	1		
рното сверит: James Dillon			
DATE OF PHOTO: July 1974			_
NEGATIVE FILED AT:			
National His	toric Landmark	File, Washington, D.C.	
4. IDENTIFICATION			
DESCRIBE VIEW, DIRECTION, ETC.			
Tower, west end. Note d	ifference betw	een quoining on earlier	two
storeys, versus pilaster			
and round arch entrance			



Form No. 10-301a (7/72)

S

R

F

vestibule tower.

UNITED STATES DEPARTMENT OF THE INTERIOR NATIONAL PARK SERVICE

PROPERTY PHOTOGRAPH FORM


Virginia
COUNTY

Isle of Wight
FOR NPS USE ONLY
ENTRY NUMBER DATE

(Type all entries - attach to or enclose with photograph)

1. NAME			
common: Old Brick; Newport Paris	h Church;	Saint Luke's Smithfield	
AND/OR HISTORIC: Saint Luke's			
LOCATION			
STREET AND NUMBER:			
Route 10			
Benn's Church, near	Smithfie	ld	
STATE:	CODE	COUNTY:	CODE
Virginia	51	Isle of Wight	093
. PHOTO REFERENCE			
РНОТО CREDIT: James Dillon			
DATE OF PHOTO: July 1974			
NEGATIVE FILED AT: National Historic	Landmarks	File, Washington, D.C.	
4 IDENTIFICATION	<u>Desirones Ro</u>	1220, massizing contract	
DESCRIBE VIEW, DIRECTION, ETC.			
South elevation with west fac	e of towe	r somewhat visible showing	σ

triangular motif and top of round arch entrance portal to this open-



Form No. 10-301a (7/72)

UNITED STATES DEPARTMENT OF THE INTERIOR NATIONAL PARK SERVICE

PROPERTY PHOTOGRAPH FORM

STATE	
Virginia	
COUNTY	
Isle of	Wight
FOR NPS USE	ONLY
ENTRY NUMBER	DATE

(Type all entries - attach to or enclose with photograph)

CON	MON: Old Brick; Newport Parish	Church: Sain	t Luke's Smithfield.	
	or Historic: Saint Luke's			
2. LOC	ATION			
STR	EET AND NUMBER:			
	Route 10			
CIT	Y OR TOWN:			
	Benn's Church, near S	mithfield		
STA			NTY:	COL
	Virginia	51	Isle of Wight	09:
3. PHO	TO REFERENCE	· · ·		
***********	TO CREDIT: James Dillon			
PHO				
-	е ог рното: July 1974			
DAT	The state of the s			
DAT	E OF PHOTO: July 1974 ATIVE FILED AT:	Landmarks Fi	le, Washington, D.C.	

Interior, looking East, showing traceried east wall, timber truss roof, rood screen, and square brick floor tiles.