United States Department of the InteriorNational Park Service

National Register of Historic Places Inventory—Nomination Form

received MAY 1 1 1982
date entered
JUN 1 4 1982

See instructions in *How to Complete National Register Forms*Type all entries—complete applicable sections

- 71	<u> </u>						
1. Nan	ne						
historic Da	rius Sales Mun	ger House					
and/or common	n Same					.	
2. Loc	ation					entransia (n. 17)	
street & numbe	er <u>M</u> useum,	Sim Park	- V *	•	N/A	_ not for pu	blication
city, town W	ichita	N,	/A vicinity of	congreccional	listrist		
state Kans	as	code 20	county	Sedawick		cod	e 173
3. Clas	ssificatio	<u>n</u>					
Category districtX building(s) structure site object	Ownership public privateX_ both Public Acquisit in process being consid	ion Acc	occupied unoccupied work in progress essible yes: restricted yes: unrestricted	Present Use agricultur commerc education entertainr governme industrial military	ial eal ment ent	religio	e residence ous ific oortation
	of Wichita	perty					
street & numbe	r City Hall	Building,	455 N. Main				
city, town	Wichita	N/#	L vicinity of		state	Kansas	672 0 2
5. Loc	ation of L	.egal D	escripti	on			
courthouse, reg	istry of deeds, etc.	Register	of Deeds				
street & numbe	r Sedgwi	ck County (Courthouse				
city, town	Wichit	a			state	Kansas	
6. Rep	resentati	ion in E	xisting	Surveys			
title Ks. Stat	e Historic Site	s Survey	has this pr	operty been determ	ined elig	ible?	yes <u>X</u> no
	1971	, · · · · .		federal _	X state	count	y local
	survey records Kar	ısas State H	distorical So	ciety, Histori	c Prese	ervation [Department
Tocity, town	opeka				state	Kansas 6	66612

7. Description

Condition Check one Check one — excellent — deteriorated — unaltered — original site X good — ruins X altered X moved date — fair — unexposed	X good ru	$\frac{\chi}{}$ altered	Check one original siteX moved date	1874,	1913,	1952
---	-----------	-------------------------	-------------------------------------	-------	-------	------

Describe the present and original (if known) physical appearance

SUMMARY DESCRIPTION

The Darius Sales Munger House, built in 1868, is a one and a half story, three bay log dwelling. A one story, one bay kitchen extends beyond the north end wall of the main part of the house. The house is built of cottonwood logs interlocked at the corners with half dovetailed notches. Since 1952 the building has stood in a reconstructed village known as Old Cowtown Museum which represents the early history of Wichita. The house was moved three times in its history, each time as the result of land acquisition and clearing for newer buildings. Historic Wichita-Sedgwick County, Inc., (Old Cowtown Museum), the organization that maintains the Museum, restored the house to its 1868 appearance. The Munger House had over the years been incorporated into a larger frame dwelling and was "rediscovered" in 1943 when the house was being torn down.

ADDITIONAL DESCRIPTIVE INFORMATION

The Munger House is built of hand hewn logs which are exposed to view. On their exterior surface, the gables are covered with stucco. There is an interior log wall which divides the kitchen from the rest of the house. This wall can be seen from the exterior as a vertical series of ends of logs which are located next to the northern most door of the front elevation. Originally the house faced east, but in its present location, it faces south. In this nomination all references to direction will be historic or those of the original location.

Full size windows at the first story level have six over six pane sash. On the front slope of the roof are two small gable roofed dormers, each with a four light casement window. Centered in each gable is a six over six light sash window, and in the south gable there is an additional four light casement window.

At the front elevation there are two batten doors, one in the south end bay and one in the second bay from the north end. There is a third door near the center of the south end wall. A fourth door which permitted exterior access to the second floor and its accompanying set of stairs was located high in the south gable, but it was converted to a window when the house was moved to Old Cowtown Museum.

The roof is covered with wood shingles and from it extend two small brick chimneys. One is located near the center of the main part of the house and the other is located inside the end wall of the kitchen.

The first story of the house is divided into three rooms each of which has its own entrance from the exterior. The front or southeast room is entered through the south door in the east (front) elevation. The rear room in the main part of the house which probably served as a bedroom and work room for Munger has a door in its south wall. The kitchen is entered through the second door in the front elevation, near its north end.

8. Significance

Period prehistoric 1400–1499 1500–1599 1600–1799 X 1800–1899 1900–	Areas of Significance—C archeology-prehistoric agriculture X architecture art commerce communications	community plannin conservation economics education engineering X exploration/settlem	g landscape architectu law literature military music	science sculpture social/ humanitarian theater
Specific dates	Date 1868	Builder/Architect D	arius Sales Munger	

Statement of Significance (in one paragraph)

SUMMARY STATEMENT OF SIGNIFICANCE MEETS CRITERIAS A,C.

The Darius Sales Munger House is significant as the only remaining example of the settlement period architecture of Wichita. There is substantial documentation that the Munger House was the first house in Wichita. 1 It also served as Wichita's first post office, hotel, hospital, hall of justice and community center. The house retains architectural features which are associated with early construction in the area. First, as a log building, it is one of a very few such structures in the vicinity. All of the log buildings known to exist near Wichita are associated with the period of earliest settlement. Also the use of buffalo hair and willow branches for plaster binding and lath are evidence of early construction. By the 1870's buffalo were scarce near Wichita and milled lumber and lathing were soon to be readily available. Additionally, the Munger House is important for its association with D. S. Munger who was a founder of Wichita, one of its first residents, hotel keeper and postmaster. Although the house was moved several times, each move prevented its demolition. Also, in Wichita, as well as other areas of the mid west, moving of buildings is quite commonplace and it is part of the history of many structures to have been moved once or more. The main philosophy behind the frequency of moving buildings in the midwest was that wood and other building materials were too expensive and scarce to tear down.

ADDITIONAL HISTORICAL INFORMATION

Darius Munger was born in Chautauqua County, New York on August 21, 1812. He spent most of his life pioneering and living in frontier communities. He died in 1879. According to an article in the Wichita Weekly Beacon of December 10, 1879, entitled "One of the Earliest Pioneers Gone," Munger moved to Chicago in 1835, Wisconsin in 1837, Ohio in 1848, Missouri in 1850, Topeka, Kansas in 1860, and Wichita in May, 1868. The article also discusses the house that Munger built; "Mr. Munger built the first house properly so called, the first service of the Episcopal Church held in Wichita, was held in the loft of this house. . . the whole work of preparing the material for building was done by Mr. Munger himself. For lath, he cut young willows and shaped them for his purpose with a pocket knife. His other tools were few and simple. He burnt the first lime used or burnt in Wichita, and made his own mortar, and also a good cement for the chimney."2

The Munger House was first moved by C. W. Woodman who acquired it in 1874. He moved the house one block south of its original location at 901 Waco St. to Eighth and Waco Streets. In 1913 under the ownership of Dr. Dalton H. Fuller, the house was moved a short distance to 820 Back Bay Blvd. In 1942, the house was acquired by Mrs. Robert Foulston from Dr. Fuller. She sold it to the Daughters of the American Revolution in 1944. It was acquired by Historic Wichita, Inc.* in 1952.4

9. Major Bibliographical References

(see continuation sheet)

10. Geographical Data	
Acreage of nominated property Less than .16	
Quadrangle name Wichita East	Quadrangle scale 1:24,000
UMT References	
A 1 4 6 4 4 4 8 0 4 1 7 2 9 3 0 Northing	Zone Easting Northing
c	
E	F
G	H L L L L L L L L L L L L L L L L L L L
Verbal boundary description and justification	
(see continuation sheet)	
List all states and counties for properties overlapp	ping state or county boundaries
	county code
·	code
state N/A code	county code
11. Form Prepared By	
organization Preservation Associates, Inc.	date January 1982
street & number P. 0. Box 202	telephone (301) 432-5466
city or town Sharpsburg	state Maryland 21782
12. State Historic Preser	vation Officer Certification
The evaluated significance of this property within the state	e is:
national stateX	local
As the designated State Historic Preservation Officer for the 665), I hereby nominate this property for inclusion in the Naccording to the criteria and procedures set forth by the Nac	
State Historic Preservation Officer signature	under Stall
little Executive Director & State Historic Pre	eservation Officer date Coul 11.198
For NPS use only	The trace of the second of the
I hereby certify that this property is included in the No	ational Register
William A. Navada	date 6 . 14.82
Attest:	date
Chief of Registration	

m No. 10-300a

UNITED STATES DEPARTMENT OF THE INTERIOR NATIONAL PARK SERVICE

NATIONAL REGISTER OF HISTORIC PLACES INVENTORY -- NOMINATION FORM

FOR NPS	USE	ONLY			
RECEIVED)				
DATE EN					

CONTINUATION SHEET

ITEM NUMBER

7 PAGE

The staircase may be reached only through an opening in the west wall of the kitchen. It rises along the north wall of the main part of the house and is not part of the original construction of the building. The house was heated by stoves which vented through flues in the kitchen and in the rear room designated on the plan as # 3.

On the second floor, the main body of the house is divided into four small rooms. The second floor was reconstructed in 1952 following documentary evidence.

One of the most notable elements of the house is the original plaster remaining on the gable end walls of the second floor interior. The rough coat plaster utilizes buffalo hair as a binder and willow branches used as lath nailed to the original hewn studs.

Although work on the Munger House involved some reconstruction (principally on the second floor), there is excellent documentation for its original appearance in the form of 19th century photographs and contemporary descriptions.

UNITED STATES DEPARTMENT OF THE INTERIOR NATIONAL PARK SERVICE

NATIONAL REGISTER OF HISTORIC PLACES INVENTORY -- NOMINATION FORM

FOR NPS US	SE ONLY			,	
RECEIVED					
DATE ENTE					

CONTINUATION SHEET

ITEM NUMBER 8 PAGE 7

There are future plans to move the Munger House within the Old Cowtown Museum to an orientation and site more like its original setting.

*Former name of Historic Wichita - Sedgwick County, Inc.

^{10.} H. Bentley, <u>History of Wichita and Sedgwick Co.</u>, Kansas, Vol. 1 "Old Munger House, the First House in Wichita." Chicago: C. F. Cooper & Co., 1910, pp. 443-445.

²"One of the Earliest Pioneers Gone," Wichita Weekly Beacon, Dec. 10, 1978, p. 3.

³Rae Woodman, "The New Home" <u>Wichitana</u>, 1877-1879, p. 22.

⁴"Historic Wichita Acquires House," <u>Morning Eagle</u>, October 6, 1951.

rm No. 10-300a av. 10-74)

UNITED STATES DEPARTMENT OF THE INTERIOR NATIONAL PARK SERVICE

NATIONAL REGISTER OF HISTORIC PLACES INVENTORY -- NOMINATION FORM

EDD NOS	USE ONL	<u> </u>		
Ir On Hr 3	OSE OHE			
RECEIVE	n			
,,,,,,,,,,,,,,,,,,,,,,,,,,,,,,,,,,,,,,,				
DATE EN				

CONTINUATION SHEET

ITEM NUMBER 8

PAGE 2

JUSTIFICATION OF MOVES

The Munger House stood on its original lot for only six years of its entire history. Its first move occurred in 1874. It is important to note that all of the moves were within a short distance of one another and the house's present location is not far from its original site. The Munger House has stood in its present location for 30 years and has acquired significance as the first house in the museum and remains one of the key buildings in the Cowtown reconstruction. Research into the early records of Wichita show that many buildings have been moved in the city. The flat terrain and wide streets makes moving of buildings a relatively simple solution to problems of siting. Moving a building continues to be a popular option in Wichita. Regardless of the fact that it was moved, the overriding significance of the Munger House is that it is the only structure left from the settlement period of this important city, the largest in Kansas.

orm No. 10-300a Rev. 10-74)

UNITED STATES DEPARTMENT OF THE INTERIOR NATIONAL PARK SERVICE

FOR NPS USE ONLY	
RECEIVED	
DATE ENTERED	

NATIONAL REGISTER OF HISTORIC PLACES INVENTORY -- NOMINATION FORM

CONTINUATION SHEET

ITEM NUMBER

9 PAGE 1

"Historic Wichita Acquires House", Morning Eagle, Oct. 6, 1951.

Historic Wichita, Inc. Information on file.

- Isely, Bliss, "Wichita's Oldest House; Its Latest Residents," Wichita Weekly Beacon, Sept. 28, 1926.
- O. H. Bentley, <u>History of Wichita and Sedgwick Co., Kansas</u>, Vol. 1, "Old Munger House, The First House in Wichita." Chicago: C. F. Cooper & Co., 1910, pp. 443-445.

"One of Oldest Pioneers Gone," Wichita Weekly Beacon, Vol. 10, Dec. 1879.

Reed, Douglass C., <u>Historic Structure Report for the Darius Sales Munger Log House</u>, Preservation Associates, Inc.: Sharpsburg, Md., 1981.

Woodman, Rae, <u>Wichitana</u>, 1877-1897, 1948.

rm No. 10-300a av. 10-74)

UNITED STATES DEPARTMENT OF THE INTERIOR NATIONAL PARK SERVICE

NATIONAL REGISTER OF HISTORIC PLACES INVENTORY -- NOMINATION FORM

FOR NP	SUSE	ONLY			
RECEIV	FD				
DATE E					

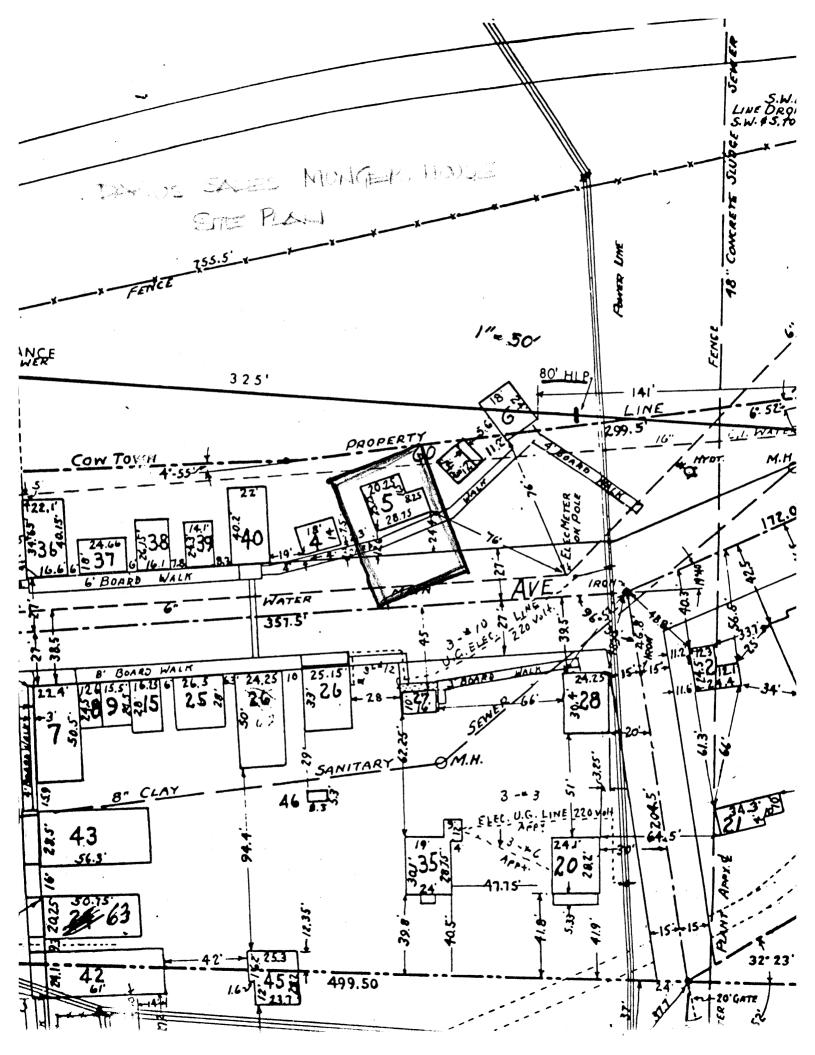
CONTINUATION SHEET

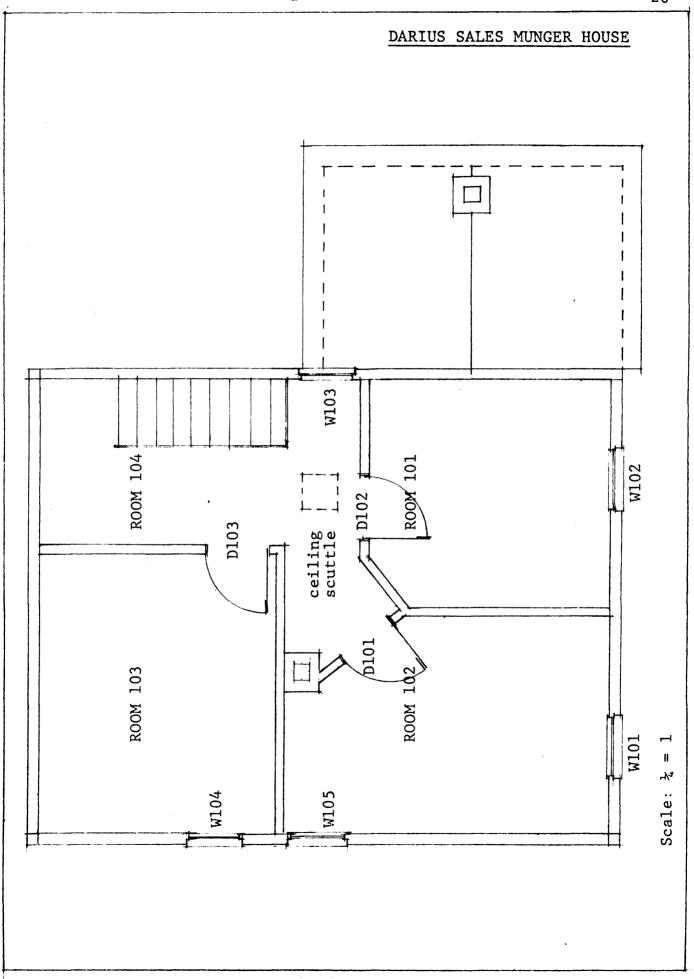
ITEM NUMBER

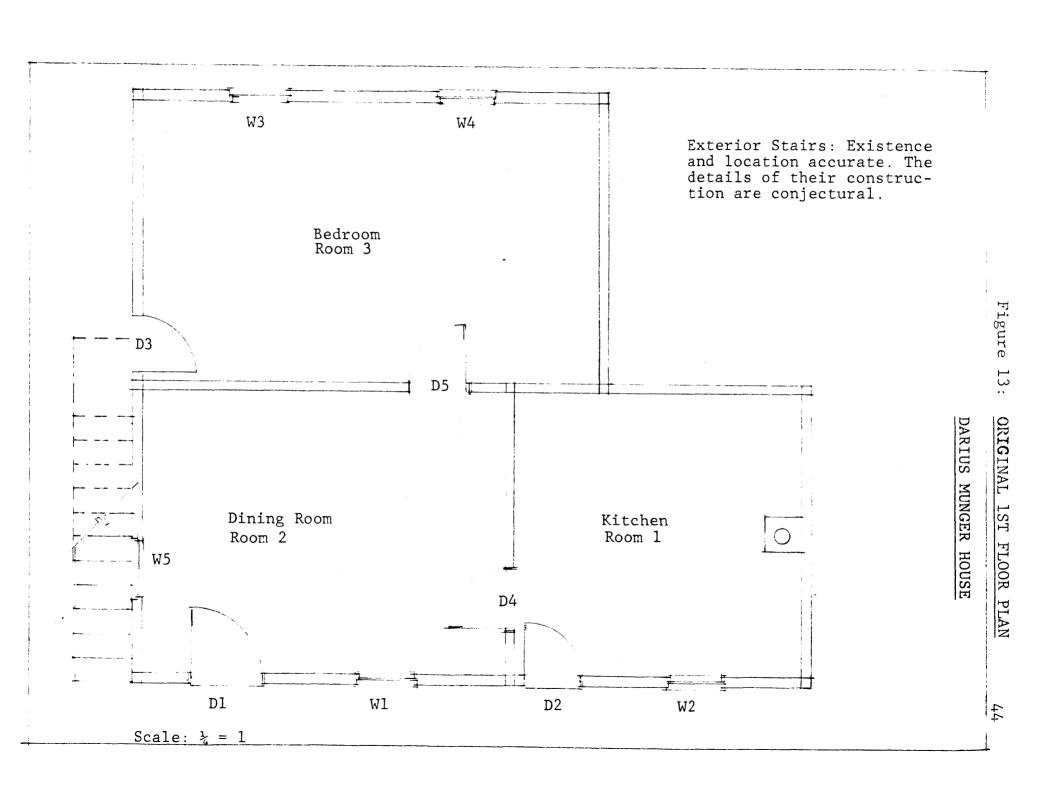
10 PAGE

The Munger House stands among a group of commercial and residential structures established along two streets which represent the early history of Wichita. In nominating the Munger House to the National Register, a plot of land shall be included to duplicate as nearly as possible its original property and boundary. The original lots in Wichita were 25' x 140'. Since the Munger House is more than 28' wide it would have stood on two lots. However, the boundary line of the museum property dictates that half (70 ft.) of the 140' length be used to delineate the nominated property, as follows:

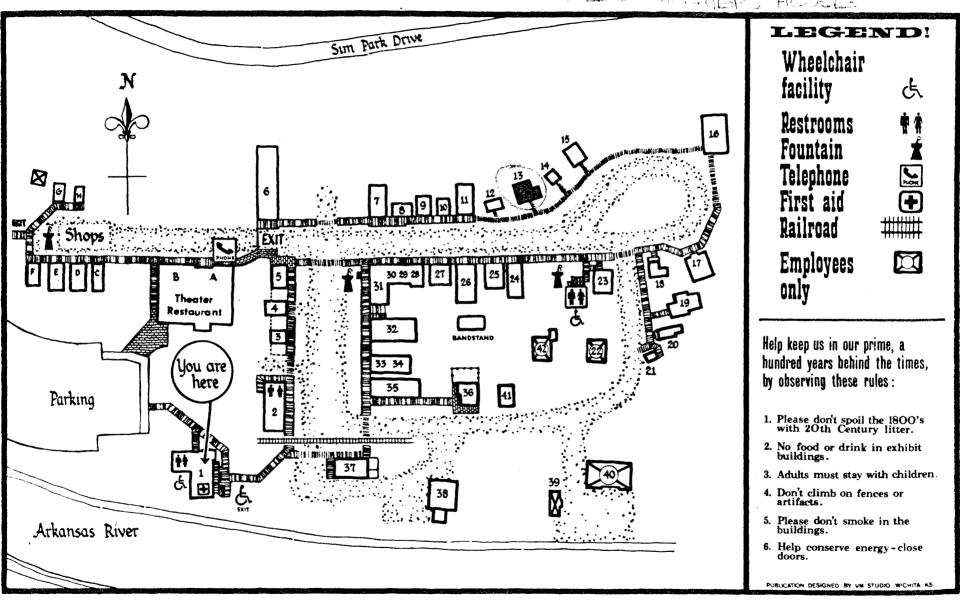
The south border of the lot is at a point approximately 12' west and 35' south of the southwest corner of the house, the line parallel with the west side of the house; thence along the museum property line, north east 50'; thence along a line southeast 70', and southwest for 50' back to the point of origin.







DARMIN SALES MONGERS HODEL



This map has been borrowed from the 1981 publication by Historic Wichita Sedgwick County, Inc. entitled An Illustrated Walking Tour Guide to Historic Wichita Cowtown.