OMB NO. 1024-0018 EXP. 12/31/84

date entered

United States Department of the Interior National Park Service

For NPS use only received SFP

7 1982

National Register of Historic Places Inventory—Nomination Form

See instructions in How to Complete National Register Forms

Type all entries	s—complete applicable	sections	10.776	
1. Nan	ne int blo as of t	e prosperity brough	Listrice reflects the	mercial essecti
historic BA	ATESVILLE COMMERCIAL N/A	HISTORIC DISTRICT	siness district was en ad of Arransos' oldest titom the bank of Whi	en Lie modest bus Lower (was s) an Case was laid out
2. Loca	ation main	and centr	al 3+5.	Ver Berraces out
street & number	r See attached map	ry lined Upper Main d destruction of YC	N/A	not for publication
city, town Ba	atesville	N/A vicinity of	congressional distr	ict First
state Arkansa	s cod	le 05 county	Independence	code 063
3. Clas	sification	ens of 5 Clar esarts plac (1881) and sev	Reck of the Uld Town	io meno mimbo Litesi anti Zafani
Category X district building(s) structure site object	Ownership public private both Public Acquisition in process being considered N/A	Status X occupied X unoccupied work in progress Accessible yes: restricted X yes: unrestricted no	Present Use agriculture _X commercial educational entertainment government industrial military	museum park private residence religious scientific transportation other:
4 Own	er of Prope	ety a deinsele e	ngs are included in th	Colina symmetri
street & number	N/A	continuation sheet	s state Ark	Touriel Style off actions are less visual actions of the control o
24	tesville	al Description		Kansas
courthouse, regi	istry of deeds, etc. Ind	ependence County Co	urthouse	rkansas 72501
002220	resentation 11e Community Surve	in Existing	Surveys perty been determined eligib	le?yes _Xn
.vI l'attemes	-May, 1979	Supplied Tilonal	es conecte a repeater	county X_ loca
depository for su	urvey records Arkan	sas Historic Preser	vation Program	mine of the or steeling about
city town i	ttle Rock		state And	rancas 72201

7. Description

Condition __x_ excellent

x excellent deteriorated
x good ruins
x fair unexposed

Check one

X unaltered

Check one

X original site

Describe the present and original (if known) physical appearance

Located on the same site as Batesville's earliest important business buildings the Commercial Historic District reflects the prosperity brought to an old inland riverport by the railroad and extractive exploitation in the period from 1880 to 1920 when the modest business district was entirely rebuilt. The District is located at the lower (west) end of Arkansas' oldest existing Main Street, platted in 1821. The street was laid out from the bank of White River on a point formed by the mouth of Poke Bayou and was extended by additions in 1837 and 1848 straight up the series of river terraces on which Batesville is built, rising about 100 feet in its one-and-a-half mile length. Business was concentrated on Lower Main and residences of the town's merchant, professional, and planter gentry lined Upper Main. After the 1840's expansion of the business center required destruction of residences or older business houses -- a process which has abated only in the past five years leaving six blocks of commercial buildings and six blocks of residences on Main Street.

The Commercial Historic District contains a high concentration of significant structures retaining their original fabric from the late 1870's to the 1920's. This District occupies the last block of the Old Town plat (1821) and several lots of the Old Town Addition (1837). The lower or western boundary has been drawn at State Street where the first blocks of contiguous party-walled structures begin. The clear boundaries on the north and south reflect the fact that the commercial district was no more than one-half block wide on each side of Main Street. Along Central Avenue, significant structures were built when the Poke Bayou Bridge made that cross street a thoroughfare. On the east, the facades of more recent buildings provide a gentle transition from the District to the full fabric of Batesville's downtown commercial and courthouse center.

Twenty-five buildings are included in the District. A majority were built during the period of greatest significance from 1880 to 1920. Two were built in the 1870's, fifteen between 1880 and 1900, and four between 1900 and 1920. One incompatible, Colonial style office building built in 1975 and one vacant lot occur at street corners and are less visually disturbing than they would be elsewhere. The character and relationship of the joined facades rising up both sides of the sloping street are the most appealing visual characteristics of the District.

While many of the structures are interesting individually, the unity produced by continuity of color, scale, and materials creates a strong impression. (See individual descriptions.) The common denominator is the use of local sandstone blocks as a construction material. Only four buildings are entirely brick (B6, B15, B16, B17). Five others are stone with brick facades (B5, B7, B12, B19). Two are stone with stuccoed facades (B9, B21), and eleven are entirely stone, either smooth or rusticated (B1, B2, B3, B4, B11, B13, B18, B22, B23, B24, B25). The weathered local sandstone, mellowed brickwork, and natural stucco blend into a pattern of color which gives the buildings unusual unity through time.

While only two structures may be said to express fully the characteristics of the Italianate style (B6, B15), the District has a vaguely Italianate flavor, expressed largely through window shapes. The round-arch lower floor openings of B1, B2, B12, B13, B16, B21, B22, and B23 create a repeated motif throughout the District. The segmentally arched upper windows of B1, B2, B3, B12, B15, B16, B17, B18, B19, B22, and B25 also establish a rhythmic recurrence.

United States Department of the InteriorNational Park Service

National Register of Historic Places Inventory—Nomination Form

OMB NO. 1024-0018 EXP. 12/31/84

For NPS use only

received

date entered

Continuation sheet

Item number

4

Page 1

SOUTH SIDE

First two buildings on Block 14 omitted.

Mr. W. G. Ketz, Jr., Trustee Box 2037
Batesville, Arkansas 72501

148 West Main Street
Mrs. J. D. Laman
Main Street (unnumbered)
Cave City, Arkansas 72521

132-134-136 West Main Street
Mr. Edward Conine
c/o Murphy, Blair, Post &
Stroud, Attorneys
Box 2595
Batesville, Arkansas 72501

Mobley Lumber Company c/o Freeman Mobley Box 2849 Batesville, Arkansas 72501

NORTH SIDE

189 West Main Street
Mr. and Mrs. Alton Lumpkin
189 West Main Street
Batesville, Arkansas 72501

175 West Main Street
Mr. Allen Meachum
Highway 64-E & I-40
Conway, Arkansas 72032

171 West Main Street
Mr. Hassell Marshall
Box 2313
Batesville, Arkansas 72501

161 West Main Street
Mrs. T. E. McBride
Box 12
Salado, Arkansas 72575

155 West Main Street
Mrs. Mayme C. Barnett &
Mrs. Katherine R. Barnett
c/o I. N. Barnett, Sr.
Box 2536
Batesville, Arkansas 72501

151 West Main Street
Mr. I. N. Barnett, Sr. & Estate
of C. W. Barnett
c/o Mr. I. N. Barnett, Sr.
Box 2536
Batesville, Arkansas 72501

141 West Main Street
Mr. Malcom Moore
Box 2151
Batesville, Arkansas 72501

133 West Main Street
Mr. W. E. Brewer
CB 103, 1261 N.W. 18th Avenue
Delray Beach, Florida 33445

115 West Main Street Commonwealth Theaters 215 West 18th Street Kansas City, Missouri 64108

101 West Main Street
Batesville Insurance and Abstract Co.
Box 2800
Batesville, Arkansas 72501

101 East Main Street
Mrs. W. B. Menard
1595 Case Street
Batesville, Arkansas 72501

NPS Form 10-900-a (7-81)

United States Department of the InteriorNational Park Service

National Register of Historic Places Inventory—Nomination Form

OMB NO. 1024-0018 EXP. 12/31/84

For NPS use only

received

date entered

Continuation sheet

Item number

Page 2

109 East Main Street
Mr. and Mrs. Paul Heasley
Box 2755
Batesville, Arkansas 72501

115 East Main Street
Mr. James A. Pittman
Route 7, Box 423
Batesville, Arkansas 72501

CENTRAL AVENUE - WEST SIDE ONLY

151 North Central Avenue Church of Christ, Scientist c/o Mr. W. G. Ketz, Jr. Box 2037 Batesville, Arkansas 72501

171-173-175 North Central Avenue Alcoholic Recovery Center, Inc. 171 North Central Avenue Batesville, Arkansas 72501

185 North Central Avenue
Mr. I. N. Barnett, Sr. and Estate
of C. W. Barnett
c/o I. N. Barnett, Sr.
Box 2536
Batesville, Arkansas 72501

NPS Form 10-900-a

United States Department of the InteriorNational Park Service

National Register of Historic Places Inventory—Nomination Form

OMB NO. 1024-0018
EXP. 12/31/84
For NPS use only
received
date entered

Continuation sheet

Item number

Page 1

Twenty structures contribute to the historical character of the District. Of these, two have architectural significance in terms of national style patterns (B6, B15), while eight are significant examples of local craftsmanship or carry out motifs important to the District (B1, B2, B4, B18, B19, B21, B22, B25). These features combine to give the District its distinctive appearance. In terms of materials, scale, and fenestration, ten others may be considered contributing structures which bind together the fabric of the District without visual interruption (B3, B5, B7, B11, B12, B13, B16, B17, B23, B24). Four structures (B8, B9, B10, B14) and one vacant lot (B20) do not contribute to the District. The area has suffered a twenty-year decline as business has moved elsewhere, but renewed interest is evident. Six buildings have had recent rehabilitative work and others are slated for re-use.

Despite the loss of bracketed cornices and some alteration to lower facades, the basic fabric of the Commercial Historic District remains intact with sufficient detail to evoke historic continuity and to symbolize the modest but sustained commercial prosperity of ninteenth and early twentieth-century Batesville.

BUILDINGS WHICH CONTRIBUTE TO THE DISTRICT

- B1 Arlington/Marvin Hotel (1880-1884), 189 W. Main: 2½-story rusticated tan sandstone; six round-headed arches with molded stone lintels supported by a continuous ogee molding, carved integral keystones; second story windows and attic vents with stone sills and segmental arched lintels; neon decoracted canopy and attached sign.
- B2 Guenzel Tailor Shop (1880), 175 W. Main: 2½-story rusticated sandstone; continues the facade of B1 with lower attic story.
- B3 Wycough-Long Building (1880), 170 W. Main: 2-story tan rusticated sandstone; originally continued the facade of B2; attic reduced to level of window sills; arches and lower front plastered; metal sashes in second story windows; wooden canopy.
- B4 People's Saving Bank (1891), 161 W. Main: 1-story tan sandstone with rusticated gray limestone facade; two heavy Romanesque arches supported on ogee mouldings; red terra-cotta plaques inset; stone slab sidewalk.
- B5 Garbarz Cobbler Shop (1905), 155 W. Main: 1-story red brick; corbelled and paneled above, tin cornice, recessed entrance.
- B6 Adler Building (1880), 151 W. Main: 2-story red brick; cast iron paneled pilasters and fluted Corinthian columns below; center staircase door with fanlight; above, round arch windows with limestone keystones, corbelled brick pilasters with string course, letter "a" carved on keystone of the central traceried window; wooden cable molding applied to the reveals of the upper windows.

NPS Form 10-900-a (7-81)

United States Department of the Interior National Park Service

National Register of Historic Places Inventory—Nomination Form

OMB NO. 1024-0018 EXP. 12/31/84

For NPS use only
received
date entered

Continuation sheet

Item number

Page 2

- B7 Baker Tin Shop (1920), 141 W. Main: 1-story sandstone with buff brick facade; limestone trim; corbelled brick cornice.
- B11 Handford Sign Shop (c. 1930), 151 N. Central: 1-story sandstone rubble; capped with a flat course.
- B12 Todisman-Walls Building (1885), 175 N. Central: 2-story sandstone with red brick facade; round arch opening below; segmental arched windows above; parapet panelled below corbelled cornice; stepped to follow slope of the street.
- B13 Erwin-Ewing Building (1885), 171 N. Central: 2-story sandstone; round arch openings below three rectangular windows with metal replacement sashes; lower facade covered with brown-painted board-and-batten siding, shingled canopy.
- B15 Case Building (1877), 101 E. Main: 2-story brick; recessed center door, facade supported on two circular iron posts, wooden canopy; segmentally arched windows, pressed tin lintel caps; parapet raised above brick dentil cornice; stuccoed storage building in the rear.
- B16 Case Building (1880), 109 E. Main: 2-story brick; round arch openings below; segmentally arched windows with stone lintels above, corbelled brick cornice; circular vents in center of brick panels.
- B17 Case Building (1880), 115 E. Main: 2-story brick; continuous facade with B16; lower floor covered in green glass tiles; aluminum canopy.
- B18 I. N. Reed Store (1880), 114 E. Main: 2-story rusticated sandstone; rectangular cast iron posts with intaglio decoration; segmentally arched stone lintels with integral keystone.
- B19 Earnheart Hotel (1904), 100 E. Main: 2-story rusticated sandstone with brick facade; cast iron fluted Corinthian columns, jigsaw work in transom above the center staircase door; rusticated sandstone quoins, keystones, string courses, and other trim; demi-lunette attic vents with full window treatment; parapet repaired with partial panels and decorative corbels.
- B21 Rutherford Hall (1887), 132 W. Main: 2-story sandstone with scored stucco facade; round arched windows, semi-circular fanlight above center door; belt course; iron balcony removed.
- B22 George Miniken Store (1879), 134 W. Main: 2-story sandstone; round arch openings with flush facings supporting keystones; segmentally arched lintels above.
- B23 Miniken Store (1886), 136 W. Main: 2-story sandstone; continuation of lower facade of B22 with narrower arches broken by insertion of a heavy lintel at imposts; staircase entrance on west end.

NPS Form 10-900-a (7-81)

United States Department of the Interior National Park Service

National Register of Historic Places Inventory—Nomination Form

OMB NO. 1024-0018 EXP. 12/31/84

For NPS use only

received

date entered

Continuation sheet

Item number

Page

- B24 Canaan's Buildings (c. 1907), 148 W. Main: 2-story rusticated sandstone; cast iron rectangular posts in pilaster form; rusticated lintels and sills above.
- B25 Bevans Drug Company (1880), 162 W. Main: 2-story sandstone; lower facade covered with tan glass tiles; upper windows with segmentally arched lintels.

BUILDINGS WHICH DO NOT CONTRIBUTE TO THE DISTRICT

- B8 Brewer Store (1938), 133 W. Main: Sheet tin lintel with two vents, supported by wooden frame attached to party walls.
- B9 Melba Theater (1940), 115 W. Main: 2-story sandstone and brick with stuccoed and tiled facade; glazed orange tiles and green composition panels below; neon trimmed marquee and sign; stylized pilaster capital on east corner.
- B10 Batesville Insurance and Abstract Co. (1975), 101 W. Main: 1-story brick and frame; brick ends terminate in stylized chimney outlines.
- B14 Barnett Building (1934), 169 N. Central: 2-story sandstone with brick facade; metal casement windows; recessed loading dock; marble plaque lettered "BARNETT".
- B20 Vacant lot.

United States Department of the Interior National Park Service

National Register of Historic Places Inventory—Nomination Form

OMB NO. 1024-0018 EXP. 12/31/84

For NPS use only received

date entered

Continuation sheet

Item number

7

Page 4

Addendum to the Batesville Commercial Historic District

- B1 Arlington/Marvin Hotel (1880-1884), 189 West Main Street --- SIGNIFICANT
- B2 Guenzel Tailor Shop (1880), 175 West Main Street --- SIGNIFICANT
- B3 Wycough/Long Building (1880), 170 West Main Street --- Contributing
- B4 People's Savings Bank (1891), 161 West Main Street --- SIGNIFICANT
- B5 Garbarz Cobbler Shop (1905), 155 West Main Street --- Contributing
- B6 Adler Building (1880), 151 West Main Street --- SIGNIFICANT
- B7 Baker Tin Shop (1920), 141 West Main Street --- Contributing
- B8 Brewer Store (1938), 133 West Main Street --- Non-contributing
- B9 Melba Theater (1940), 115 West Main Street --- Non-contributing
- B10 Batesville Abstract & Insurance (1975), 101 West Main Street --- Non-contributing
- B11 Handford Sign Shop (ca. 1930), 151 North Central Street --- Contributing
- B12 Todisman/Walls Building (1885), 173-175 North Central Street --- Contributing
- B13 Erwin/Ewing Building (1885), 171 North Central Street --- Contributing
- B14 Barnett Building (1934), 169 North Central Street --- Non-contributing
- B15 Case Building (1877), 101 East Main Street --- SIGNIFICANT
- B16 Case Building (1880), 109 East Main Street --- Contributing
- B17 Case Building (1880), 115 East Main Street --- Contributing
- B18 I. N. Reed Store (1880), 114 East Main Street --- Contributing
- B19 Earnheart Hotel (1904), 100 East Main Street --- SIGNIFICANT
- B20 (vacant lot), 104 West Main Street --- Non-contributing
- B21 Rutherford Hall (1887), 132 West Main Street --- SIGNIFICANT
- B22 George Miniken Store (1879), 134 West Main Street --- SIGNIFICANT
- B23 Miniken Store (1886), 136 West Main Street --- Contributing

NPS Form 10-900-a (7-81)

United States Department of the InteriorNational Park Service

National Register of Historic Places Inventory—Nomination Form

OMB NO. 1024-0018 EXP. 12/31/84

For NPS use only

received

date entered

Continuation sheet

Item number

Page 5

B24 - Canaan's Building (c. 1907), 148 West Main Street --- Contributing

B25 - Bevans Drug Company (1880), 162 West Main Street --- Contributing

8. Significance

Period prehistoric 1400–1499 1500–1599 1600–1699 1700–1799X 1800–1899X 1900–	Areas of Significance—C archeology-prehistoric archeology-historic agriculture X architecture art X commerce communications	community plann conservation economics education engineering	ing landscape architecture law literature military music philosophy politics/government	religion science sculpture social/ humanitarian theater transportation other (specify)
Specific dates	1877-1920	Builder/Architect	See Text	Ual' References

Statement of Significance (in one paragraph)

SUMMARY

The Batesville Commercial Historic District is significant for its historic associations as well as for the character of its architecture. The District symbolizes Batesville's past as the center of commerce in the upper White River Valley. The stores, hotels, and opera halls which make up the District are linked inextricably with the names of the leading families whose enterprise created them. Architecturally, the District contains significant examples of the work of local craftsmen in indigenous sandstone and limestone, giving a unique sense of place to the District.

ELABORATION

Batesville was a commercial center from its founding in 1821. Laid out on the site of a trading post established before 1814, its location on the edge of the Ozark escarpment where the Southwest Trail crossed the White River made it a natural entrepot for the upper White River system. Batesville merchants brought down the diversified products of the Ozark region and exchanged them for manufactured goods to distribute up river, connecting with national commerce through the Ohio-Mississippi complex. The importance of the location was recognized by the establishment there of the Federal Land Office in 1822 and of the northern branch of the State Bank in 1838. The town's stubborn Whiggishness in a Democratic state was evidence of the dominance of the merchant interest.

Trade patterns were little changed by the Civil War disruption, but post-war technology and earier access to capital expanded possibilities for exploitation of the upper country, creating a larger scale of prosperity. The coming of the railroad to Newport in 1873 and the extension of a branch line into Batesville in 1883 opened new opportunities for bringing products down the river to the railhead. Cotton became the region's leading commodity for the first time, followed closely by lumber which was floated in great rafts down to Batesville to be made into barrel staves or excelsior or shipped out by rail. Manganese, lime, silica, limestone, marble, and zinc were extracted in increasing quantities. The White River Locks and Dams, begun at Batesville in 1903, were followed by extension of the railroad up the White in 190%. The Batesville business community generally enjoyed sustained prosperity from the 1870's through the 1920's. The Commercial Historic District symbolizes this bustling era of extractive exploitation based on river and rail traffic. A series of fires in 1880 and increased prosperity transformed the old business district and extended it farther up Main Street, creating an architectural heritage of stores, hotels and entertainment halls suitable to the prosperous, optimistic forty years from 1880 to 1920.

The structures comprising the District are inextricably related to the names of the leading families of the area whose enterprise created this visually interesting grouping.

9. Major Bibliographical References

See continuation sheet

	emututalii	salmoroso	- Sigil	krolige 2031-0081
10. Geograph	hical Data	grinaering		1730 - 1739 as a sale
Acreage of nominated propert		ig/aubal _	anabsalni.	-008) X
Quadrangle name <u>Batesville</u> , Arkansas		Quadrangle scale 1:24000		
UMT References	See Text	and dell'Architect	20	Spenific dates 15,7-15
A 115 6 211 51315 Zone Easting	3 19 5 19 0 15 15 Northing	Zone	6 2 11 6 16 10 Easting	3 19 5 19 1 14 15 Northing
c 115 6 211 71410	319 519 01415	D 115	6/211/61110	319 519 914 10
E L L L L L L L L L L L L L L L L L L L		ota al F		
G		H	البالما	لبليان
Verbal boundary description	on and justification	rimine op the cost of the cost	era salas welc v families wa	ores, movels, and ope e names of the leadin
See continuation	sheet	es of the work		strict contains signi
List all states and countie		anning state or c	ounty houndaries	
state N/A	code	county	ounty boundaries	code
state	code	la contra la contra	al engles delle	code
11. Form Pre		county	The art of the college	code
organization Arkansas Co	llege Historic Pro ollege	Panch of the S	gram ate 20 Februa	ry, 1982
street & number	Jud .noijaurzib.	all from our to	elephone (501)	793-9813
city or town Batesville	s. for exploitesion he coming of the h	artherarazog s	tate Arkansas	72501
12. State His	toric Pres	ervation	Officer C	ertification
The evaluated significance of t	this property within the	state is:	25356 OJ 11100	cien's leading common
national	state	X local		
As the designated State Histor 665), I hereby nominate this pr according to the criteria and pr	operty for inclusion in the rocedures set forth by the	ne National Register	and certify that it h	
State Historic Preservation Off	icer signature	06101	4 Ices	H KALOVIKOSTATAS TO S SONO BESCHOOLD UNIS TE
title State Historic Pr	eservation Office	r famusoes hiera	date	9-1-82
For NPS use only				
I hereby certify that this	property is included in the	ne National Register Entered in		" / /n=
Celoser 4	yers	National Re	gister date	10/7/82
Keeper of the National Rec	JISTEL			
Attest:			date	
Chief of Registration				

OMB NO. 1024-0018 EXP. 12/31/84

United States Department of the InteriorNational Park Service

National Register of Historic Places Inventory—Nomination Form

For NPS use only
received
date entered

Continuation sheet

Item number

9

Page 1

Batesville (Arkansas) Guard, January, 1877 - Present

Biographical and Historical Memoirs of Northeast Arkansas, Chicago: Goodspeed Publishing Co., 1889.

Hempstead, Fay. A Pictorial History of Arkansas. St. Louis: N. D. Thompson Publishing Co., 1890.

Independence County Chronicle. Batesville, Arkansas. Publised Quarterly by the Independence County Historical Society. I (October, 1959) - Present.

McGinnis, Clyde. "A History of Independence County, Arkansas," <u>Independence County</u> Chronicle, XVII (April, 1976).

NPS Form 10-900-a

United States Department of the InteriorNational Park Service

National Register of Historic Places Inventory—Nomination Form

OMB NO. 1024-0018 EXP. 12/31/84

For NPS use only

received

date entered

Continuation sheet

Item number 10

Page :


The Batesville Commercial Historic District consists of the structures standing on Lots 6, 7, 8, 9, 10, and the southern 125 feet of Lots 4 and 5, in Block 13, 0ld Town plat of Batesville (1821); and on Lots 2, 4, 5, and the eastern 25 feet of Lot 2, in Block 14, 0ld Town plat of Batesville (1821); and on Lot 10, Block 15, 0ld Town Addition to Batesville (1837); and on Lot 1, Block 16, 0ld Town Addition to Batesville (1837).

JUSTIFICATION

The boundaries are clearly marked on the north, south and west by broken, peripheral commercial development, contrasting sharply with the dignified, party-walled fabric of Main Street and Central Avenue. At the eastern boundary of the District, newer facades erected between 1930 and 1960 proceed up Main making a clear transition to a more recent era of building.



Sarah Brown, photographer
November, 1981
Negative at AHPP
View from West at the intersection of
State St. & Main St.
No. 1 of 31






Sarah Brown, photographer November, 1981 Negative at AHPP View from Northwest No. 2 of 31





Sarah Brown, photographer
November, 1981
Negative at AHPP
View from East at the intersection of
North Central St. & Main St.
No. 3 of 31





Sarah Brown, photographer November, 1981 Negative at AHPP View from Southwest No. 4 of 31






Sarah Brown, photographer November, 1981 Negative at AHPP View from Southeast No. 5 of 31




Sarah Brown, photographer November, 1981 Negative at AHPP View from East No. 6 of 31






B-1, Arlington/Marvin Hotel Batesville Commercial Historic District Batesville, Arkansas

Sarah Brown, photographer November, 1981 Negative at AHPP View from Southeast No. 7 of 31



B-2, Guenzel Tailor Shop Batesville Commercial Historic District Batesville, Arkansas

Sarah Brown, photographer November, 1981 Negative at AHPP View from Southeast NoJ 8 of 31




B-3, Wycough/Long Building Batesville Commercial Historic District Batesville, Arkansas

Sarah Brown, photographer November, 1981 Negative at AHPP View from Southeast No. 9 of 31



B-4, People's Savings Bank Batesville Commercial Historic District Batesville, Arkansas

Sarah Brown, photographer November, 1981 Negative at AHPP View from Southeast No. 10 of 31




B-5, Garbarz Cobbler Shop Batesville Commercial Historic District Batesville, Arkansas

Sarah Brown, photographer November, 1981 Negative at AHPP View from Southeast No. 11 of 31



B-6, Adler Building Batesville Commercial Historic District Batesville, Arkansas

Sarah Brown, photographer November, 1981 Negative at AHPP View from Southeast No. 12 of 31



B-7, Baker Tin Shop Batesville Commercial Historic District Batesville, Arkansas

Sarah Brown, photographer November, 1981 Negative at AHPP View from Southeast No. 13 of 31




B-8, Brewer Store Batesville Commercial Historic District Batesville, Arkansas

Sarah Brown, photographer November, 1981 Negative at AHPP View from Southeast No. 14 of 31




B-9, Melba Theater Batesville Commercial Historic District Batesville, Arkansas

Sarah Brown, photographer November, 1981 Negative at AHPP View from Southeast No. 15 of 31



B-10, Batesville Abstract & Insurance Batesville Commercial Historic District Batesville, Arkansas

Sarah Brown, photographer November, 1981 Negative at AHPP View from Southeast No. 16 of 31



B-11, Handford Sign Shop Batesville Commercial Historic District Batesville, Arkansas

Sarah Brown, photographer November, 1981 Negative at AHPP View from East No. 17 of 31




B-12, Todisman-Walls Building Batesville Commercial Historic District Batesville, Arkansas

Sarah Brown, photographer November, 1981 Negative at AHPP View from East No. 18 of 31




B-13, Erwin-Ewing Building Batesville Commercial Historic District Batesville, Arkansas

Sarah Brown, photographer November, 1981 Negative at AHPP View from East No. 19 of 31



B-14, Barnett Building Batesville Commercial Historic District Batesville, Arkansas

Sarah Brown, photographer November, 1981 Negative at AHPP View from East No. 20 of 31



B-15, Case Building Batesville Commercial Historic District Batesville, Arkansas


Sarah Brown, photographer November, 1981 Negative at AHPP View from Southeast No. 21 of 31



B-16, Case Building Batesville Commercial Historic District Batesville, Arkansas

Sarah Brown, photographer November, 1981 Negative at AHPP View from Southeast No. 22 of 31 B-17, Case Building Batesville Commercial Historic District Batesville, Arkansas

Sarah Brown, photographer November, 1981 Negative at AHPP View from Southeast No. 23 of 31



B=18, I.N. Reed Store Batesville Commercial Historic District Batesville, Arkansas

Sarah Brown, photographer November, 1981 Negative at AHPP View from Northwest No. 24 of 31



B-19, Earnheart Hotel Batesville Commercial Historic District Batesville, Arkansas

Sarah Brown, photographer November, 1981 Negative at AHPP View from Northwest No. 25 of 31




B-20, Vacant Lot Batesville Commercial Historic District Batesville, Arkansas

Sarah Brown, photographer November, 1981 Negative at AHPP View from Northwest No. 26 of 31



B-21, Rutherford Hall Batesville Commercial Historic District Batesville, Arkansas Sarah Brown, photographer November, 1971 Negative at AHPP View from Northwest No. 27 of 31



B-22, George Miniken Store Batesville Commercial Historic District Batesville, Arkansas

Sarah Brown, photographer November, 1981 Negative at AHPP View from Northwest No. 28 of 31



B-23, Miniken Store Batesville Commercial Historic District Batesville, Arkansas

Sarah Brown, photographer November, 1981 Negative at AHPP View from Northwest No. 29 of 31



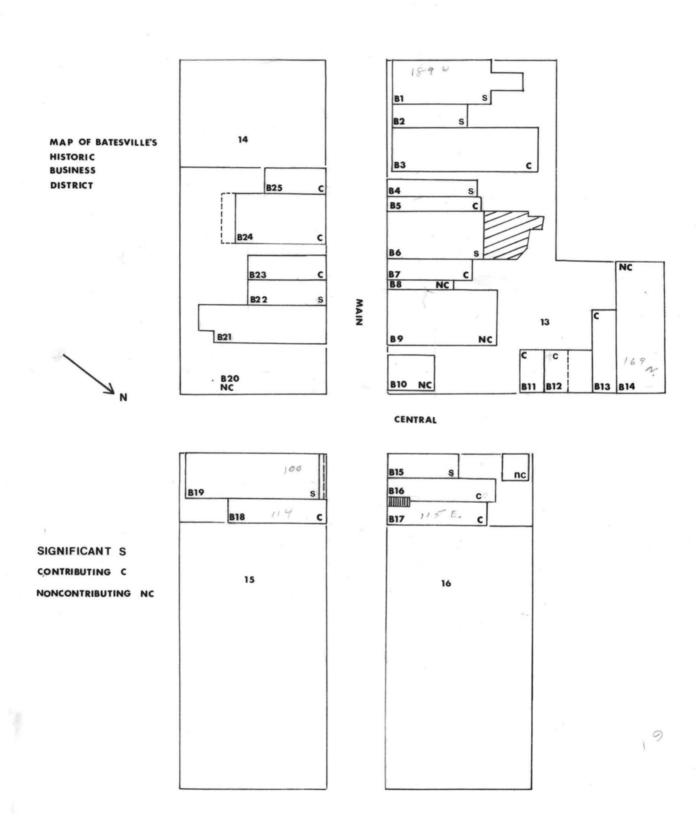
B-24, Canaan's Buildings Batesville Commercial Historic District Batesville, Arkansas

Sarah Brown, photographer November, 1981 Negative at AHPP View from Northwest No. 30 of 31



B-25, Bevans Drug Company Batesville Commercial Historic District Batesville, Arkansas

Sarah Brown, photographer November, 1981 Negative at AHPP View from Northwest No. 31 of 31



National Register of Historic Places

Note to the record

Additional Documentation: 2005

Independence County, Arkansas

County and State

United States Department of the Interior

National Park Service

Name of Property

National Register of Historic Places Continuation Sheet

Section number	5	Page	1

In 2004, a resurvey of the Batesville Commercial Historic District was undertaken. Based upon the resurvey, the revised resource count for the Batesville Commercial Historic District is:

	Contributing	Non-contributing	Parking Lot*
Buildings	38	14	9
Sites	0	0	0
Structures	0	0	0
Objects	0	0	0
TOTAL	38	14	9

^{*}Not included in resource count

In regards to percentages and parking lots, the number of parking lots increased from one in 1982 (4% of the total number of properties surveyed) to a total of four parking lots in 1990 (6.5% of the total number of properties surveyed). Two of these parking lots had previously been contributing structures in 1982. In 2004, nine of the surveyed properties were parking lots (14.7% of the total number of properties surveyed), three of these parking lots having been contributing to both the 1982 and 1990 count.

Property IN0626, located at 136 N. Central, was not included in either of the previous surveys. This property is a parking lot, and is not included in either the contributing/non-contributing count.

Property IN0531, located at 109-115 E. Main, was surveyed as one building in 2004, though it had previously been listed as two building in the 1982 survey. The surveyor noted in his architectural comments that the "continuity of the façade warrants one listing," and the office is in agreement with this comment.

The list of contributing/non-contributing from the 2004 resurvey is as follows:

Batesville Commercial Historic District

Resource #	Address	Name	2004 C/NC
IN0433	189 W. Main	Arlington Hotel	Parking Lot
IN0549	175 W. Main	Guenzel Tailor Shop	Parking Lot

Name of Property

County and State

United States Department of the Interior

National Park Service

National Register of Historic Places Continuation Sheet

Section numb	er5 Page			
IN0546	170 W. Main	Wycough/Long Bldg.	Parking Lot	
IN0545	161 W. Main	1st Bank of Batesville	C	
IN0544	155 W. Main	Garbarz Shoe Shop	C	
IN0543	151 W. Main	Adler Bldg.	\mathbf{C}	
IN0542	141 W. Main	Baker Tin Shop	C	
IN0541	133 W. Main	Brewer Bldg.	\mathbf{C}^{1}	
IN0540	115 W. Main	Melba Theatre	C	
IN0539	103 W. Main	Batesville Abstract & Title	NC	
IN0536	151 N. Central	Handford Sign Shop	C	
IN0548	171 N. Central	Todisman Walls Bldg.	C	
IN0537	175 N. Central	Erwin/Ewing Bldg.	С	
IN0538	177 N. Central	Barnett Bldg.	C	
IN0626	136 N. Central		Parking Lot	
IN0532	101 E. Main	Case Bldg.	C	
IN0531	109/115 E. Main	Case Bldg.	С	
IN0627	117/129 E. Main	Dorr-Kennedy Sanitarium	NC	
IN0628	143 E. Main	JE Bldg.	NC	
IN0629	157 E. Main	Furnishings & Findings	NC	
IN0630	187 E. Main	Furniture-4-Less	NC	
IN0631	201 E. Main	Crosby Drugstore	NC	
IN0632	217 E. Main	Maxfield Bldg.	NC	
IN0633	231 E. Main	Hail Bldg.	С	
IN0634	243 E. Main	General Dry Goods Store	С	
IN0635	255 E. Main	Thompson's Jewelry	С	
IN0636	267 E. Main	Barnett Brothers Mercantile	C	
IN0637	301 E. Main	Platter Inn	NC	

Name of Property

County and State

United States Department of the Interior

National Park Service

National Register of Historic Places Continuation Sheet

Section number	5 Page	3	
IN0638	315 E. Main	Arkansas Dry Goods Store	Parking Lot
IN0639	325 E. Main	Arkansas Dry Goods Store	C
IN0640	347 E. Main	Barnett Bros. Bldg.	C
IN0641	363 E. Main	Bo Riddle Boots	NC
IN0642	377 E. Main		C
IN0643	389 E. Main	Pete Phillips Battery & Service Station	C
IN0530	162 W. Main	Bevans Drug Company	Parking Lot
IN0526	148 W. Main	Canaan's Bldg	C
IN0527	136 W. Main	Miniken Store	C
IN0529	130 W. Main	George Miniken Store	C
IN0528	108 W. Main	Rutherford Hall	C
IN0525	104 W. Main	Luster Food Store	Parking Lot
IN0533	100 E. Main	Earnheart Motel	Parking Lot
IN0534	114 E. Main	I.N. Reed Store	Parking Lot
IN0535	130 E. Main	Earnheart Building	C
IN0644	134 E. Main	Renee's (Alt. name)	NC
IN0645	146 E. Main	Randy's Music (Alt. name)	C
IN0646	148 E. Main	Guenzel Dry Cleaning	C
IN0647	158 E. Main	Wade Bldg.	С
IN0431	192 E. Main	Independence County Courthouse	C
IN0648	206 E. Main	Fitzhugh Bldg.	С
IN0649	220 E. Main		С
IN0650	226 E. Main	Heuer Family Shoe Store (Alt. name)	NC
IN0651	248 E. Main	Batesville Title (Alt. name)	C
IN0652	250 E. Main	Charlie's Menswear (Alt. name)	NC

County and State

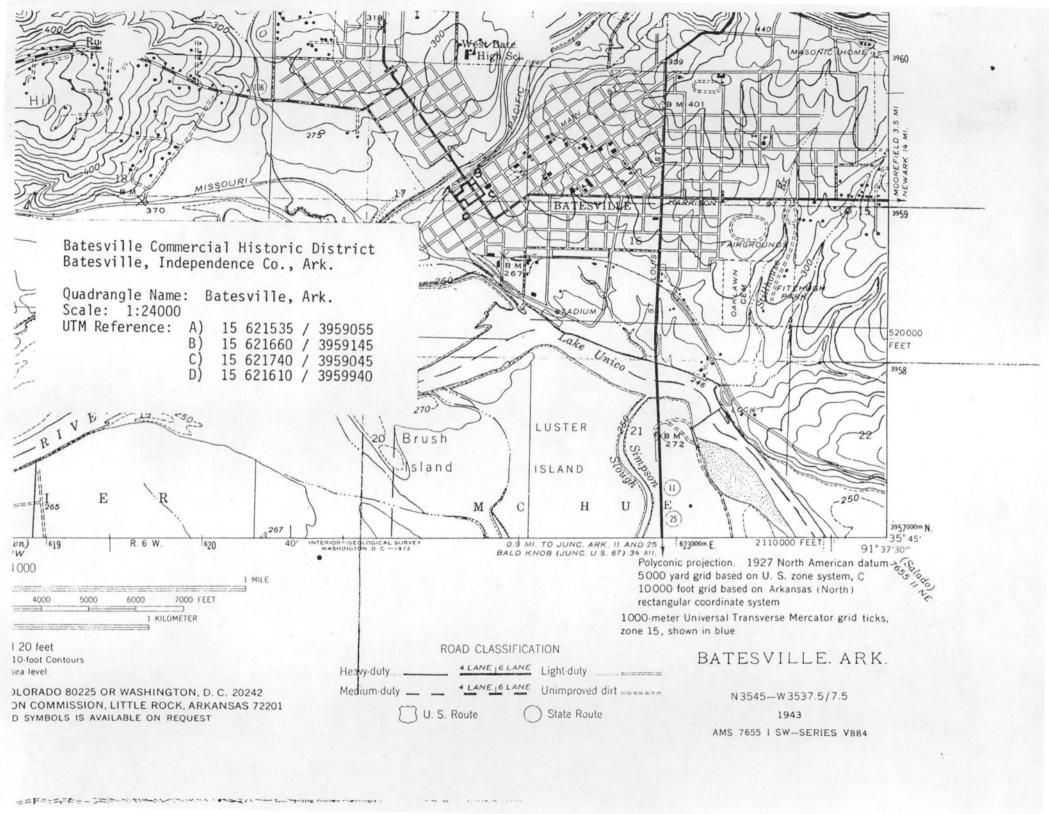
Name of Property

United States Department of the Interior

National Park Service

National Register of Historic Places Continuation Sheet

	Section number	5 Page	4		
_					
	D10652	266E M.'-	Challes Markey Leveley		
	IN0653	266 E. Main	Charles Mosby Jewelry	C	
	IN0654	276 E. Main	Fellowship Bible Church (Alt. name)	NC	
	IN0655	286 E. Main	Batesville Drug Company	C	
	IN0656	296 E. Main	Skinner Jewelry (Alt. name)	NC	
	IN0657	308 E. Main	R. D. Williams Company	C	
	IN0658	312 E. Main	Grocery Store	C	
	IN0659	330 E. Main	Lander's Theatre	C	
	IN0660	368 E. Main	U.S. Post Office	C	



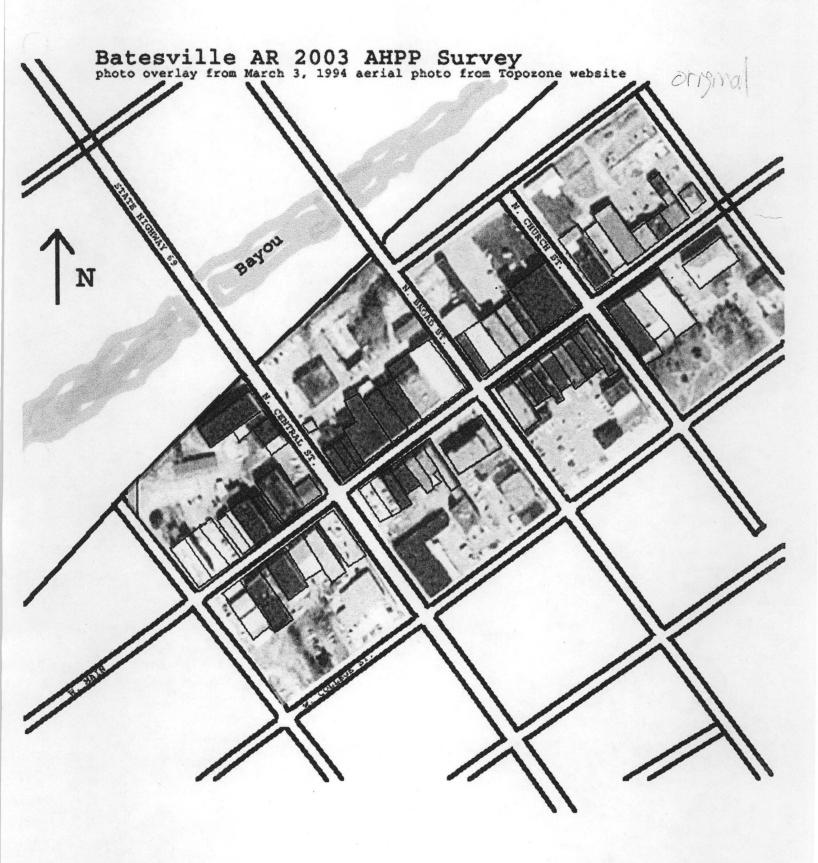
topozone

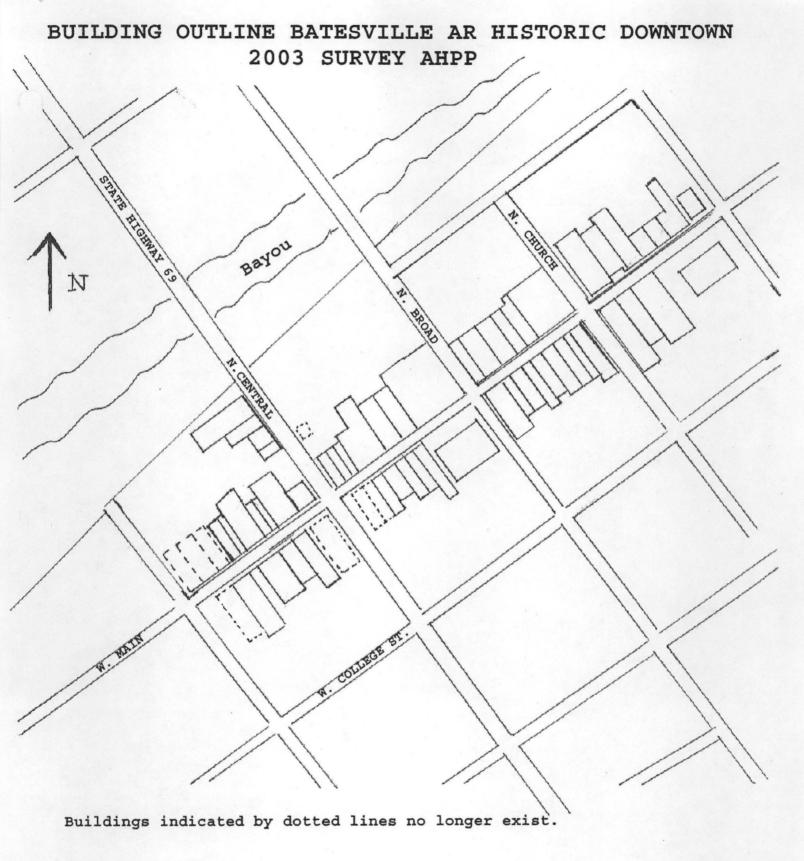
TOPOZONE | WEB SERVICES IEW MAPS UTM 15 621888E 3959314N (WGS84/NAD83) Map/Photo Info USGS Batesville Quad Topo Download USGS Elevation Data Unavailable Photo Download **USGS Topo Maps** topozone No topo basemap 1:24K/25K Series 1:100K Series 1:250K Series **TopoZone Pro** Shaded Relief ✓ Street Maps **Aerial Photos** ✓ Black and White Color Infrared **Map Size** ○ Small Medium Large Huge **View Scale** 1:10,000 **Update Map Coordinate Format UTM Coordinate Datum** WGS84/NAD83 ✓ Show target Email this map Bookmark this map Print this map 0.1 0.2 0.3 0.4 0.08 0.24 0.32

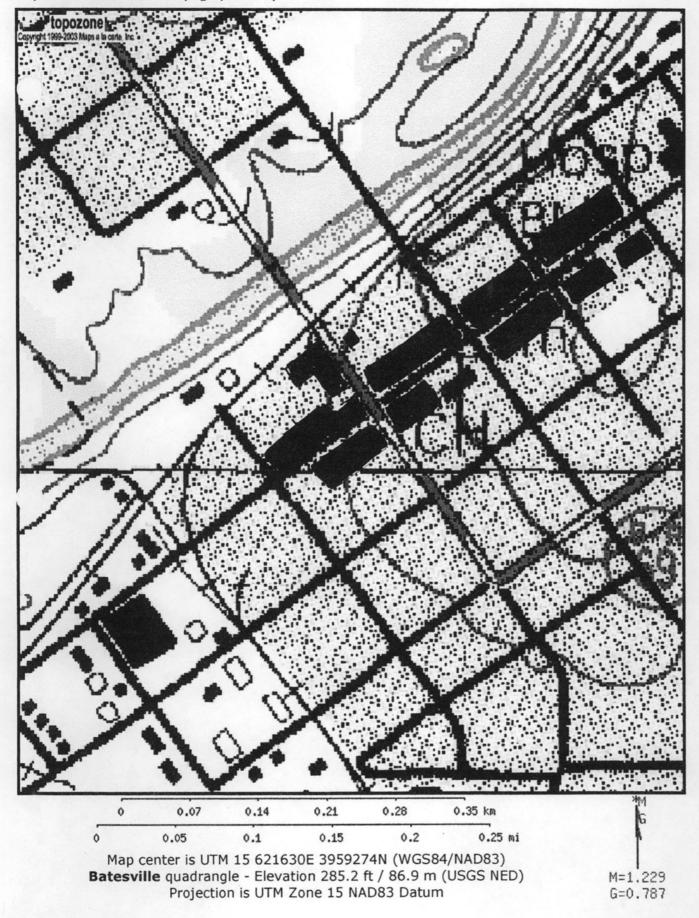
march 3, 1994 photo date

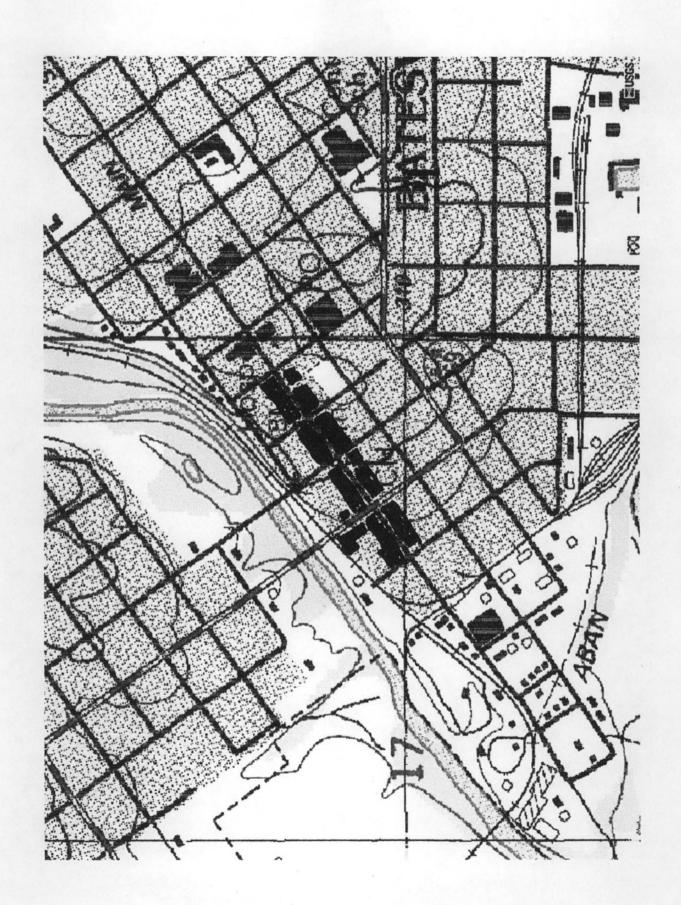
TopoZone.com © 1999-2003 Maps a la carte, Inc. - All rights reserved.

Use of this site is governed by our Conditions and Terms of Use. We care about your privacy - please read our Privacy Statement.









UNITED STATES DEPARTMENT OF THE INTERIOR NATIONAL PARK SERVICE

NATIONAL REGISTER OF HISTORIC PLACES EVALUATION/RETURN SHEET

REQUESTED ACTION: ADDITIONAL DOCUMENTATION
PROPERTY Batesville Commercial Historic District NAME:
MULTIPLE NAME:
STATE & COUNTY: ARKANSAS, Independence
DATE RECEIVED: 1/06/05 DATE OF PENDING LIST: DATE OF 16TH DAY: DATE OF 45TH DAY: 2/19/05 DATE OF WEEKLY LIST:
REFERENCE NUMBER: 82000834
NOMINATOR: STATE
REASONS FOR REVIEW:
APPEAL: N DATA PROBLEM: N LANDSCAPE: N LESS THAN 50 YEARS: N OTHER: N PDIL: N PERIOD: N PROGRAM UNAPPROVED: N REQUEST: N SAMPLE: N SLR DRAFT: N NATIONAL: N
COMMENT WAIVER: N
ACCEPTRETURNREJECTDATE
ABSTRACT/SUMMARY COMMENTS:

DOCUMENTATION see attached comments Y/N see attached SLR Y/N

RECOM./CRITERIA

TELEPHONE

If a nomination is returned to the nominating authority, the nomination is no longer under consideration by the NPS.

National Register of Historic Places

Note to the record

Additional Documentation: 2016

UNITED STATES DEPARTMENT OF THE INTERIOR NATIONAL PARK SERVICE

NATIONAL REGISTER OF HISTORIC PLACES EVALUATION/RETURN SHEET

REQUESTED ACTION: ADDITIONAL D	OCUMENTATION
PROPERTY Batesville Commercia NAME:	l Historic District
MULTIPLE NAME:	
STATE & COUNTY: ARKANSAS, Inde	pendence
DATE RECEIVED: 4/22/16 DATE OF 16TH DAY: DATE OF WEEKLY LIST:	DATE OF PENDING LIST: DATE OF 45TH DAY: 6/07/16
REFERENCE NUMBER: 82000834	
NOMINATOR: STATE	
REASONS FOR REVIEW:	
APPEAL: N DATA PROBLEM: N LA OTHER: N PDIL: N PE REQUEST: Y SAMPLE: N SL	NDSCAPE: N LESS THAN 50 YEARS: N RIOD: N PROGRAM UNAPPROVED: N R DRAFT: N NATIONAL: N
COMMENT WAIVER: N ACCEPTRETURNRE	JECT 68.2016 DATE
ABSTRACT/SUMMARY COMMENTS:	
Changes Status & 1 Sldg Changes Persource Count	tation
Changes Shahrs of 1 5ldg	
Charges Pasource Court	
1 111	1) 4 6
RECOM. / CRITERIA Accept Addis	f. Documentation
REVIEWER JOHN	DISCIPLINE
TELEPHONE	DATE
DOCUMENTATION see attached comm	ents Y/N see attached SLR Y/N

If a nomination is returned to the nominating authority, the nomination is no longer under consideration by the NPS.

Da4aaa.:11a	C	Hataria District	A.J.J.; 1	D
Baresville	Commerciai	Historic District	— Addinonai	Locumentation

Name of Property

Independence County, Arkansas

County and State

United States Department of the Interior

National Park Service

National Register of Historic Places Continuation Sheet

Section number	5	Page	
----------------	---	------	--

The revised resource count for the Batesville Commercial Historic District is:

	Contributing	Non-contributing
Buildings Sites Structures Objects	39	13
Totals	39	13

The district contains the following individually-listed properties:

Batesville Confederate Monument - Listed May 3, 1996.

Batesville Commercial Historic District – Additional Documentation	Independence County, Arkansas
Name of Property	County and State

United States Department of the Interior National Park Service

National Register of Historic Places Continuation Sheet

Section number	7	Page	

In the original nomination for the Batesville Commercial Historic District, the Building at 187 East Main (Furniture 4-Less) was considered to be non-contributing to the District due to the installation of a metal slipcover on the building. However, the building should now be considered to be a contributing resource. A recent project removed the metal slipcover, exposing the original façade that was underneath. As a result, the building is considered to be a contributing resource in the Batesville Commercial Historic District.

Name of Property

Independence County, Arkansas

County and State

United States Department of the Interior

National Park Service

National Register of Historic Places Continuation Sheet

Section number	Page			

Photo Log

Name of Property: Batesville Commercial Historic District – Building at 187 Main Street

City or Vicinity: Batesville

County: Independence County State: Arkansas

Photographer: Callie Williams

Date Photographed: February 17, 2016

Description of Photograph(s) and number, include description of view indicating direction of camera:

1 of <u>2</u>. View of the northeast and southeast façades of the building, looking west.

2 of <u>2</u>. View of the southeast façade of the building, looking north.





National Register of Historic Places

Note to the record

Additional Documentation: 2017

Independence County, Arkansas

County and State Apr 2 0005 79

United States Department of the Interior National Park Service

National Register of Historic Places Continuation Sheet

Section number 4, 5 Page



1. National Park Service Certification		
I hereby certify that this property is:		
entered in the National Register		
determined eligible for the National Register		
determined not eligible for the National Register		
Vother (explain:) Accept Additional Documentation		
July July	6-13-2017	
Signature of the Keeper	Date of Action	
E. / /		

The revised resource count for the Batesville Commercial Historic District is:

	Contributing	Non-contributing		
Buildings Sites	40	13		
Structures Objects				
Totals	40	13		

The district contains the following individually-listed properties:

Batesville Confederate Monument - Listed May 3, 1996.

Batesville Commercial	Historic District -	Additional Documentation

Name of Property

Independence County, Arkansas

County and State

United States Department of the Interior

National Park Service

National Register of Historic Places Continuation Sheet

Section number	7	Page	

In the 1990 amendment to the Batesville Commercial Historic District, the building at 187 East Main Street was counted as two separate buildings that were both non-contributing, a two-story building at 189 East Main Street and a one-story building at 187 East Main Street. However, when the resurvey of the district was done in 2004, the building was mistakenly counted as one building with an address of 187 East Main Street, again non-contributing. After a recent project removed the metal slipcover, exposing the original façade that was underneath, the building was updated to be considered a contributing resource in the Batesville Commercial Historic District. The purpose of this additional documentation is to once again have the building count as two buildings, 189 East Main and 187 East Main Street, and to have both buildings be counted as contributing.

National Register of Historic Places Memo to File

Correspondence

The Correspondence consists of communications from (and possibly to) the nominating authority, notes from the staff of the National Register of Historic Places, and/or other material the National Register of Historic Places received associated with the property.

Correspondence may also include information from other sources, drafts of the nomination, letters of support or objection, memorandums, and ephemera which document the efforts to recognize the property.

nited States Department of the Interior Itional Park Sorvice

Batesville Commercial Historic District	harded efficient two attentions and transition to world
ndependence County	
ARKANSAS	0/1/22-2487
	Working No. 9/7/82-2457
	Fed. Reg. Date: 2.1.83 Date Due: 20/7/82 - 10/22/8
	Action: ACCEPT 10/2
resubmission	Entered in the RETURN
nomination by person or local government	National Register REJECT
owner objection	Federal Agency:
appeal	Devoor
Substantive Review: sample request _	appealNR decision
Reviewer's comments:	Through the minestalities and the
	saftqaire in nortaritismi artist
	Recom. / Criteria
	Discipline Datesee continuation sheet
A STATE OF THE STA	
2. Location	notionalitated who established delicated indeed.
3. Classification	
Category Ownership Status Present Use Public Acquisition Accessible	Ye. Form Propared By
4. Owner of Property Political State of Property	eg. State Historic Preservation
5. Location of Legal Description	A count are record prospers, and he somewholess because and
	verices -
6. Representation in Existing Surveys	State Materia Preservation Officer sugnition
has this property been determined eligible?	yes no .
7. Description	%3, Ciner
Condition Cneck one Check one	
excellentdeterioratedunalteredoriginal site	Photographs
fairunexposed	
escribe the present and original (If known) physical appearance	
summary paragraph	
completeness	
clarity	
alterations/integrity	deng
dates	***
boundary selection	

entinued on an attached sheet



Re: 161 West Main Street
Batesville Commercial Historic District

My property has been nominated to the National Register of Historic Places.

I understand the meaning of listing and that under the 1980 Amendments to the National Historic Preservation Act of 1966, as a private property owner, I have the right to concur in or object to the listing of my property in the National Register and I support and concur in the listing.

Sincerely,

Owner of Record

Mrs. J. E. McBride

November 10, 1981

RECEIVED

NOV 1 6 1901

Re 5 Box 324

AHPP

Balesville, art, 72501

Nov. 11, 1981

Mr. Wilson Stiles, State Historic Preservation Officer Lille Rock, Cutansas Dear Mr. Stiles:

Thank you for your letter of Nov6, 1981, regarding my property at 161 w. Main Street, Believille, list. which is being Considered for listing in the National Register of Historic Places,

The temination of the Salesville Commercial Historica Destrict for listing in the Mational Register of Historica Places. I am not familiar with the procedure of this organishment but I would like to know more about it. I have always thought that buildings, such as the one I our, should receive more recognition and be preserved for posterity:

at 16/20. main has a Colorful history, howing been built by early Jewish Settless in Batesuille and was one of the first Banks — Or maybe was the

Sirst Bank - in Solesville, in The 1800's, & hove not been able to learn The date of the Construction. However, I think it is the most outstanding building in that part of town and the most beautiful. Elso, perhaps, the most Sturdily Constructed Building in That part of town. Outside, it is in very good Condition Inside, I have recently God it painted, but much of the original finish is still intact . However, it needs some restoration. and help in this Historia Preservation mis J. E. McBride



Re: 175 West Main Street
Batesville Commercial Historic District

My property has been nominated to the National Register of Historic Places.

I understand the meaning of listing and that under the 1980 Amendments to the National Historic Preservation Act of 1966, as a private property owner, I have the right to concur in or object to the listing of my property in the National Register and I support and concur in the listing.

Sincerely,

Owner of Record

Date

11-17-81



Re: 189 West Main Street Batesville Commercial Historic District

My property has been nominated to the National Register of Historic Places.

I understand the meaning of listing and that under the 1980 Amendments to the National Historic Preservation Act of 1966, as a private property owner, I have the right to concur in or object to the listing of my property in the National Register and I support and concur in the listing.

Sincerely,

Owner of Record



RECEIVED NUV 3 0 1981 AHPP

215 WEST EIGHTEENTH ST • KANSAS CITY, MISSOURI 64108 • PHONE (816) 474-3050

November 25, 1981

ADDRESS REPLY TO: DISTRICT OFFICE 1010 WEST SUNSHINE STREET SUITE 104 SPRINGFIELD, MISSOURI 65807

Mr. Wilson Stiles State Historic Preservation Officer Suite 500, Continental Building Markham and Main Little Rock, AR 72201

Dear Mr. Stiles:

This is to acknowledge receipt of your letter in reference to the Commonwealth Theatre located at 115 W. Main Street, Batesville, Arkansas, dated November 6, 1981.

You have inquired as to our comments onwhether our property should be nominated to the National Register on December 8, 1981.

Mr. Stiles, we have reviewed the matter, and in the past we have had some experience with other theatres being listed in the National Register. We feel that the disadvantages of such a listing out weigh the advantages, and therefore we wish to go on record as not concurring with the listing of the property in the National Register. We appreciate your interest however, in the property.

Best Regards

Danny Smart

District Manager

DS/dsh

cc: Darrell Manes
Dave Krause



Re: 155 West Main Street
Batesville Commercial Historic District

My property has been nominated to the National Register of Historic Places.

I understand the meaning of listing and that under the 1980 Amendments to the National Historic Preservation Act of 1966, as a private property owner, I have the right to concur in or object to the listing of my property in the National Register and I support and concur in the listing.

Mrs. Mayme C. Barnett

By W. J. Ketztr., her

Patharine R. Barnett

Date

Date



Re: 151 West Main Street
Batesville Commercial Historic District

My property has been nominated to the National Register of Historic Places.

I understand the meaning of listing and that under the 1980 Amendments to the National Historic Preservation Act of 1966, as a private property owner, I have the right to concur in or object to the listing of my property in the National Register and I support and concur in the listing.

Estate of C.W. Barnett

By - D. R. Barnett

T. N. Barnett

Dec. 2, 1981

Owner of Record



ANSAS HISTORIC PRESERVATION PROGRAM

Suite 500, Continental Building · Markham and Main · Little Rock, Arkansas 72201

UEC 8 130,
AMOD
Phone: (50)

Phone: (501) 371-2763

Re: 151 North Central Avenue

Batesville Commercial Historic District

My property has been nominated to the National Register of Historic Places.

I understand the meaning of listing and that under the 1980 Amendments to the National Historic Preservation Act of 1966, as a private property owner, I have the right to concur in or object to the listing of my property in the National Register and I support and concur in the listing.

Sincerely,

Owner of Record

First Church of Christ, Scientist P. O. Box 2696 Batesville, AR 72501

December 7, 1981

Date

Charlette B Grace (Clerk)



NOV 10 1301

AHPP

Re: 141 West Main Street
Batesville Commercial Historic District

My property has been nominated to the National Register of Historic Places.

I understand the meaning of listing and that under the 1980 Amendments to the National Historic Preservation Act of 1966, as a private property owner, I have the right to concur in or object to the listing of my property in the National Register and I support and concur in the listing.

Sincerely,

Owner of Record



Phone: (501) 371-2763 **RECEIVED** NOV 1 () 1301

AHPP

Re: 100-114 East Main Street
Batesville Commercial Historic District

My property has been nominated to the National Register of Historic Places.

I understand the meaning of listing and that under the 1980 Amendments to the National Historic Preservation Act of 1966, as a private property owner, I have the right to concur in or object to the listing of my property in the National Register and I support and concur in the listing.

Mobley Shr. G. By Freeman K. Hobley

MOBLEY LUMBER Co. 9.10v, 1981

Owner of Record

We approve of this action and one pleased To Cooperate, Theemen Hobbey



Re: 132-134-136 West Main Street

Batesville Commercial Historic District

My property has been nominated to the National Register of Historic Places.

I understand the meaning of listing and that under the 1980 Amendments to the National Historic Preservation Act of 1966, as a private property owner, I have the right to concur in or object to the listing of my property in the National Register and I support and concur in the listing.

Sincerely,

Owner of Record

Date

11-9-81



Re: 109 East Main Street Batesville Commercial Historic District

My property has been nominated to the National Register of Historic Places.

I understand the meaning of listing and that under the 1980 Amendments to the National Historic Preservation Act of 1966, as a private property owner, I have the right to concur in or object to the listing of my property in the National Register and I support and concur in the listing.

Sincerely,

Owner of Record



August 30, 1982

Carol D. Shull Chief of Registration United States Department of the Interior National Park Service 440 "G" Street, N. W. Washington, D. C. 20240

> Re: Batesville Commercial Historic District, Batesville, Independence County

Phone: (501) 371-2763

Dear Carol:

We are enclosing for your review the nomination for the Batesville Commercial Historic District, Batesville, Arkansas. The Arkansas Historic Preservation Program has complied with all applicable nominating procedures and notification requirements in the nomination process.

Thank you for your consideration in this matter.

Sincerely,

Wilson Stiles

State Historic Preservation Officer

WS/AJ/ss

Enclosure/s






The Department of **Arkansas**

January 4, 2005

Carol D. Shull Chief of Registration United States Department of the Interior National Register of Historic Places National Park Service 8th Floor 1201 Eye Street, NW Washington, D.C. 20005



Mike Huckabee, Governor Cathie Matthews, Director

Arkansas Arts Council

Arkansas Natural Heritage Commission

Historic Arkansas Museum

Delta Cultural Center

Old State House Museum

RE: District Resurvey—Batesville Commercial Historic District; Batesville, Independence County

Dear Carol,

We request that the above-referenced District be amended to take into account the contributing/non-contributing resources within the district boundaries as a result of the resurvey that took place in 2004. The Arkansas Historic Preservation Program has complied with all applicable nominating procedures and notification requirements in the nomination process.

If you need further information, please call Ralph S. Wilcox of my staff at (501) 324-9787.

Thank you for your consideration in this matter.

Sincerely,

Cathie Machen

Cathie Matthews State Historic Preservation Officer

CM:si

Enclosure

Arkansas Historic Preservation Program

> 1500 Tower Building 323 Center Street Little Rock, AR 72201 (501)324-9880 fax: (501)324-9184

e-mail: info@arkansaspreservation.org website:

tdd: (501)324-9811

www.arkansaspreservation.org

An Equal Opportunity Employer









April 6, 2016

RECEIVED 2280

APR 2 2 2016

Nat. Register of Historic Places National Park Service

Asa Hutchinson Governor

> Stacy Hurst Director

Arkansas Arts Council

Arkansas Natural Heritage Commission

Delta Cultural Center

Historic Arkansas Museum

Mosaic Templars Cultural Center

Old State House Museum

J. Paul Loether, Deputy Keeper and Chief
National Register and National Historic Landmark Programs
National Register of Historic Places
1201 Eye St. NW, 8th Fl.
Washington D.C. 20005

RE: Batesville Commercial Historic District Additional Documentation – Batesville, Independence County, Arkansas

Dear Mr. Loether:

We are enclosing for your review the above-referenced nomination. The enclosed disk contains the true and correct copy of the nomination for the Batesville Commercial Historic District Additional Documentation to the National Register of Historic Places. The Arkansas Historic Preservation Program has complied with all applicable nominating procedures and notification requirements in the nomination process.

If you need further information, please call Ralph S. Wilcox of my staff at (501) 324-9787. Thank you for your cooperation in this matter.







323 Center Street, Suite 1500 Little Rock, AR 72201

> (501) 324-9880 fax: (501) 324-9184 tdd: 711

> > e-mail:

info@arkansaspreservation.org website:

www.arkansaspreservation.com

An Equal Opportunity Employer

Stacy Hurst

Sincerely

State Historic Preservation Officer

SH:rsw

Enclosure

UNITED STATES DEPARTMENT OF THE INTERIOR NATIONAL PARK SERVICE

NATIONAL REGISTER OF HISTORIC PLACES EVALUATION/RETURN SHEET

Requested Action:	Additional Documentation	
Property Name:	Batesville Commercial Historic District	
Multiple Name:		
State & County:	ARKANSAS, Independence	
Date Rece 5/5/201		
Reference number:	AD82000834	
Nominator:	State	
Reason For Review	Y	
X Accept	Return Reject 6/13/2017 Date	
Abstract/Summary Comments:	Changes status of what once was identified as a single building, but removal of a slipcover indicateds it was actually 2. Now 187 and 198 Main Street are considered contributing.	
Recommendation/ Criteria	Accept AD	
Reviewer Jim Ga	bbert Discipline Historian	
Telephone (202)3	54-2275 Date	
DOCUMENTATION	: see attached comments : No see attached SLR : No	
If a nomination is re	turned to the nomination authority, the nomination is no longer under consideration by the	

National Park Service.



April 26, 2017



Asa Hutchinson Governor

> Stacy Hurst Director

Arkansas Arts Council

Arkansas Natural Heritage Commission

Arkansas State Archives

Delta Cultural Center

Historic Arkansas Museum

Mosaic Templars Cultural Center

Old State House Museum

J. Paul Loether, Deputy Keeper and Chief National Register and National Historic Landmark Programs National Register of Historic Places 1201 Eye St. NW, 8th Fl. Washington D.C. 20005

RE: Batesville Commercial Historic District Additional Documentation – Batesville, Independence County, Arkansas

Dear Mr. Loether:

We are enclosing for your review the above-referenced nomination. The enclosed disk contains the true and correct copy of the nomination for the Batesville Commercial Historic District Additional Documentation to the National Register of Historic Places. The Arkansas Historic Preservation Program has complied with all applicable nominating procedures and notification requirements in the nomination process.

If you need further information, please call Ralph S. Wilcox of my staff at (501) 324-9787. Thank you for your cooperation in this matter.

ARKANSAS HISTORIC PRESERVATION PROGRAM



1100 North Street Little Rock, AR 72201

(501) 324-9880 fax: (501) 324-9184 tdd: 711

e-mail:

info@arkansaspreservation.org website;

www.arkansaspreservation.com

An Equal Opportunity Employer

Stacy Hurst

Sincerely

State Historic Preservation Officer

SH:rsw

Enclosure