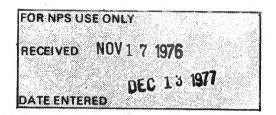


UNITED STATES DEPARTMENT OF THE INTERIOR NATIONAL PARK SERVICE

NATIONAL REGISTER OF HISTORIC PLACES PROPERTY PHOTOGRAPH FORM



SEE INSTRUCTIONS IN HOW TO COMPLETE NATIONAL REGISTER FORMS TYPE ALL ENTRIES ENCLOSE WITH PHOTOGRAPH

Ļ	NAME
	HISTORIC

South Branch Historic District

AND/OR COMMON



LOCATION

CITY. TOWN Hillsborough Township ____VICINITY OF

COUNTY Somerset

STATE New Jersey

PHOTO REFERENCE

PHOTO CREDIT Terry Karschner

DATE OF PHOTO April 1976

NEGATIVE FILED AT Historic Sites Section, Trenton NJ

IDENTIFICATION

DESCRIBE VIEW, DIRECTION, ETC. IF DISTRICT, GIVE BUILDING NAME & STREET View looking southeast from River Road Houses #14-15



UNITED STATES DEPARTMENT OF THE INTERIOR

NATIONAL REGISTER OF HISTORIC PLACES PROPERTY PHOTOGRAPH FORM

FOR NI	's us	E ON	LY			543 A
ter ingi	<u></u>					
RECEIN		V1 '	7 197	6		
RECEIN	ED.		1 101	•		
				1	3 197	7
DATE	NTER	ED	Bk	1 3	9 191	


SEE INSTRUCTIONS IN HOW TO COMPLETE NATIONAL REGISTER FORMS TYPE ALL ENTRIES ENCLOSE WITH PHOTOGRAPH

1	NAME HISTORIC	South Branch	Historic District	ASET COUSTY	
	AND/OR COMMON	76			
2	LOCATIO	N			
	CITY, TOWN	llsborough Townsh	VICINITY OF	COUNTY	state New Jersey
3		EFERENCE rry Karschner	" PROPERTY OF	DATE OF PHOTO APT	ril 1976
	NEGATIVE FILED AT	Historic Sites S	Section, Trenton NJ		
	Street scene	ECTION, ETC. IF DISTRICT, GIV taken front the w	VE BUILDING NAME & STREET vest side of River I Temple Farmhouse, H		рното NO. 2 Se)



> UNITED STATES DEPARTMENT OF THE INTERIOR NATIONAL PARK SERVICE

NATIONAL REGISTER OF HISTORIC PLACES PROPERTY PHOTOGRAPH FORM



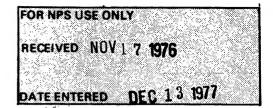
SEE INSTRUCTIONS IN HOW TO COMPLETE NATIONAL REGISTER FORMS TYPE ALL ENTRIES -- ENCLOSE WITH PHOTOGRAPH

1 NAME			
HISTORIC South Branch Historic District		2 ×	
AND/OR COMMON			
2 LOCATION			
CITY, TOWN Hillsborough TownshipVICINITY OF	COUNTY	state et New Jersey	
3 PHOTO REFERENCE			
PHOTO CREDIT Terry Karschner	DATE OF PHOTO	April 1976	
NEGATIVE FILED AT Historic Sites Section, Trenton NJ			
4 IDENTIFICATION			
DESCRIBE VIEW, DIRECTION, ETC. IF DISTRICT, GIVE BUILDING NAME & STREET		PHOTO NO.	
view of Peter D. Vroom House (River Road) (#21)		3	
camera view NW			
		INT: 2983-75	



UNITED STATES DEPARTMENT OF THE INTERIOR NATIONAL PARK SERVICE

NATIONAL REGISTER OF HISTORIC PLACES PROPERTY PHOTOGRAPH FORM



SEE INSTRUCTIONS IN HOW TO COMPLETE NATIONAL REGISTER FORMS TYPE ALL ENTRIES -- ENCLOSE WITH PHOTOGRAPH

1	NAME

HISTORIC

South Branch Historic District

AND/OR COMMON

LOCATION

CITY, TOWN Hillsborough Township VICINITY OF

3 PHOTO REFERENCE

PHOTO CREDIT Terry Karschner

DATE OF PHOTO April 1976

Somerset

COUNTY

NEGATIVE FILED AT Historic, Sites Section, Trenton NJ

IDENTIFICATION

DESCRIBE VIEW, DIRECTION, ETC. IF DISTRICT, GIVE BUILDING NAME & STREET view of South Branch Dutch Reformed Church (River Road) (#9) camera view NE

INT: 2983-75

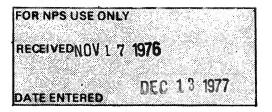
PHOTO NO.

STATE New Jersey



> UNITED STATES DEPARTMENT OF THE INTERIOR NATIONAL PARK SERVICE

NATIONAL REGISTER OF HISTORIC PLACES PROPERTY PHOTOGRAPH FORM



			MPLETE NATIONAL REGISTER FORM ENCLOSE WITH PHOTOGRAPH	15
1	NAME HISTORIC			
	AND/OR COM	MON	•	
2	LOCAT	TION		
	CITY, TOWN	Hillsborough TownshipVICINITY OF	COUNTY Somerset	sta № New Jersey
3	РНОТС	DREFERENCE	· · · · · · · · · · · · · · · · · · ·	
		Terry Karschner	DATE OF PHOTO April 10	76

NEGATIVE FILED AT Historic Sites Section, Trenton NJ

IDENTIFICATION

DESCRIBE VIEW, DIRECTION, ETC. IF DISTRICT, GIVE BUILDING NAME & STREET view of Lipka House (River Road) (#13)


camera view SE

PHOTO NO. 5



UNITED STATES DEPARTMENT OF THE INTERIOR NATIONAL PARK SERVICE

NATIONAL REGISTER OF HISTORIC PLACES PROPERTY PHOTOGRAPH FORM



SEE INSTRUCTIONS IN HOW TO COMPLETE NATIONAL REGISTER FORMS TYPE ALL ENTRIES -- ENCLOSE WITH PHOTOGRAPH

NAME

HISTORIC

South Branch Historic District

AND/OR COMMON


2 LOCATION CITY. TOWNVICINITY OF Hillsborough Township	COUNTY	state New Jersey
3 PHOTO REFERENCE PHOTO CREDIT Terry Karschner NEGATIVE FILED AT Historic Sites Section, Trenton NJ	DATE OF PHOTO	Apri1,1976
4 IDENTIFICATION DESCRIBE VIEW, DIRECTION, ETC. IF DISTRICT, GIVE BUILDING NAME & STREET view of Van Hoesen House (River Road) (#16) camera view SE	<u>, , , , , , , , , , , , , , , , , , , </u>	б рното NO.



1.5

UNITED STATES DEPARTMENT OF THE INTERIOR NATIONAL PARK SERVICE

NATIONAL REGISTER OF HISTORIC PLACES PROPERTY PHOTOGRAPH FORM



SEE INSTRUCTIONS IN HOW TO COMPLETE NATIONAL REGISTER FORMS TYPE ALL ENTRIES -- IENCLOSE WITH PHOTOGRAPH

1 NAME

HISTORIC South Branch Historic District

AND/OR COMMON

2 LOCATION

COUNTY

Somerset

STATE New Jersey

3 PHOTO REFERENCE

PHOTO CREDIT Terry Karschner

DATE OF PHOTO April 1976

NEGATIVE FILED AT Historic Sites Section, Trenton NJ

4 IDENTIFICATION

DESCRIBE VIEW, DIRECTION, ETC. IF DISTRICT, GIVE BUILDING NAME & STREET

view of Houses #24,25,26 camera view SW


INT: 2983-75

PHOTO NO.



UNITED STATES DEPARTMENT OF THE INTERIOR NATIONAL PARK SERVICE

NATIONAL REGISTER OF HISTORIC PLACES PROPERTY PHOTOGRAPH FORM



SEE INSTRUCTIONS IN HOW TO COMPLETE NATIONAL REGISTER FORMS TYPE ALL ENTRIES -- IENCLOSE WITH PHOTOGRAPH

1 NAME

HISTORIC South Branch Historic District

AND/OR (COMMO
----------	-------

2 LOCATION

CITY. TOWN Hillsborough Township

F

COUNTY

STATE New Jersey

PHOTO REFERENCE

PHOTO CREDIT Terry Karschner

DATE OF PHOTO April 1976

Somerset

NEGATIVE FILED AT Historic Sites Section, Trenton NJ

IDENTIFICATION

DESCRIBE VIEW, DIRECTION, ETC. IF DISTRICT, GIVE BUILDING NAME & STREET view of Houses #18-20 (River Road) camera view NW 8