
United States Department of the Interior National Park Service

National Register of Historic Places



Inventory—Nomination Form See instructions in *How to Complete National Register Forms*Type all entries—complete applicable sections

1. Nan	1 e				
historic Stur	geen-Gregg Hous	ie.			
and/or common	Hardin Place				· · · · · · · · · · · · · · · · · · ·
2. Loca	ation				11 V
street & number	U.S. Highwa y	r 60			not for publication
city, town Si	mpsenville	vicin	ity of		
state Ke	ntucky	code	county Shelby 2		code
3. Clas	sification	n			
Category district building(s) structure site object	Ownership public private both Public Acquisitio _na in process _na being conside	yes: rest	ied com progress educ ente ricted gove	culture mercial cational rtainment ernment strial	museum park private residence religious scientific transportation other:
	Charles E. and Route 1 Box 1	Vielet M. Stalker	•		
city, town	Finchville	vicin	nity of	state	Kentucky
5. Loca	ation of L	egal Desc	ription		
courthouse, regi	istry of deeds, etc.	Shelby County C	eurthouse		
street & number		Main Street			
city, town		Shelbyville		state	Kentucky
6. Rep	resentati	on in Exis	ting Surve	ys	
Kentucky His	steric Reseurce		as this property been d	etermined eligi	ible? yes _X_ no
date 1979			fede	ral <u>x</u> state	county loca
depository for s	urvey records K	entucky Heritage	Council		
city, town	rankfort			state K	entucky

7. Description

Condition excellent good fair	deteriorated ruins unexposed	Check one x unaltered altered	Check one X original s moved	ite date
rair	unexposed			

Describe the present and original (if known) physical appearance

Sturgeon-Gregg house is located on the north side of U.S. Highway 60 2 miles west of Simpsonville, Kentucky in Shelby County. Its driveway enters from U.S. 60 to the west of the house. Once the main residence for a large farm, Sturgeon-Gregg house is now surrounded by 55 acres.

Facing south is the symmetrically arranged main facade of three bays (Photo 1). The brick of the facade and the east and west flank of this section of the house is laid up in Flemish bond. Brickwork elswhere in the house and dependencies is common bond, five stretchers to one header. Brick for the house was burned east of the house. Pieces of brick can be found near the location. Brick in the older section of the house is slightly darker and where the two sections are joined the alignment of the bricks is not even. The porch in the central bay is an addition. The second perch was a full length victorian design built by James and Vinette Gregg Hardin shortly after their marriage in the 1870's. (Photo 4 & 22). Shadows on the brick indicate that columns supported an original portico. Chimneys in the east and west side of the front bay are flush with the outside wall. The Greek Revival section has a fireplace in each room. (Photo 13 & 20). The west side of the Greek Revival section has a one-story gallery with a pent roof supported by four wood posts. (Photo 2) A full gallery along the ell's east side has four square wood columns supporting a full entablature (Photo 3). Both galleries are original and have a full ballustrade.

Three paned transom and four sidelights surmounted by a simple entablature form the main entry in the facade. Sidelights and transom have two layers of glass, clear and dark red. The main staircasein the entry hall has cherry railing, spindles, treads and newel post. A window in the north wall at the landing lights the entry for both floors (Photo 10 & 11). East and west parlors have beautiful centerpieces and The fresce is the work of German artist, August Knerr. His fresco (Pheto 14 - 17). signature and pencil sketches of the ceiling design were found on the wall of the west parlor when wallpaper was removed. Parlors have original "earred" woodwork, twelve inch basebeard, panels under windows and one inch poplar flooring. (Photo 12 & 18). Ceilings on the first floor of the Georgian Section are 10'9" and 11'6" on the second Comfort was obviously considered in the plan: 1. Ten exterior doors and transems over all deers en both floors catch the natural light and breezes. places in all rooms of the Greek Revival section heat the house in winter. A press in the dining room has original 20" wide peplar boards for shelves. quarter turn service stairs provided access to the back second floor chambers. north bay of the house is a simple four room brick: Two rooms on each floor. are 7'6", woodwork in plain and adze marks are visible on the original exterior door. This section of the house was heated by a fireplace in the north wall.

A quarried stone foundation 7' deep forms a cellar under the Greek Revival section. (Photo 6). The floor is stone and rooms are divided in the cellar to support the first floor rooms. A hallway under the west gallery has connecting doors into cellar rooms. An outside entrance was closed and entrance to the cellar is from a door in the floor of the west gallery. (Photo 28). The north bay has a brick foundation.

The slave quarters was built by Simpson Sturgeon(Photo 24). Originally the four reems had no connecting doors inside. Four doors in the facade, two up and two down and an outside staircase served as entrances. The addition of two interior doors

8. Significance

Period prehistoric 1400–1499 1500–1599 1600–1699 1700–1799 1800–1899 1900–	Areas of Significance—C archeology-prehistoric agriculture architecture art commerce communications		religion science sculpture social/ humanitarian theater transportation other (specify)
Specific dates	1822 & 1840	Builder/Architect Simpson Sturgeon - Will	Liam Gregg

Statement of Significance (in one paragraph)

Sturgeon-Gregg house is significant in being a relatively unchanged example of the surviving Greek Revival Sountry house built as an addition to a early vernacular farmhouse. The residence is a handsome two story three bay brick. The condition of the house and three surviving dependencies bespeaks the quality of construction. The house is very much intact and has retained both its fine interior and exterior details. Handsome weedwork, frescoed ceilings and centerpieces remain intact throughout the house. A fine two story gallery runs along the east side of the ell and has a full entablature supported by large square columns. Stonework includes lintels over windows in the Greek Revival section, one piece hallowed copings to fit the chimney stacks and a brush hammered foundation. The house has served continuously as the residence for a farm, 1500 acres in 1870, new 55 racres.

James Kemp received a land grant of 9750 acres in Jefferson County, Virginia on December 2, 1785. James Kemp's agents, Charles Lynch and John Blanton, sold 230 acres to Simpson Sturgeon for \$3.00 per acre in 1804. Simpson Sturgeon built first a log cabin (Photo 25) and before his death in 1822 he built the brick house that is the north bay of the Sturgeon-Gregg house. (Photo 21).

Lynch and Blanton sold 208 acres for five shillings from the Kemp tract to David Gregg, April 18, 1803. David Gregg was the great grandfather of President Harry S. Truman.

Simpson Sturgeon died March 30, 1822 and was buried in the Long Run Baptist Church Cemetary. When his lands were divided his widow, Pelina (Pelly) Sturgeon received 65 acres including the mantion (sic) house and other buildings as her dower, June 14, 1822.

William Gregg, son of David, purchased the 208 acres and slaves from his father's heirs in 1837. The same year he purchased the dower land of Polina Sturgeon (Logan). William Gregg built the Greek Revival section of the house about 1840. The Gregg slaves built the present Leng Run Baptist Church in 1845 (Photo 29). William Gregg was a very successful farmer. He acquired land to a total of 1500 acres by 1870. The agricultural census of 1850 shows he owned: 16 herses; 60 mules and asses; 8 milch cows; 41 other cattle; 140 sheep; 90 swine; 800 bushels of wheat; 3000 bushels of corn; 1080 bushels of eats; 1200 pounds of wool; 50 bushels of peas and beans; 40 bushels of irish potatoes; 40 bushels of sweet potatoes; 300 pounds of butter; 50 pounds of cheese; 50 tons of hay and that he owned 750 acres of land valued at \$20,000. The slave census for the same year shows he had 17 slaves: seven females and ten males. William Gregg was guardian of his younger sister, Harriet Lousia. A marriage bond, January 9, 1838 signed by William gives consent for her to marry Selemon Young. Solomon and Harriet Lousia Young moved to Missouri. Their daughter, Martha Ellen, was the mother of President Harry S. Truman.

Vinette Gregg Hardin inherited the house from her father, William, in 1870. The house has decended in the family; the present owners and their sons are the sixth and seventh generations of the Sturgeon-Gregg-Hardin families to occupy the Sturgeon-Gregg house. The house has had only seven ewners.

9. Major Bi	ibliographica	I Reference	S	
Marriage record -	Shelby County Court Ken	ntucky Records	-	
Conversations wit	un Baptist Church - : h Ann Hardin, daught	Southern Baptist Semer of Vinette Greek	in <mark>ary -</mark> L Hardin and	euisville, Ky. grandaughter of Willia phetegraphs.
		years of age in 196	8 Family	photographs.
10. Geogra	phical Data			
Acreage of nominated proquadrangle name \underline{Fishe} UMT References			Quadrangle	scale1:24000
A 1 6 3 9 7 4 Zone Easting	0 4 ₁ 2 3 ₁ 4 4 ₁ 3 ₁ 0 Northing	B Zone Easti	ng	Northing
C		P		
9.5 acres surrounding	g the house and including from the surrounding	ng six outbuildings. Oi	n three side:	eon-Gregg House includes s, a wire fence separates borders U.S. 60 for 540
List all states and cou	nties for properties over	lapping state or county	boundaries	
state	code	county		code
state	code	county		code
11. Form P	repared By			
	erris Stalker			
organization		date Au	gust 24, 19	984
street & number Reute	1 Box 175	telephor	ne 502 - '	722-5674
city or town Finch	rille,	state	Kentucky	40022
12. State H	listoric Pres	ervation Off	icer Ce	ertification
The evaluated significance	e of this property within the	state is:		
nation	al state	X local		
665), I hereby nominate th	listoric Preservation Officer is property for inclusion in t nd procedures set forth by t	he National Register and ce		
	n Officer signature Courtor, Kentucky Heritage ric Preservation Office		date	October 12, 1984
For NPS use only I hereby certify that		he National Register Intered in the Sational Register	• 10 1 2 1 2 1 2 1 2 1 2 1 2 1 2 1 2 1 2	11-29-84
Keeper of the Nationa			date	
ALL COMMITTED IN				

Continuation sheet

United States Department of the Interior National Park Service

National Register of Historic Places Inventory—Nomination Form

Shelby County, Kentucky Sturgeon-Gregg House

Item number 7

Far NPS use only received NOV 29 Ed4

Page 2

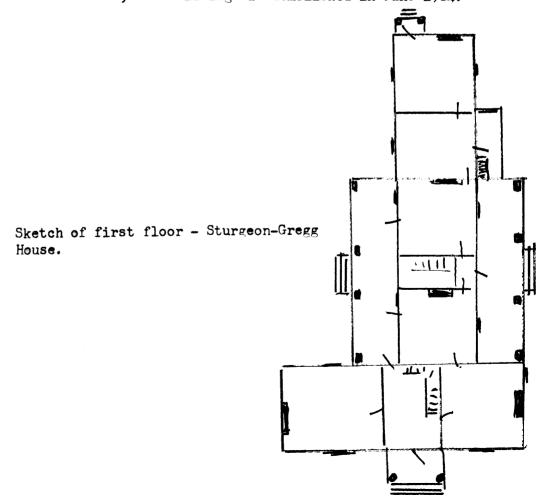
and staircase connect the rooms. A bedroom, bath and kitchen are an addition. Care was taken to match brick color and size, roofline and trim to correlate with the existing building. (Photo 8).

The brick smokehouse is original, built by William Gregg. Brick was laid with diamond patterned vents in the front, north and south sides (Photo 7).

The root cellar is an arch cellar. The cold room has a stone floor and straight 5' walls. The room is covered by a brick arch and brick vent. The steps are stone, one stone for each tred. The steps are protected by a clapboard building. (Photo 9).

Carriage house steps and part of a wall are south of the house. A brick path from the back door of the north bay leads to a stone step that was the location of a seperate kitchen. A brick grainery over an icehouse was torn down. The pit of the ice house is now a cisteern under a garage.

A school attended by members of the family was built on the south side of Midland Trail (now U.S. 60). Photo 27. The building was used as a garage in recent years. No longer part of the farm where the house stands, the building was demolished in June 1984.

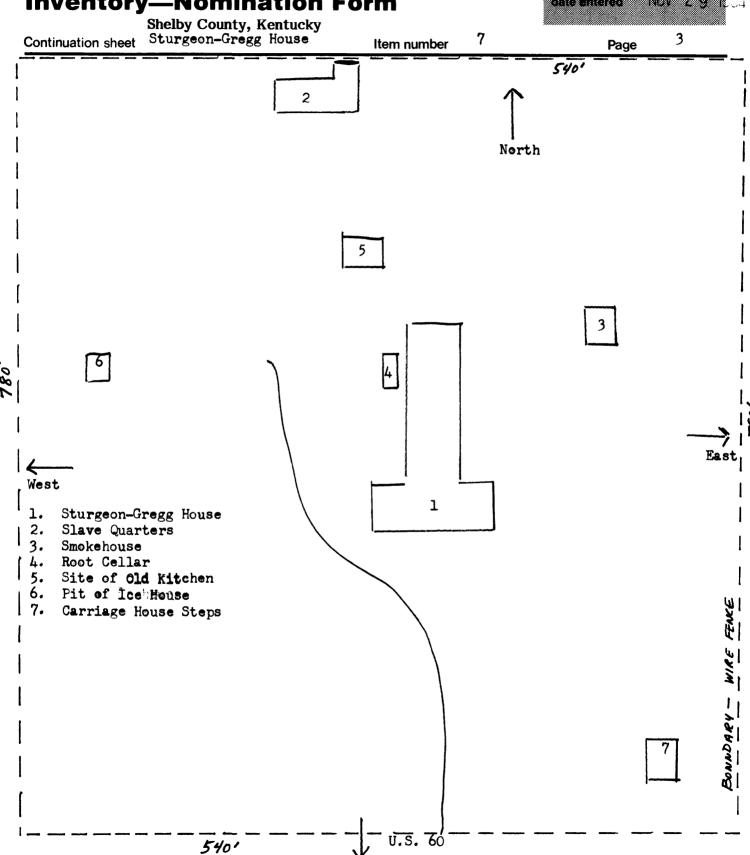


United States Department of the Interior

National Park Service

National Register of Historic Places Inventory—Nomination Form

For NPS use only received NUV 29 i date entered



South