
UNITED STATES DEPARTMENT OF THE INTERIOR NATIONAL PARK SERVICE

NATIONAL REGISTER OF HISTORIC PLACES INVENTORY -- NOMINATION FORM



Russian Orthodox Church Buildings and Sites in Alaska

CONTINUATION SHEET	ITEM NUMBER	7	PAGE 8 of 53


QUAD: Afognak South

- 1. Nativity of Holy Theotokos Church (AHRS SITE NO. AFG-080)
- 2. LOCATION
 - a. NA
 - b. Afognak
 - c. NA
 - d. Alaska
 - e. 02
 - f. Kodiak Alan
 - g. 150
- 3. AHRS: April 10, 1979
- 4. FAIR
- 5. UNALTERED
- 6. ORIGINAL SITE

This is an enduring shell of a classic small R. O. church structure that served for decades as the chapel for an isolated community. The main space of the church is contained in a rectangular structure measuring 38'3" in depth and 26'8" in width, surmounted by a medium gable roof. An octagonal tent-shaped cupola, approximately 7.5' in diameter, 5' to a side, rises perpendicularly from the interior ceiling through the 4/5th eastward segment of the roof ridge. This is capped by a traditional cross rising perpendicularly from the peak of the octoid to become the high cross of the church.

A rear shed extension to the altar end of the building extends the shape of the building and roof line at a slightly reduced scale. The entry end of the building features a rectangular bell tower, 11'10" in width, 12' in depth, rising to a height of approximately 33', 3' higher than the central church rectangular building, and surmounted at its center point by a cross which rises upward to a point second only to the peak of the cross at the cupola's peak. While the bell tower base serves also as an entryway and airlock, there is an additional entryway before the passage through the bell tower, providing an additional wind break. This reflects again the basic rectangular structure with medium gable roof, on UNITED STATES DEPARTMENT OF THE INTERIOR NATIONAL PARK SERVICE

NATIONAL REGISTER OF HISTORIC PLACES **INVENTORY -- NOMINATION FORM**



Russian Orthodox Church Buildings and Sites in Alaska

CONTINUATION SHEET	ITEM NUMBER	7	PAGE 9 of 53
--------------------	-------------	---	--------------

line with and on a scale still more reduced from that of the rear (east) end structure, measuring 11'10" in width and 6'11" in depth. (I. Philemenof, Undated floor plan; Kreta/Merculief, Photos).

This is chronologically the third of three R. O. churches in this community, and stands on property of the R. O. Church. The earliest church, of undocumented date, was built at the site of the old Aleut cemetery. The second church building, constructed sometime late in the 19th century, near the present church site, was, by local tradition, smaller than the present structure, and relatively unadorned, so far as external design is concerned. The present building was begun in 1901, completed in 1905. A tidal wave generated by the 1964 Alaskan earthquake washed out most of the community, but the church was unharmed. The community moved to Port Lions and the church building remains in its original location, presently unused, on property belonging to the Orthodox Church. (Wallace, 1974, 31).

The building was constructed of logs, and remains basically sound. At some later date the entire external vertical area of the building was covered by siding. The siding is of an archaic modified novelty variety, with no rabbet edge, tapered along both upper and lower edges of each siding board, probably planed off from common lumber. The building's site is at high water mark on the ocean's edge, and the ocean is washing up and under the wooden pilings which form the building's foundations. The owners believe that the adjacent settlement will be reactivated, and the building, which is still basically sound, will be moved further back from the ocean's edge, but on the same parcel of land, and returned to full use. (Kreta, Notes).

> QUAD: Bethel

- 1. St. Jacob's Church (AHRS SITE NO. BTH-009)
- 2. LOCATION
 - а. NA
 - b. Napaskiak_
 - с. NA
 - d. Alaska
 - e. 02
 - Bethel Dr. f.
 - 050 g.

NATIONAL REGISTER OF HISTORIC PLACES INVENTORY -- NOMINATION FORM

FOR HCRS L	JSE ONLY	
RECEIVED M	IAR 1 9 1980	
DATE ENTER	red un	64

ITEM NUMBER ⁷ PAGE 1 of 6

QUAD: AFOGNAK (A-3)

CONTINUATION SHEET

Nativity of Holy Theotokos Church, Afognak (AHRS SITE NO. AFG-080)

VERBAL BOUNDARY DESCRIPTION: Building is sited on U.S. survey map sheet 454a-d, enclosed. Sited on point of land jutting southeastward beyond general waterfront line on U.S. Department of the Interior, Bureau of Land Management, <u>Photographic Atlas of Alaskan Communities</u> (Anchorage, Alaska State Office, Bureau of Land Management, U.S. Department of the Interior, n.d.), "Afognak 1962".

QUAD: BETHEL (C-8)

St. Jacob's Church, Napaskiak, Alaska (AHRS SITE NO. BTH-009)

VERBAL BOUNDARY DESCRIPTION: Building is the largest man-built structure in the community, occupies the southernmost building site in the community, which is the entire south boundary of the graveyard, as sited on <u>Photographic Atlas</u>, "Napaskiak (<u>sic</u>) 1962". Sited also on "City of Napaskiak and Oscarville, Alaska," aerial photo map (Douglas, Alaska, State of Alaska, Department of Highways, 1972, 1973).

QUAD: COLD BAY

Holy Resurrection Church, Belkofski (AHRS SITE NO. XCB-020)

VERBAL BOUNDARY DESCRIPTION: Building is sited on U.S. Survey map sheet 758, enclosed.

QUAD: CORDOVA (C-5)

St. Michael the Archangel Church, Cordova (AHRS SITE NO. COR-021)

VERBAL BOUNDARY DESCRIPTION: Building is the first structure on the east side of an untitled north-south road running south from Chase Avenue, parallel to and 200 feet west of LeFever Street, as sited on U.S. Survey map sheet 656, enclosed. Also sited on BLM <u>Photographic</u> <u>Atlas</u>, "Cordova, 1963" and, on State of Alaska, "City of Cordova, Alaska," aerial photo map, (1972). Form No. 10-300a (Kev. 10-74)

UNITED STATES DEPARTMENT OF THE INTERIC)R
NATIONAL PARK SERVICE	

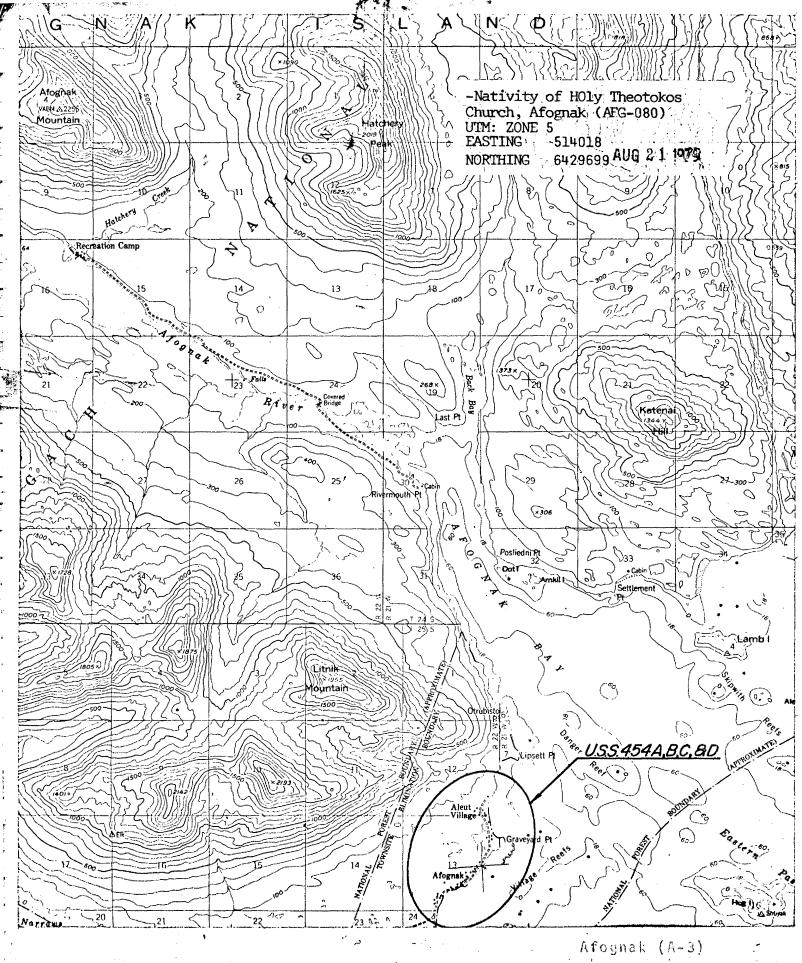
NATIONAL REGISTER OF HISTORIC PLACES INVENTORY -- NOMINATION FORM

FOR NPS US	SE ONLY		
RECEIVED	AUG 21	1979	•

DATE ENTERED JUN 6 1980

Orthodox Russian Church Buildings and Sites in Alaska

ITEN	NUMBER 10 PAGE 1 of 15
QUADRANGLE NAME: Afognak (A-3)	
LOCATION: Afognak	
	Nativity of Holy Theotokos Church
(AHRS SITE NO. AFG-080)	
QUADRANGLE SCALE: 1: 63, 360	
UTM REFERENCE:	
ZONE: <u>0</u> <u>5</u>	
EASTING: <u>514018</u>	
NORTHING: <u>6 4 2 9 6 9 9</u>	
QUADRANGLE NAME: Bethel (C-8)	
LOCATION: Napaskiak	
NAME OF PROPERTY AND AHRS NUMBER:	St. Jacob's Church (AHRS SITE NO. BTH-009)
QUADRANGLE SCALE: 1: 63, 360	
UTM REFERENCE:	
ZONE: <u>0</u> <u>4</u>	
EASTING: <u>3 4 9 2 1 4</u>	
NORTHING: <u>6 7 3 3 2 6 8</u>	



Afognak

. _ ·

U.S.S.454a-d