

Form No. 10-301a (Pev. 10-7'+)

> UNITED STATES DEPARTMENT OF THE INTERIOR NATIONAL PARK SERVICE

NATIONAL REGISTER OF HISTORIC PLACES **PROPERTY PHOTOGRAPH FORM**

FOR NPS USE O	NLY
RECEIVED JUL	1 7 1975
DATE ENTERED	AUG 1 1 1975

SEE INSTRUCTIONS IN HOW TO COMPLETE NATIONAL REGISTER FORMS TYPE ALL ENTRIES **ENCLOSE WITH PHOTOGRAPH**

HISTORIC Union Station			
Unio	n Station		
AND/OR COMMON			
LOCATION			
CITY, TOWN	VICINITY OF	COUNTY	STATE
	VICINITY OF		
Louisville		COUNTY Jefferson	
			state Kentucky

Preservation Alliance, 712 West Main Street, Louisville NEGATIVE FILED AT

IDENTIFICATION

DESCRIBE VIEW, DIRECTION, ETC. IF DISTRICT, GIVE BUILDING NAME & STREET

рното NO. 1 🗹 / North (Broadway) facade, looking south, showing clock tower, entrance canopy with

cast-iron supports. Baggage depot shows at right edge of photo.



Form No. 10-301a (Pev. 10-7')

UNITED STATES DEPARTMENT OF THE INTERIOR NATIONAL PARK SERVICE

NATIONAL REGISTER OF HISTORIC PLACES PROPERTY PHOTOGRAPH FORM

FOR NPS USE O	NLY			
RECEIVED JUL	171	975		
DATE ENTERED	AUG	11	1975	

SEE INSTRUCTIONS IN HOW TO COMPLETE NATIONAL REGISTER FORMS TYPE ALL ENTRIES ENCLOSE WITH PHOTOGRAPH

1 NAME			
HISTORIC			
Union Station			
LOCATION			
CITY. TOWN Louisville	VICINITY OF	county Jefferson	state Kentucky
PHOTO REFERENCE		······································	enný postac číředa Venna – – – – – – – – – – – – – – – – – –
PHOTO CREDIT John J. Cullinane		DATE OF PHOTO	March 1975
NEGATIVE FILED AT Dreservation All	iance 712 West M	ain Street Louisville	

1	ID	EN	TIFI	CA	TI	ON
3.						

DESCRIBE VIEW, DIRECTION, ETC. IF DISTRICT, GIVE BUILDING NAME & STREET

PHOTO NO.

South facade, looking north, showing tracks and rear shed with cast-iron supports.



Form No. 10-301a (Pev. 10-7-)

> UNITED STATES DEPARTMENT OF THE INTERIOR NATIONAL PARK SERVICE

NATIONAL REGISTER OF HISTORIC PLACES PROPERTY PHOTOGRAPH FORM

FOR NPS USE ONL	7 1975	
DATE ENTERED	allG 1 1 1975	

SEE INSTRUCTIONS IN HOW TO COMPLETE NATIONAL REGISTER FORMS TYPE ALL ENTRIES ENCLOSE WITH PHOTOGRAPH


HISTORIC			
	Union Station		
AND/OR COMMON			
LOCATION	N		
CITY, TOWN	VICINITY OF	COUNTY	STATE
Louisville		Jefferson	Kentucky

IDENTIFICATION

DESCRIBE VIEW, DIRECTION, ETC. IF DISTRICT, GIVE BUILDING NAME & STREET

PHOTO NO.

North (Broadway) facade looking southeast with baggage depot and coachyard in right foreground. (L & N Office Building at left.)



Form No. 10-301a (Pev. 10-7%)

> UNITED STATES DEPARTMENT OF THE INTERIOR NATIONAL PARK SERVICE

NATIONAL REGISTER OF HISTORIC PLACES PROPERTY PHOTOGRAPH FORM

FOR NPS USE O	NLY
RECEIVED	1 7 1975
DATE ENTERED	aug. 1 1 1975

SEE INSTRUCTIONS IN HOW TO COMPLETE NATIONAL REGISTER FORMS TYPE ALL ENTRIES ENCLOSE WITH PHOTOGRAPH

1 NAME

HISTORIC

Union Station

AND/OR COMMON

2 LOCATION			
CITY, TOWN	VICINITY OF	COUNTY	STATE
Louisville		Jefferson	Kentucky
3 PHOTO REFERENCE			
PHOTO CREDIT John J. Cullinane		DATE OF PHOTO	April 1973


NEGATIVE FILED AT Preservation Alliance, 712 West Main Street, Louisville

IDENTIFICATION

DESCRIBE VIEW, DIRECTION, ETC. IF DISTRICT, GIVE BUILDING NAME & STREET

South facade of building showing trainshed with clerestory windows, demolished in 1973. Shed ran southward from Union Station, 200 feet over the tracks.

PHOTO NO.



Form No. 10-301a (Pev. 10-7.)

> UNITED STATES DEPARTMENT OF THE INTERIOR NATIONAL PARK SERVICE

NATIONAL REGISTER OF HISTORIC PLACES PROPERTY PHOTOGRAPH FORM

FOR NPS USE ONLY	
BUL 1 7 1975	
AUG 1 1 197	5
DATE ENTERED	

SEE INSTRUCTIONS IN HOW TO COMPLETE NATIONAL REGISTER FORMS TYPE ALL ENTRIES ENCLOSE WITH PHOTOGRAPH


_			LITO	2002 11111110100		
1	NAME					
	HISTORIC	Union Station				
	AND/OR COMM	AON				
2	LOCAT	ION				
	CITY, TOWN		VICINITY OF	COUNTY	STATE	
	Louisville			Jefferson	Kentucky	
3	РНОТО	REFERENCE				
	PHOTO CREDIT	John J. Cullinane		DATE OF PHOTO	March 1975	
	NEGATIVE FILE	DAT Preservation A	lliance, 712 West M	ain Street, Louisvil	le	

IDENTIFICATION

DESCRIBE VIEW, DIRECTION, ETC. IF DISTRICT, GIVE BUILDING NAME & STREET

Union Station interior, looking southward, showing one of the pair of art-glass "wheel" windows, vaulted roof with art-glass skylight, wrought-iron balconies at second-floor level, and mosaic tile floor.

PHOTO NO. 5 of /



Form No. 10-301a (Pev. 10-7 +)

> UNITED STATES DEPARTMENT OF THE INTERIOR NATIONAL PARK SERVICE

NATIONAL REGISTER OF HISTORIC PLACES PROPERTY PHOTOGRAPH FORM

FOR NPS USE ON	NLY
RECEIVED	. 1 7 1975
DATE ENTERED	AUG 1 1 1975

PHOTO NO

SEE INSTRUCTIONS IN HOW TO COMPLETE NATIONAL REGISTER FORMS TYPE ALL ENTRIES ENCLOSE WITH PHOTOGRAPH

1 NAME			
HISTORIC Union Station			
AND/OR COMMON		······································	
2 LOCATION			
CITY, TOWNVICINITY OFVICINITY OF	COUNTY Jefferson	state Kentucky	
3 PHOTO REFERENCE			
PHOTO CREDIT Public Relations Dept. L & N Railroad Company NEGATIVE FILED AT L & N Offices, Louisville	DATE OF PHOTO	с. 1923	

4 ID

IDENTIFICATION

DESCRIBE VIEW, DIRECTION, ETC. IF DISTRICT, GIVE BUILDING NAME & STREET

Aerial photograph, looking southeast, with Union Station in center, baggage depot and coachyard to right. The two flat-topped trainsheds still stand but the major shed directly behind the station and the small roof on the right of the photo have been demolished. (The 12-story L & N Office Building, erected about 1905, is in left center.)



Form No. 10-301a (Pev. 10-7'+)

> UNITED STATES DEPARTMENT OF THE INTERIOR NATIONAL PARK SERVICE

NATIONAL REGISTER OF HISTORIC PLACES PROPERTY PHOTOGRAPH FORM

FOR NPS USE ON		
RECEIVED JUL	1 7 1975	
DATE ENTERED	AUG 1 1 1975	

SEE INSTRUCTIONS IN HOW TO COMPLETE NATIONAL REGISTER FORMS TYPE ALL ENTRIES ENCLOSE WITH PHOTOGRAPH

1 NAME					
HISTORIC					
-	Union Station				
AND/OR COMMON					
2 LOCATION	N				
CITY, TOWN Louisville		VICINITY OF	COUNTY Jefferson	state Kentucky	
3 PHOTO RE	EFERENCE				
PHOTO CREDIT Caufield & Shook, Louisville DATE OF PHOTO 1973 From Falls of the Ohio Metropolitan Council of Governments, Metropolitan Preservation Plan.					
	•	-	elopment Agency, 5th	h & Market Streets,	
4 IDENTIFIC	Louisville, Ken	tučky	· ·		
		, GIVE BUILDING NAME & STRE	ET	рното NO. 7 🛒 7	

View from the northeast (before demolition of main train shed at left).