National Register of Historic Places Inventory—Nomination Form

For NPS use only
received 0CT 1 6 1986
date entered

See instructions in *How to Complete National Register Forms*Type all entries—complete applicable sections

1. Na	me			
nistoric	Kanawha Hotel			
and or comm	non			
2. Lo	cation			
street & num	nber 111 Court S	treet		not for publication
city, town	Elizabeth	vicinity of		
state We	st Virginia	code 54 cour	ty Wirt	code 105
3. Cla	assification			
Category district building structur site object		yes: restricted	entertainment government	museum park X private residence religious scientific transportation other:
	vner of Prop	 		
street & num			treet)	
city, town	Elizabeth	vicinity of	state	WV 26143
	cation of Le	gal Descrip	tion	
courthouse, street & num	registry of deeds, etc.	Wirt County, Wes	t Virginia, Court	house
city, town	Elizabeth		state	WV 26143
6. Re	presentatio	n in Existing	Surveys	
title N	/A	has this	property been determined e	eligibie?yes _X_ r
date			federal st	ate county loc
depository fo	or survey records			
-			state	

7. Description

Condition excellent	deteriorated	Check one unaitered	Check one _X_ original site		and the second
good _X_ fair	ruins unexposed	X altered	moved date N/A	<u> </u>	
ian	unexposed				

Describe the present and original (if known) physical appearance

The Kanawha Hotel stands at the foot of Court Street on city lot 1A overlooking the Little Kanawha River and the site of the Elizabeth town landing. The building's strategic location next to the river made it a 19th century focal point of activity as river travelers, traders, and later oil boom workers utilized its facilities. The nearby county courthouse also generated business as visitors or court personnel found the hotel a convenience for necessities such as lodging and meals.

The Kanawha Hotel is a log core, clapboard covered building which assumed its present appearance about 1870 with several frame additions. As a settlement period structure in the town of Elizabeth, it is of particular interest as the earliest known log building in the county. Logs which form the original multi-story pen are especially large and hondsomely hewn. The log portion of the structure is that block upon which the two frame additions were constructed in 1870. The log pen measures 46'8" x 26'; its log fabric was examined in several sections as removal of interior wall coverings in several spots was necessitated to address wiring and plumbing problems. Two additions, built in 1870 or shortly thereafter, are of frame construction, and the building itself is covered in clapboarding, thus hiding the large log crib at the time of the remodelings. A one-story side porch, and a 2-story front porch, were also constructed about 1870 and survive much as they were built.

The first floor of the hotel consists of a small lobby, a large dining room, two bedrooms, a bathroom, and an anteroom. Spaces of the second floor are divided among five bedrooms, a bathroom, and a hallway. The hotel's attic level is composed of two bedrooms. A stairway connects the separate floors. A front bedroom on the second floor is traditionally referred to as the "Judge's Room"; it has a built-in walnut corner cupboard containing legal books. The huge, square logs are visible in this room.

The first addition, measuring $13' \times 24'$, contains the kitchen and a stairway leading to two bedrooms on the second floor. The second addition, attached to the first, is one story in height, is a single undivided space, and measures $24' \times 12'6"$.


The roofing of the main block is standing seam metal.

Overall condition of the building is fair. Deterioration of the eaves is the result in part of moisture penetration. Wood siding evidences some deterioration, though undulation of the siding along the walls is somewhat typical of such surfaces that have log backing.

Outbuildings

A 19th cenetury well pavilion stands at the southeast corner of the hotel. The pypramidal roof is covered in metal and is carried by four wooden turned columns. The pavilion is a contributing resource.

National Register of Historic Places Inventory—Nomination Form



Continuation sheet

Kanawha Hotel

Item number

7

Page

2

The meter house northeast of the hotel is of later construction; it does not contribute to the significance of the nominated property.

Total Contributing Resources - 2

(hotel building and well pavilion)

Total Noncontributing Resources - 1

(meter house)

Breakdown of Contributing Resources

(hotel building is 1 contributing building) (well pavilion is 1 contributing structure)

8. Significance

Period	Areas of Significance—C	heck and justify below		
prehistoric 1400-1499 1500-1599 1600-1699 1700-1799 1800-1899 1900-	archeology-prehistoric	community planning conservation economics education	landscape architecture law literature military music philosophy X politics/government	e religion science sculpture _X social/ humanitarian theater transportation other (specify
		· ·		

Specific dates ca. 1800; ca. 1870 Builder/Architect Manlove Beauchamp

Statement of Significance (in one paragraph)

The Kanawha Hotel, the oldest building in Elizabeth, Wirt County, West Virginia, and possibly the oldest building in the county, was built circa 1800 by Manlove Beauchamp. The two-story, hand-hewn log structure located near the Little Kanawha River, served as an early center for those engaged in commerce in the area; it was the locally important hotel and social center. Early hotel record books indicate that guests included trappers, oil field workers, salesman, judges, circuit riders, and fox hunters. dining room served "family style" fare to hotel guests and local residents. From 1812 until the hotel ceased operations around 1918, one room was named the "Judge's Room" and was held in reserve for when the judge came to hold court. The arrival of the steamboat around 1843 brought an increase The bedrooms in shipping and tourist trade to the area and to the hotel. in the hotel were separated for privacy by hanging quilts from the rafters until the building was remodeled around 1870. The hotel remains in much the same layout as it did at that time. The building contains an important log core structure. Its evolution from settlement period residence/tavern to community hotel evidenced the making of a significant local lardmark of vernacular architecture.

The area along the Little Kanawha River was settled on Tomahawk Claims as early as 1784. The date of the first permanent settlement is 1796 when William Beauchamp settled on 1400 acres purchased from Thomas Dare in 1792. Surveys were tied to Tuckers Ripple on the Little Kanawha River, now the town of Elizabeth. The first deeds recorded in Wood County in April 1800 are to William's sons, Manlove and David, for tracts of 100 acres. (Wirt County was formed in 1848 from parts of Jackson and Wood Counties.)

Manlove Beauchamp built a log structure on his tract, near a landing on the Little Kanawha River, which was to become the Kanawha Hotel.


As a stimulus to the milling industry, and to provide a more convenient way of getting bread stuff, the Beauchamps made a wooden dam across the river at the northern end of what is now Court Street, and at the upper end of the old wharf. A structure to be used for milling purposes was built at the southern end of the dam. In it machinery was installed in such a way as to obtain the power created by the fall of the river water as it was diverted above the dam. With that power, the milling machinery was turned, and the stone burrs ground the corn into meal and the wheat into flour as the grains were passed through between them. There came a time when the Beauchamp mill ceased to be operated. Some records indicate it was destroyed by fire in 1822, while others indicate it was The dam was taken down to the bottom timbers, which were left in place. Some of those remaining timbers yet show when the water is drained off to an extremely low ebb. At some time in earlier days, a ferry was established across the river a short distance below the mill and landing under lovers leap.

9	Ma	ior	Bib	lioc	ira	phid	cal F	Refer	ence	25
•		., -			3			10.01	U 11 U 4	-

See Continuation Sheet

Acreage 0	ll	1 225 =	cro			
	r nominated prope e name <u>Eliza</u>	erty <u>1.225</u> a .beth, WV	cre		Quadrang	le scale 1:24,000
JT M Refer	ences					
1 7 Zone	4 65 9 69 Easting	4 ₁ 32 ₁ 3 7 ₁ 7 Northing	14	Zone East	ing	Northing
:						
E	لسلسل					
аШ				· []		
erbal bo	undary descrip	tion and justifica	ation			· · · · · · · · · · · · · · · · · · ·
eginni	ng at a sta	ke on Court	Street the			ft.; thence n21-5
						.50 ft.; thence
						<pre>9 (see sketch marget and red line)</pre>
		ies for propertie		ate or county	boundaries	did red raile,
tate	N/A	code	county	<u> </u>		code
tate		code	county	,		code
11. 1	Form Dr	epared E	Rv			
	FOIIII FI	charea r	, y		·	
ame/title	Willis J.	Ridenour, C	oordinator;	and Rodn	ey Colli	ns, Dept. of Cult and History
rganizatio		nawh RC&C A	rea	date A	pril 198	
		D 20/C2				
treet & nu	P. O.		Building	}elepho	304/34 ne 304/42	
	mber Room 2	510 Federal	Building	<u> </u>	ne 304/42	0-6671
ity or towr	mber Room 2 n Parkers	510 Federal		state	wv 2	0-6671 6102
ity or towr	mber Room 2 n Parkers	510 Federal		state	wv 2	0-6671
ity or town	Parkers	510 Federal	reservat	state	wv 2	0-6671 6102
ity or town	Parkers	510 Federal burg storic P i	reservat	state	wv 2	0-6671 6102
12. Since evaluation	Parkers State Hi ted significance o	storic Pi f this property with state oric Preservation (reservat in the state is: _X_ local Officer for the Natio	state ion Off	wv 2 icer C	ertification
12. Sine evaluation in the evaluation is the design in the	Parkers Parkers Tate Hi ted significance o national ignated State History nominate this	storic Pi f this property with state oric Preservation (property for inclus	reservat in the state is: _X_ local Officer for the National, ion in the National,	state ion Off onal Historic Pr Register and c	wv 2 icer C	ertification
the evaluation in the desired from the d	Parkers Parkers State Hi ted significance o national gnated State Histo by nominate this possible to the criteria and	storic Pi of this property with state oric Preservation (property for inclus procedures set for	reservat in the state is: _X_ local Officer for the National, ion in the National,	state ion Off onal Historic Pr Register and c	wv 2 icer C	ertification
the evaluation in the desired from the d	Parkers Parkers Tate Hi ted significance o national ignated State History nominate this	storic Pi of this property with state oric Preservation (property for inclus procedures set for	reservat in the state is: _X_ local Officer for the National, ion in the National,	state ion Off onal Historic Pr Register and c	wv 2 icer C	ertification
the evaluates the desired coording to the distance Historian	Parkers Parker	storic Pi f this property with state oric Preservation (property for inclus procedures set for	reservat in the state is: _X_local Officer for the National in the National	state ion Off onal Historic Pr Register and c	wv 2 icer C	ertification
The evaluation is the desired in the	Parkers Parkers Parkers Tate Hi ted significance o	storic Pi of this property with state oric Preservation (property for inclus procedures set for	reservat in the state is: _X_local Officer for the National in the National	state ion Off onal Historic Pr Register and c	WV 2 ICER C esservation Acertify that it has	ertification
As the desi i65), I here iccording to State Histo itle St.	Parkers Parker	storic Pi storic Pi f this property with state oric Preservation (property for inclus procedures set for Officer signature .c Preservat	reservat in the state is: X local Officer for the National of the National	state ion Off mal Historic Pr Register and c Park Service	WV 2 ICER C esservation Acertify that it has	ertification
ity or town 12. She evaluate is the desi 65), I here ccording to itate Histo itle St.	Parkers Parker	storic Pi f this property with state oric Preservation (property for inclus procedures set for	reservat in the state is: X local Officer for the National of the National	state ion Off mal Historic Pr Register and c Park Service	wv 2 icer C eservation Acertify that it had	ertification
the evaluation in the evaluation in the desired in the evaluation	Parkers Parker	storic Pi storic Pi f this property with state oric Preservation (property for inclus procedures set for officer signature c Preservat s property is include	reservat in the state is: X local Officer for the National of the National	state ion Off mal Historic Pr Register and c Park Service	WV 2 ICER C esservation Acertify that it has	ertification
the evaluation in the state Historial St. For NPS	Parkers Parker	storic Pi storic Pi f this property with state oric Preservation (property for inclus procedures set for officer signature c Preservat s property is include	reservat in the state is: X local Officer for the National of the National	state ion Off mal Historic Pr Register and c Park Service	wv 2 icer C eservation Acertify that it had	ertification

National Register of Historic Places Inventory—Nomination Form



Continuation sheet

Kanawha Hotel

Item number

8

Page

2

Manlove sold his holdings in 1817 and moved his family to Illinois. In 1833, George Rockhold opened a tavern in the log house, and in 1837, following his death, Thomas Tavenner purchased the "tavern house" and 17½ acres that in 1848 were surveyed into lots and added to the Town of Elizabeth. Kanawha Hotel is situated on Lot 1A.

William Beauchamp died October 11, 1808 at the age of 65 years and was buried on a point near the location of the Tucker Creek Bridge, close by the side of Pike Street. His grave appears to be the oldest at that place. Other members of the Beauchamp family along with a number of the early settlers are buried there and it is known as the Beauchamp cemetary.

A metal plate has been posted at the southwest corner of Court and Juliana Streets on which it is stated that Elizabeth was settled by William Beauchamp in 1796; and that it was named for the wife of David Beauchamp in 1852 (it had been named in 1822 when fist incorporated as a town at the insistance of David Beauchamp and it just retained the name when re-incorporated in 1852). The person who had the plate made did not follow history back far enough.


According to the Wirt County Deed Books, Lot 1A containing one acre and the abandoned tavern house were sold to Bushrod Creel in 1864, an early pioneer in the oil industry. An old picture of the town shows an old drilling rig on Lot 1A on the bank of the Little Kanawha River. In the 1870 census of Wirt County, the long abandoned tavern house was identified as the Kanawha Hotel, owned by P. H. Dailey, born in Ireland.

Mr. Dailey remodeled the old log structure into a "modern hotel" by dividing it into rooms and covering the giant logs with clapboard siding. He constructed other additions to the structure making it much as it appears today. Within the walls is enclosed the old log house built by Manlove Beauchamp around 1800.

The era from 1870 to 1910 was one of unprecedented growth in population for Wirt County. The 1870 census shows 4,804; and in 1910 a population of 10,284. Elizabeth, the county seat, became a mill town. Hotels and livery stables flourished and the town outgrew its boundaries. Located near the wharf on the Little Kanawha River where the steamboats docked, and only a short distance from the Courthouse, the Kanawha Hotel was a mecca for travelers.

The old record books of the Kanawha Hotel show daily accounts in the hotel management. The books not only show some of the prices but who stayed and where they were from. Records show people came from as far as England and brought with them their maids and servants. Many conventions were held at the hotel. According to the record books one such convention was the "Delegates for the Republican Senatorial Convention", held on

National Register of Historic Places Inventory—Nomination Form



Continuation sheet

Kanawha Hotel

Item number

8

Page 3

Thursday, August 30, 1894. Other guests included trappers, oil field workers, salesmen, judges, circuit riders and fox hunters who had a state fox hunt each year and the participants would stay at the hotel and hire a lady to cook cornbread for the fox hounds.

One of the early excitements of the area was caused by the discovery of oil at Burning Springs in 1860. An oil refinery was established in Parkersburg and that oil was first put in wooden barrels and taken out on wagons by horse teams by way of Elizabeth to Parkersburg. Elizabeth was a stopping place for overnight lodging and the hotel did a flourishing business. After a time the barrels were loaded on barges and floated downstream to Parkersburg where it was refined and fitten for use in making lights to take the place of candles. Such use of the river created a demand for means of making the river more easily navigated by holding back the rapid flow of the water, which resulted in the construction of dams and locks in the river, the first of which was built in Palestine in Wirt County in about 1872.


For purpose of raising money with which to build those dams, the Little Kanawha Navigation Company was organized by the Rathbones of Parkersburg, and the county of Wirt took stock in it to the amount of forty-thousand dollars by issuing bonds for that amount, and the rest of the dams were built in the early seventies. Then steamboats began to pass up and down the river from Parkersburg to Burning Springs which made it much easier to get in and out of Elizabeth. They carried goods in and produce out and Elizabeth became a more desirable place of business and the tourist trade flourished.

Milling of all sorts seemed to be abundant during the early years of Elizabeth. One finds reference to lumber mills, flour mills, wool mills where the wool was carded and made into soft open rolls, part of which were sold and part returned to the farms where it was spun into yarn and made into cloth or footware.

The oil and mill industries made Elizabeth a lively and thriving place while they continued to operate and the Kanawha Hotel with its close proximity to the river and the wharf where the steamboats landed provided an important service as host to many who engaged in the thriving commerce of the period.

The Kanawha Hotel remained a vital part of the commerce and travel industry of the area until the first paved road, Route 21, completed in 1924 from Elizabeth to Parkersburg, and the river boats discontinued in 1928. It was then sold as a private residence.

National Register of Historic Places Inventory—Nomination Form



Continuation sheet

Kanawha Hotel

Item number

8 & 9

Page

4

The Kanawha Hotel is the oldest building in Elizabeth and is thought to be the oldest building in Wirt County. As so often occurred with log buildings of the settlement period in West Virginia, the Kanawha Hotel evolved as a result of additions that gave the building a more refined appearance; typically, the log building acted as a large frame upon which later accretions appeared as local circumstances dicated. Noteworthy in this regard is the clapboarding which undulates across the expanse of the walls, a resulting effect of the relationship between settling wall and facing materials.

Bibliography

Mountain Trace, Volume 1 No. 4

West Virginia Heritage Encyclopedia (Comstock, Richwood, WV)

History of Wirt County, West Virginia (Elizabeth Beauchamp Chapter, Daughters of the American Revolution)

Elizabeth, WV In Review (James L. Smith - 1949)

Newspapers:

"Old Kanawha Hotel for Sale"; Wirt County Journal, April 21,1982
"Little Kanawha River Traffic"; Wirt County Journal, February 20, 1980

Legal Records: Wirt County Courthouse; Deed Bood 165, p. 183

Wood County Courthouse

OMB No. 1024-0018 Expires 10-31-87

United States Department of the InteriorNational Park Service

National Register of Historic Places Inventory—Nomination Form



Continuation sheet

Kanawha Hotel

Item number

10

Page

2

Justification

The lot containing 1.225 acres provides a suitable open space about the nominated resource that helps to define the historical relationship of the building to its place on Court Street, next to the Little Kanawha River. This open space runs to the river's edge thus helping to circumscribe the hotel's historical role as a key riverfront property.

