
NPS Form 10-900 (Rev. 10-90) United States Department of the Interior National Park Service

NATIONAL REGISTER OF HISTORIC PLACES REGISTRATION FORM

NEOIO HATION I ONIII				
1. Name of Property		9 1 1 4 1 1 1 1 1 1 1 1 1 1 1 1 1 1 1 1		· Stranger of the American
historic name: Tallahatchie County Second other names/site number:	l District Courthouse			
2. Location		n swamen same		and the state of t
street & number: 108 Main Street city or town: Sumner			not fo	r publication NA vicinity _NA
state: Mississippi code: MS	county: Tallahatchie	code:	135	zip code: 38957
3. State/Federal Agency Certification	n			
As the designated authority under the Natio this _x_ nomination request for determined properties in the National Regist requirements set forth in 36 CFR Part 60. I National Register Criteria. I recommend that locally. (See continuation sheet for Signature of certifying official Deputy State Historic Preservation Officer State or Federal agency and bureau	ermination of eligibility meets the er of Historic Places and meets in my opinion, the propertyx_ that this property be considered signs additional comments.)	e documenta the procedur _ meets	tion sta ral and _ does _ natio	indards for professional not meet the
otate of Federal agency and baroas				
In my opinion, the property meets sheet for additional comments.)	_ does not meet the National Ro	egister criteri	a. (See continuation
Signature of commenting or other official	Date			
-				
State or Federal agency and bureau	·			
4. National Park Service Certification	7			
I, hereby certify that this property is: entered in the National Register, See continuation sheet. determined eligible for the National Register See continuation sheet. determined not eligible for the National Register removed from the National Register other (explain):	Signature of the Keeper	Date of	f Action	76/07



5.	Classification				
Ownership of Property: Public-local		Number of Resources within Property: (Do not include previously listed resources in the count)			
Category of Property: Building		Contributing 1	Noncontributing buildings sites structures objects		
		1	Total		
Name of related multiple property listing (Enter "N/A" if property is not part of a multiple property listing.) NA		Number of contributing resources previously listed in the National Register None			
	NA	0			
6.	Function or Use				
	oric Functions: Government-courthouse rent Functions: Government-courthouse				
7.	Description				
Mate foun roof:	nitectural Classification(s): Late Victorian, Ricerials: dation: stone asphalt shingle s: brick	chardsonian Romane	sque		
Narr	rative Description:				

See Continuation Sheets

8.	Stater	nent of Significance	
A = = 1 :		dia and Daniedan Oridania	Aurin of Olymidian and
	_	ntional Register Criteria	Areas of Significance
Χ,	Α	Property is associated with events that	Politics/Government; Ethnic
		have made a significant contribution to	Heritage/Black; Architecture
	_	the broad patterns of our history.	
	В	Property is associated with the lives of	
	_	persons significant in our past.	
X	C	Property embodies the distinctive	
		characteristics of a type, period, or method	
		of construction or represents the work of a	Period of Significance
		master, or possesses high artistic values, or	1910-1956
		represents a significant and distinguishable	
		entity whose components lack individual	
		distinction.	
	D	Property has yielded, or is likely to yield	
		information important in prehistory or history.	
			Significant Dates
Crite	ria Cons	iderations:	19 55
Prope	erty is:		
	Α	owned by a religious institution or used for	
		religious purposes.	
	В	removed from its original location.	
	С	a birthplace or a grave.	Significant Person(s)
	D	a cemetery.	
	E	a reconstructed building, object, or structure.	Cultural Affiliation(s)
	F	a commemorative property.	
	G	less than 50 years of age or achieved significance	Architect/Builder
		within the past 50 years.	Hull, W. S., architect ; F. B. Hull
		•	Construction Company, builder
A1	4: 04-4		
Narra	tive Stai	tement of Significance: See continuation she	eers.
9.	Major	Bibliographical References	
Biblio	graphy	See continuation sheet.	
5		and the second state (NDO)	Material Control of Additional Base
		umentation on file (NPS)	Primary Location of Additional Data
			X State Historic Preservation Office
(36 CFR 67) has been requested.			Other State agency
	-	listed in the National Register	Federal agency
		determined eligible by the National Register	Local government
designated a National Historic Landmark University			
recorded by Historic American Buildings Survey Other			
# Name of repository:			
re		by Historic American Engineering Record	
	#		

10. **Geographical Data**

Acreage of Property: Less than one

UTM References:

Zone Easting 743040 **Northing**

Zone Easting **Northing**

date: December 31, 2006

В

15

3761800

C D

See continuation sheet.

Verbal Boundary Description

See continuation sheet.

Boundary Justification:

See continuation sheet.

11. Form Prepared By

name/title: William M. Gatlin, Architectural Historian

Mississippi Department of Archives and History organization:

street & number: P.O. Box 571

telephone: 601-576-6940

city or town: Jackson state: MS zip code: 39201

Additional Documentation

Submit the following items with the completed form:

Continuation Sheets

Maps

A USGS map (7.5 or 15 minute series) indicating the property's location.

A sketch map for historic districts and properties having large acreage or numerous resources.

Photographs

Representative black and white photographs of the property.

Additional items (Check with the SHPO or FPO for any additional items)

Property Owner(s)

name: Tallahatchie County Board of Supervisors

street & number: P.O. Box 180

city or town: Sumner state:

MS

telephone:

zip code: 38957

Paperwork Reduction Act Statement: This information is being collected for applications to the National Register of Historic Places to nominate properties for listing or determine eligibility for listing, to list properties, and to amend existing listings. Response to this request is required to obtain a benefit in accordance with the National Historic Preservation Act, as amended (16 U.S.C. 470 et seq.).

Estimated Burden Statement: Public reporting burden for this form is estimated to average 18.1 hours per response including the time for reviewing instructions, gathering and maintaining data, and completing and reviewing the form. Direct comments regarding this burden estimate or any aspect of this form to the Chief, Administrative Services Division, National Park Service, P.O. Box 37127, Washington, DC 20013-7127; and the Office of Management and Budget, Paperwork Reductions Projects (1024-0018), Washingtn, DC 20503.

NATIONAL REGISTER OF HISTORIC PLACES CONTINUATION SHEET

Section:

7

Page: 1

Tallahatchie County Second District Courthouse

Tallahatchie County, MS

Summary

The Tallahatchie County Second District Courthouse occupies the block in downtown Sumner, Mississippi, bounded by N. Court Street, E. Court Street, S. Court Street and W. Court Street. Built in 1910 in the Richardsonian Romanesque style, the two-story rectangular brick structure has a four story tower on the northwest corner capped by a pyramidal roof and two story towers on the remaining three corners, also capped by pyramidal roofs. The main structure has a hipped roof. There are rounded arched windows on the second floor and trabiated windows on the first floor on all facades. Decorative brick and concrete work is present in the form of corbelled arches, window surrounds, arched openings, and band courses.

Exterior

The building faces north with the main entrance centered in the main pavilion of the building. A four story tower is located on the west side of the building. The tower has a pyramidal roof capped with a metal pinnacle over a plain brick face occupied by a clock. A wide wooden cornice with dentils runs around the four faces of the tower, over an open rounded arch with a concrete keystone and brick molding. Concrete band courses visually divide the floors of the tower. A line of corbelled arches constructed of brick and outlined in concrete run over the second floor which contains a Palladian-influenced window that sits on a stone lintel over three rectangular windows, while there are two rounded arched windows with decorative brick mouldings on the first floor. The glass has been replaced on all windows with single sheets of tinted glass. The ground floor of the tower presents a plain brick face over a foundation of rusticated stones.

The face of the main pavilion of the building slightly projects from the corner towers. A massive wall gable is broken by a small arched window over a concrete band course with brick dentils. Four arched windows are evenly spaced along the second floor, each with decorative brick mouldings. Concrete band courses visually divide the floors. The main entrance is under a rounded brick arch flanked by trabiated windows with concrete keystones and concrete sills. The building sits on a foundation of rusticated stones. Brick stairs provide access to the recessed entry which is guarded by cast iron gates. The floor of the entry is brick. To the left, a simple wooden door provides access to the chancery clerk's office. The right is open to a dogleg stair in the tower with boxed newel posts capped with balls. Entry to the first floor is provided by double half-glazed wood doors with a transom and sidelights that appear to be original to the building.

A two-story tower sits on the east end of the main façade. The wooden cornice runs below a pyramidal roof with a metal pinnacle. There are two round arched windows with decorative molding on the second floor, which is separated from the first floor by a concrete band course. The first floor has two trabiated windows with concrete keystones and a concrete sill, over a plain brick wall resting on the ashlar stone foundation.

NATIONAL REGISTER OF HISTORIC PLACES

CONTINUATION SHEET

Section:

7

Page: 2

Tallahatchie County Second District Courthouse

Tallahatchie County, MS

The east façade is symmetrical, with slightly projecting two-story towers on either end. The towers are similar to the north face with pyramidal roofs, cornice, rounded arched windows on the second floor and rectangular windows on the first floor. The foundation stones are not visible. The main pavilion is capped with a hipped roof over the wide cornice. There are five rounded arch windows on the second floor and five rectangular windows on the first floor, with the floors distinguished by a concrete band course. Three of the first floor windows have metal shutters.

The south is also symmetrical with slightly projecting two-story towers on either end. There is an intersecting gable on the roof. The wide cornice line continues on the façade. There are three round arched windows on the second floor. An arched opening leads to a recessed entry, but the doors have been replaced by a solid wall with a rectangular window. The towers are similar to those previously described.

The west façade has a two-story tower on the south end and the four story tower on the north end. Both towers are similar to those described above. The main pavilion is similar to the east façade except in place of the southernmost windows there are half-glazed wood double doors with a transom that opens onto a handicapped ramp.

Interior

The north doors open to a wide hallway with brick floors and high ceilings. The walls are plaster over a bead board wainscoting. A door to the right opens to the circuit clerk's office. A decorated metal door, believed to be a fireproof door, opens to the chancery clerk's office. The south end of the hall contains an elevator. There is a short hallway leading to the west entrance containing a door to the sheriff's office and another fireproof door leading to the circuit clerk's office. The chancery clerk's office occupies the north tower and part the first floor adjacent to the main hall and has interior metal shutters. The tax collector's office occupies the southeast tower.

The second floor is accessed by the stairs in the four-story tower which open to a second floor lobby. Double doors lead into the courtroom, while a single door opens to a large conference room. Stairs in the northwest corner of the lobby lead to the third floor tower room which contains a permanent ladder allowing access to the clockworks and stairs to the attic.

The attic has been converted to office space, storage and two restrooms.

The courtroom occupies the major part of the second floor. There are side walls with round arches that create an arcade on the east and west sides of the court room. The bench, jury box, witness box and clerk's desk are on the south end of the room and the original bar separates the well of the courtroom from the audience benches. A hall runs from east to west behind the courtroom and can be accessed by the elevator or a narrow stair that goes up to the attic and down to the first floor. There is jury room with a rest room, two conference rooms and public restrooms off the hall.

NPS Form 10-900-a (8-86)

OMB No. 1024-0018

United States Department of the Interior National Park Service

NATIONAL REGISTER OF HISTORIC PLACES

Section:

7

CONTINUATION SHEET

Page: 3

Tallahatchie County Second District Courthouse

Tallahatchie County, MS.

There is a small basement which has historically been used for storage. The basement is reached by a stairway in the southwest corner of the building.

Integrity

The exterior of the Tallahatchie County Second District Courthouse retains a high degree of integrity. The only substantial change in the exterior is replacement glass in the windows. The stairs and rooms of the four story tower retain a high degree of integrity. Original bead board wainscoting, stair treads and risers and baluster and stiles all remain. The first floor hall retains original bead board wainscoting and fire proof doors. The elevator was added c. 1980. Although the second floor courtroom was redesigned in the 1980s, the original bar and well-outline remain. Plans call for restoration of the courtroom to its 1955 appearance. The jury room, public restrooms and rear stair configuration are thought to be original. The third floor offices, although not historic, can be closed off to public access and do not diminish the integrity of the structure since the attic was never open to the public.

NATIONAL REGISTER OF HISTORIC PLACES CONTINUATION SHEET

Section:

8

Page: 4

Tallahatchie County Second District Court House Tallahatchie County, MS

Summary

The Tallahatchie County Courthouse in Sumner, Mississippi is eligible for listing on the National Register of Historic Places for local significance under Criteria A for Politics/Government since it has been the site of local government offices and courts in western Tallahatchie County for ninety-eight years. It is also nationally significant under the category of Ethnic Heritage/Black as the site of the trial for the Emmett Till murder case in 1955, which made international headlines and was a pivotal moment in the Civil Rights era. The Courthouse is also locally significant under Criteria C for architecture as an excellent local example of Richardsonian Romanesque architecture.

History of Court House

Tallahatchie County was established by an act of the Mississippi legislature on December 23, 1833. It was one of several counties formed from the Choctaw Cession following the Treaty of Dancing Rabbit Creek. By an election of 1838, the county seat was set at Charleston, where court houses were constructed in 1838, 1845, 1900 and 1975.¹

The Tallahatchie River divides the county in half. In the 19th century, especially in flood, the river presented a barrier to residents in the western half of the county who needed access to county offices and courts. Therefore, in 1902, the Mississippi legislature divided the county into two judicial districts. The First Judicial District remained in Charleston. Voters chose Sumner as the site of the Second Judicial District in an election that was described as "hotly contested."

The Board of Supervisors contracted with F. B. and W.S. Hull to build a courthouse in Sumner for the sum of \$22,000.00.³ The cornerstone was laid July 3, 1903, and the building was completed later that year. However, a large fire struck downtown Sumner in September 1908 and the courthouse, among other buildings, was destroyed.

County officials had the foresight to insure the building and received \$22,500 in insurance proceeds, which were dedicated to the construction of a new courthouse. William S. Hull was the only architect to submit plans and specifications and was awarded the contract and designated as supervising architect. Hull's design was almost a complete replica of the original courthouse, with only some minor changes on

Bill Gumey. Mississippi's Courthouses, Then and Now. (Ripley, MS: Old Timer Press, 1987), 146.

Frances Fielder, "History of Tallahatchie County Since Its Creation December 23, 1833," in A History of Tallahatchie County, Lillie Neal Henry, ed. (Charleston, MS: Tallahatchie Chapter Daughters of the American Revolution, 1960), 26.

³ The (Charleston, MS) Democratic Herald, September 18, 1902.

NATIONAL REGISTER OF HISTORIC PLACES CONTINUATION SHEET

Section:

8

Page: 5

Tallahatchie County Second District Courthouse Tallahatchie County, MS

the interior layout.⁴ The Board of Supervisors awarded the construction contract to F. B. Hull Construction Company, the contractors on the original courthouse. The contract price was \$13,500.00.⁵

After another massive fire in downtown Sumner in June 1909, the Board of Supervisors modified the contract with F. B. Hull to include fireproofing. This change resulted in litigation over the Board's authority to modify the contract, which delayed the construction. However, on March 4, 1910, the supervising architect, William S. Hull, wrote the Board of Supervisors to advise them the building was complete, met the specifications, and was "a good, safe piece of construction." The Board accepted the building and ordered county offices to occupy the courthouse.

Emmett Till Murder Trial⁷

The September 1955 trial of J. W. Milam and Roy Bryant for the murder of Emmett Till attracted international attention and brought over a hundred journalists to Sumner. Till, a 14 year old African American youth from Chicago, was visiting relatives in Mississippi in the summer of 1955. On August 24, Till and several others went to Money, Mississippi where Bryant and his wife operated a store. Although the exact nature of what happened between Till and Carolyn Bryant may never be known, it was alleged that Till spoke to Mrs. Bryant in a familiar manner and whistled at her. In that time and place, it was not behavior an African-American male was expected to display toward a white woman.

Bryant's husband, Roy, was out of town at the time. When he returned and learned of the incident, he was angered. In the early morning hours of August 28, he and his half-brother, J. W. Milam, went to the home of Mose Wright, Till's great uncle. They took Till from the house and he was never seen alive again. Both Bryant and Milam admitted kidnapping Till in order to teach him a lesson, but claimed they later released him unharmed. After relatives reported the young man missing, Bryant and Milam were arrested for kidnapping and held in the Greenwood jail. After authorities in LeFlore County declined to prosecute, Tallahatchie County, where the youth's body was found, charged the defendants. Both men would later admit their guilt.

Emmett Till's badly decomposed body was found in the Tallahatchie River on August 31. Mose Wright identified the body by a ring with the initials "LT." Just before he left Chicago, Till's mother gave him a ring that belonged to his deceased father, Louis Till, inscribed with the initials "LT." The young man had

⁴ The (Sumner, MS) Herald-Progress, December 10, 1908.

⁵ The Herald-Progress, February 9, 1909.

⁶ The Tallahatchie Herald,

⁷ This section is based on information contained in Christopher Metress, ed. *The Lynching of Emmet Till.* (Charlottesville and London: University of Virginia Press, 2002) and Stephen J. Whitfield, *A Death in the Delta, The Story of Emmet Till.* (New York: The Free Press, 1988).

NATIONAL REGISTER OF HISTORIC PLACES CONTINUATION SHEET

Section:

8

Page: 6

Tallahatchie County Second District Courthouse

Tallahatchie County, MS

been severely beaten, shot in the head and bound in barbed wire before being dumped in the river with a fan from a cotton gin tied around his neck.

Till's body was shipped back to Chicago where his mother, Mamie Bradley, decided on an open coffin. Thousands of mourners viewed the mutilated remains. Millions more across the country saw photographs of the body published in *Jet* magazine.

The trial of the accused killers began on September 19, 1955, in the Tallahatchie County Second District Courthouse in Sumner. Over one hundred journalists were in attendance, and the details of the trial made daily headlines in papers across the county. The major television networks arranged to have film flown to New York nightly from a makeshift airfield in Tutwiler.

Although there were some eye witnesses, including the testimony of Mose Wright identifying Milam and Bryant as the men who kidnapped Till from his home, much of the prosecution case was based on circumstantial evidence. No one would testify that they had seen Milam and Bryant torture or murder the youth. It took the all male, all white jury a mere one hour and seven minutes to return a verdict acquitting both men.

Many historians cite the Emmett Till murder and the exoneration of his killers as the beginning of the civil rights era. The verdict received international coverage, with most of the European press surprised and shocked at the verdict. Till's story inspired poets Langston Hughes and Gwendolyn Brooks, as well as songwriter Bob Dylan, who all produced works about the incident. Many people active in the civil rights movement were inspired by Till's death. John Lewis later said the murder of Emmett Till "galvanized the country. A lot of young black students in the South later on, we weren't just sitting in for ourselves – we were sitting in for Emmett Till. We went on Freedom Rides for Emmett Till."

Journalist David Halberstam called the Emmett Till murder trial "the first great media event of the civil rights movement." 9

Richardsonian Romanesque Architecture in Mississippi

Henry Hobson Richardson is credited with a style of architecture loosely based on principles of the Romanesque style. Richardson took the round arched openings of the Romanesque and placed them in wide, low openings. Most Richardsonian Romanesque buildings are composed of masonry and have broad proportions and convey a sense of massiveness, often derived from the use of different stone to outline structural features. Windows may be arched or straight, but are often divided by stone mullions. Corner towers, wall dormers and turrets are common features. Hobson introduced the style with his Trinity Church in Boston, 1873-1877. It was widely copied and popular into the 1890s.

⁸ Metress, 3.

⁹ Metress, 3.

NATIONAL REGISTER OF HISTORIC PLACES CONTINUATION SHEET

Section:

8

Page: 7

Tallahatchie County Second District Courthouse

Tallahatchie County, MS

However, Richardsonian Romanesque was never a widely used style in Mississippi. Although the reasons may vary, the state has never had much of a tradition of building in stone. The earliest Richardsonian buildings in Mississippi are the Aberdeen post office (NR, 1976) built in 1885-1887 and the Oxford post office (NR, 1980) built in 1887. The Aberdeen building now houses the chancery court and clerk, while the Oxford building hosts the city hall. The oldest courthouse in the style is the Washington County Courthouse in Greenville, built in 1890.

The Tallahatchie County Courthouse possesses the major stylistic characteristics of the Richardsonian Romanesque building when executed in brick. These include the broad low arch over the main entrance, round arches on the upper windows, and the pyramidal-roofed towers. It is one of only two surviving Richardsonian Romanesque courthouses in Mississippi and the only remaining brick Richardsonian courthouse in this state.

NPS Form 10-900-a (8-86)

United States Department of the Interior National Park Service

NATIONAL REGISTER OF HISTORIC PLACES CONTINUATION SHEET

Section:

9

Page: 8

Tallahatchie County Second District Courthouse Tallahatchie County, MS

Bibliography

The (Charleston, MS) Democratic Herald.

Gurney, Bill. Mississippi Courthouses, Then and Now. Ripley, MS: Old Timer Press, 1987.

Henry, Lillie Neely and Jean Conger May, eds. A History of Tallahatchie County. Charleston, MS: Tallahatchie Chapter Daughters of the American Revolution, 1960.

The (Sumner, MS) Herald-Progress.

McLemore, Richard Aubrey, ed. A History of Mississippi, 2 vols. Jackson, MS: University & College Press of Mississippi, 1973.

Metress, Christopher, ed. *The Lynching of Emmett Till*. Charlottesville and London, University of Virginia Press, 2002.

Mississippi Department of Archives and History Survey files.

The (Charleston, MS) Tallahatchie Herald.

Whiffen, Marcus. American Architecture Since 1870, A Guide to the Styles. Cambridge and London: The M.I.T. Press, 1969.

Whitfield, Stephen J. A Death in the Delta, The Story of Emmett Till. New York: The Free Press, 1988.

NATIONAL REGISTER OF HISTORIC PLACES CONTINUATION SHEET

Section: 10, Photography Log Page: 9

Tallahatchie County Second District Courthouse Tallahatchie County, MS

Verbal Boundary Description

All of Block E in the Town of Sumner, Tallahatchie County, Mississippi, Section 2, Township 24, Range 2W.

Boundary Justification

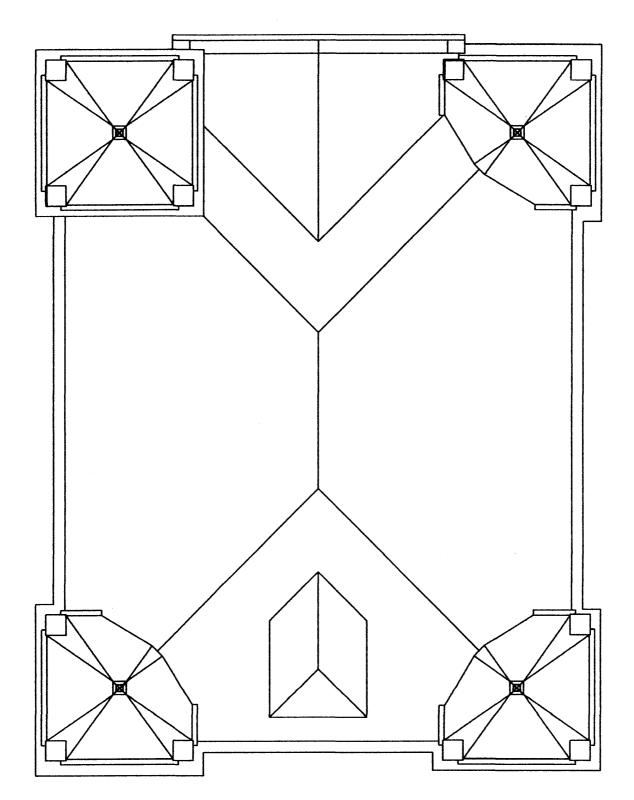
This is the property historically occupied by the Tallahatchie County Second District Courthouse.

Photography Log

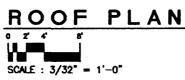
For all photographs:

- 1. Tallahatchie County Second District Courthouse, Sumner, MS
- 2. Tallahatchie County, MS
- 3. William M. Gatlin, MDAH
- 4. 29 November 2006
- 5. Mississippi Department of Archives and History

Photograph No. 1:	Exterior, north façade, camera facing south
Photograph No. 2:	Exterior, east façade, camera facing west
Photograph No. 3:	Exterior, south façade, camera facing north
Photograph No. 4:	Exterior, west façade, camera facing east
Photograph No. 5:	Exterior, north entrance, camera facing south
Photograph No. 6:	Interior, first floor, fire door, main hall, camera facing east
Photograph No. 7:	Interior, first floor, tower stairs, camera facing west
Photograph No. 8:	Interior, second floor, tower stairs, camera facing west
Photograph No. 9:	Interior, second loor, courtroom, camera facing southwest
Photograph No. 10:	Interior, second floor, tower stairs, camera facing west



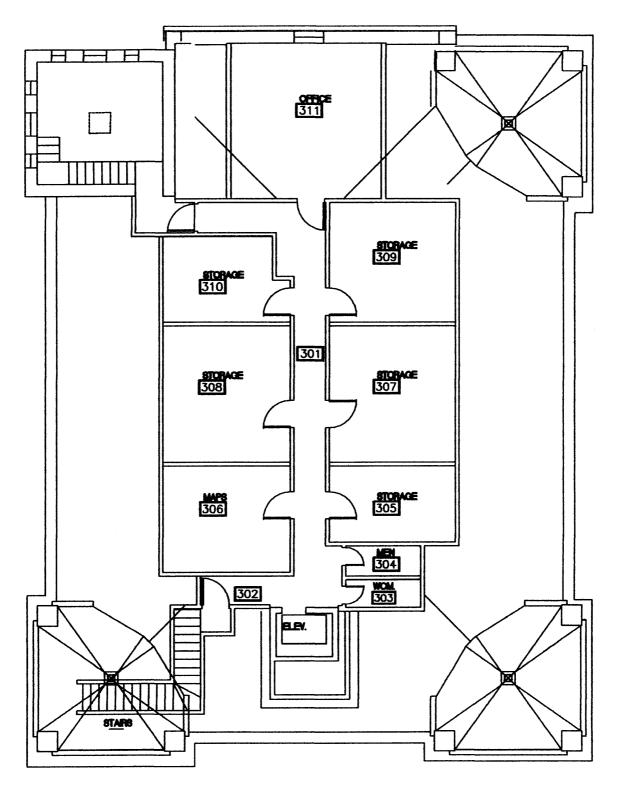




TALLAHATCHIE COUNTY COURTHOUSE SUMNER, MISSISSIPPI


RICHARD M. DICKSON, ARCHITECT_

1418 SHADY LANE * CLARKSDALE, MISSISSIPPI 38614





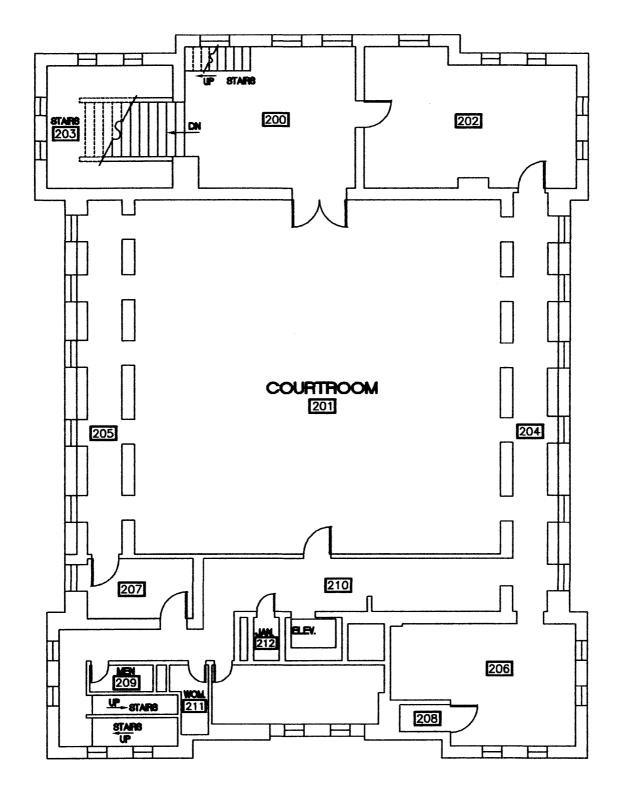
ATTIC FLOOR PLAN



TALLAHATCHIE COUNTY COURTHOUSE SUMNER, MISSISSIPPI

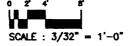
RICHARD M. DICKSON, ARCHITECT____

1418 SHADY LANE * CLARKSDALE, MISSISSIPPI 38614





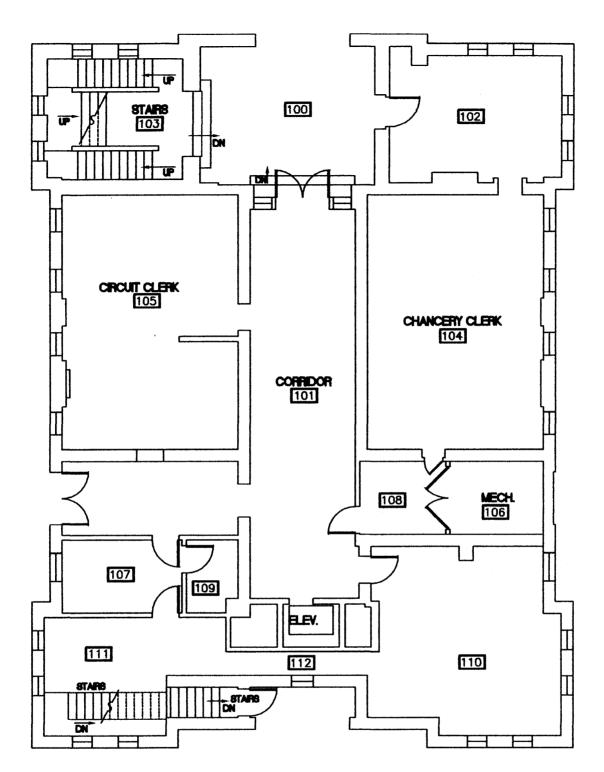
SECOND FLOOR PLAN



TALLAHATCHIE COUNTY COURTHOUSE SUMNER, MISSISSIPPI

RICHARD M. DICKSON, ARCHITECT___

1418 SHADY LANE * CLARKSDALE, MISSISSIPPI 38614



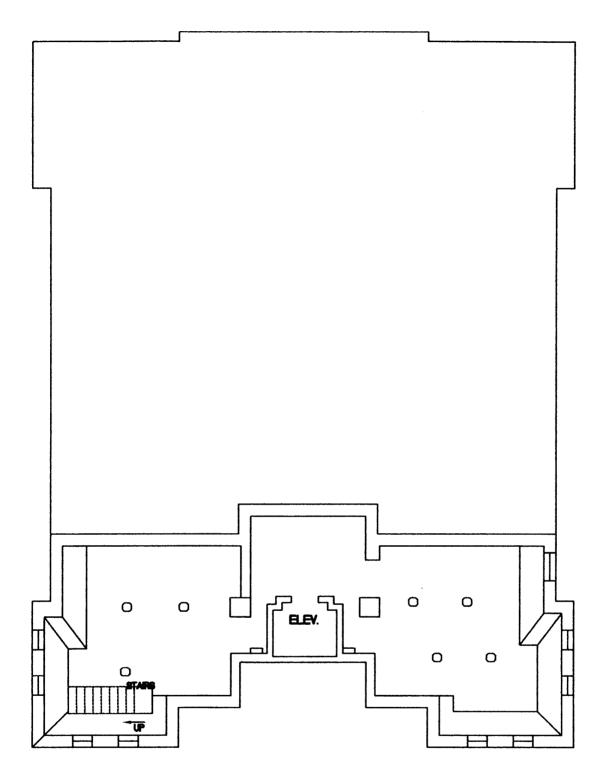




TALLAHATCHIE COUNTY COURTHOUSE SUMNER, MISSISSIPPI

RICHARD M. DICKSON, ARCHITECT____

1418 SHADY LANE * CLARKSDALE, MISSISSIPPI 38614







TALLAHATCHIE COUNTY COURTHOUSE SUMNER, MISSISSIPPI

RICHARD M. DICKSON, ARCHITECT____

1418 SHADY LANE * CLARKSDALE, MISSISSIPPI 38614