UNITED STATES DEPARTMENT OF THE INTERIOR NATIONAL PARK SERVICE

NATIONAL REGISTER OF HISTORIC PLACES INVENTORY -- NOMINATION FORM

FORNI	PS USE ONLY	
RECEN	JUL 2 2 1980	

SEP 1 7 1980

DATE ENTERED

RECEIVED

SEE INSTRUCTIONS IN HOW TO COMPLETE NATIONAL REGISTER FORMS **TYPE ALL ENTRIES -- COMPLETE APPLICABLE SECTIONS**

1 NAME

HISTORIC

Presby Memorial Iris Gardens Horticultural Center

AND/OR COMMON

2 LOCATION

STREET & NUMBER

474 Upper Mountain	Avenue (see maps atta	ached)NOT FOR PUBLICATION	
CITY, TOWN		CONGRESSIONAL DISTRIC	r
Montclair	VICINITY OF	llth	
STATE	CODE	COUNTY	CODE
New Jersey	34	Essex	013

3 CLASSIFICATION

CATEGORY	OWNERSHIP	STATUS	PRESE	NTUSE
DISTRICT	PUBLIC	X_OCCUPIED	AGRICULTURE	MUSEUM
BUILDING(S)	PRIVATE		COMMERCIAL	PARK
	<u>_Х</u> вотн		_XEDUCATIONAL	PRIVATE RESIDENCE
X SITE	PUBLIC ACQUISITION	ACCESSIBLE	ENTERTAINMENT	
OBJECT	_IN PROCESS	X_YES: RESTRICTED	GOVERNMENT	SCIENTIFIC
	BEING CONSIDERED	YES: UNRESTRICTED	INDUSTRIAL	TRANSPORTATION
		NO	MILITARY	OTHER:

4 OWNER OF PROPERTY

NAME	Citizens	Committe	e of	the	Presby	Memorial	Gardens	of	Montclair,	Inc
	and the	Town of M	ontc1	air						

STREET & NUMBER

474 Upper Mountain Avenue

CITY, TOWN		STATE
Montclair	VICINITY OF	New Jersev
5 LOCATION O	F LEGAL DESCRIPTION	
COURTHOUSE, REGISTRY OF DEEDS, ETC.	Essex County Court House	
STREET & NUMBER		
	High Street at Market Street	
CITY, TOWN		STATE
	Newark	New Jersey
6 REPRESENTA	TION IN EXISTING SURVEY	S
TĨTLE		
N.J. Historic	Sites Inventory	
DATE	FEDERAI	<u>X</u> STATECOUNTYLOCAL
DEPOSITORY FOR SURVEY RECORDS	ice of Historic Preservation	
CITY, TOWN		STATE

Trenton	New Jersey

7 DESCRIPTION

COND	ITION	CHECK ONE	CHECK C	DNE
EXCELLENT X_GOOD FAIR	DETERIORATED RUINS UNEXPOSED	UNALTERED XALTERED	XORIGINAL MOVED	SITE DATE

DESCRIBE THE PRESENT AND ORIGINAL (IF KNOWN) PHYSICAL APPEARANCE

The mid-nineteenth century residence at 474 Upper Mountain Avenue, Upper Montclair, New Jersey, owned by the Citizens' Committee of the Presby Memorial Iris Gardens of Montclair, Inc. is a three story, almost square Victorian structure showing both Second Empire and Italianate influences. It has a mansard roof covered with fishscale shingles above the third floor level. The flat upper roof probably has a sheet metal base. It now covered with tar and felt. The main cornice is supported by curved wooden brackets spaced about two feet on centers. The exterior frames of windows and doors are free adaptations of classic moldings, with whimsical Victorian touches. Windows in general are two panes over two, but the rear wing has several six over six windows, which appeared to be earlier than the others.

The Walthers made alterations to the building from time to time including: (1) removal of a partition, two fireplaces, a chimney, which originally separated the two southside parlors; (2) built a new chimney and fireplace on the south wall of the above converted living room; (3) removed a back stair and installed an elevator; (4) installed a new first floor bathroom; (5) modernized the kitchen; (6) rebuilt the long east porch with plain posts and cornice.

None of the above changes affected severely the overall mid-nineteenth century character of the house.

The interior trim, built up of heavy classic moldings about 9" wide, is typical of a style which became fashionable about that time in northern New Jersey. The main entrance with its double doors and transom is a good example of this trend.

The rooms and halls, upstairs and down, are distinguished by complex run plaster cornices and most of the ceilings have fancy molded plaster medallions centered in the rooms for the hanging of lighting fixtures. The garage shown on the plot plan is an open fronted lean-to type structure built circa 1940 which is used to store equipment and supplies used in connection with the Citizens' Committee's property and the Iris Gardens.

The foundation for a former brownstone home formerly located on the property is indicated with a dotted line on the plot plan.

Attached is a map specifically delineating the boundaries of the nominated property which includes the House and the Iris Gardens.

8 SIGNIFICANCE

PERIOD	AREAS OF SIGNIFICANCE CHECK AND JUSTIFY BELOW					
— PREHISTORIC — 1400-1499 — 1500-1599 — 1600-1699	$\underline{\underline{X}}_{ARCHEOLOGY-PREHISTORIC}$ $\underline{\underline{X}}_{ARCHEOLOGY-HISTORIC}$ $\underline{\underline{X}}_{AGRICULTURE}$ $\underline{\underline{X}}_{ARCHITECTURE}$	$ \begin{array}{l} \\ \underline{ X} \\ \underline{ CONSERVATION} \\ \underline{ X} \\ \underline{ CONSERVATION} \\ \underline{ CONSERVATION} \\ \underline{ X} \\ \underline{ CONOMICS} \\ \underline{ X} \\$	X_LANDSCAPE ARCHITECTURE LAW LITERATURE MILITARY	RELIGION X_SCIENCE SCULPTURE SOCIAL/HUMANITARIAN		
1700-1799 _X1800-1899 _X1900-	-ART COMMERCE COMMUNICATIONS	ENGINEERING EXPLORATION/SETTLEMENT INDUSTRY INVENTION	MUSIC PHILOSOPHY POLITICS/GOVERNMENT	THEATER TRANSPORTATION X-OTHER (SPECIFY) Horticultural		

OPECIFIC DATES	1922-27	

BUILDER/ARCHITECT Landscaper - John Wister

STATEMENT OF SIGNIFICANCE

The Presby Memorial Iris Gardens is an internationally recognized horticultural site which has specialized in the cultivation, development, and study of irises since its creation in 1927.

The building associated with the gardens was built around 1860 and is a good local expression of Second Empire pattern book architecture with Italianate features.

The gardens themselves were planned by landscape architect John Wister, a noted botanist of the early to mid 20th century. Wister wrote several botany books in his lifetime, one of which, <u>The Iris</u> (1927) is considered a classic in its genre.

This application covers both an architecturally significant Victorian home owned for many years by the Walthers and an adjacent complex of internationally renowned iris gardens maintained under the supervision of the Presby Memorial Iris Gardens of Montclair, Inc., and approximately three acres of park land owned by the Town of Montclair.

A sandstone house formerly standing on the property (see dotted outline on the enclosed map) was used by a number of different farmers who worked this land. George A. Dittig, a farmer who acquired the property in 1853, lived in this sandstone house. Some time prior to 1860, he decided to build for himself and his family a mansion which is the house for which historic site designation is being sought. The house was finished sometime prior to 1860. It is believed that the sandstone house was demolished sometime just prior to the First World War.

In 1919, the property was purchased by Mr. and Mrs. Frederick P. Walther. Mr. Walther was an engineer employed in the insurance industry to rate towns and buildings on their fire ratings. Mr. Walther was transferred to New York from Chicago around 1914.

Mrs. Walther was a leader in the effort to obtain the vote for women. When the 19th Amendment was passed, Mrs. Walther was one of those suffragette leaders whom Colonel House phoned from the White House to relay President Wilson's congratulations.

The coming of the railroad permitted businessmen to commute daily to New York City. This caused a conversion of land use from farms to residential. The west edge of Montclair is bounded by the Watchung Mountains. Those visiting and living in the town while it was a farming community looked across open fields to a wooded hillside topped in some areas by a hundred foot cliff, obviously a beautiful vista. By the end of World War I, the only area in Montclair where this vista was still extant was looking west over the open field just to the north of the Walther property. Mrs.

9 MAJOR BIBLIOGRAPHICAL REFERENCES

See Continuation Sheet

	ACREAG	E NOT VERIFIEI	D	
		NOT VEDICIED		
10 GEOGRAPHICA		NUT VERIFICO		
ACREAGE OF NOMINATED P				
QUADRANGLE NAME	Orange, NJ	c		1:24,000
UTM REFERENCES			QUADRANGLE SCAL	.E
A[1,8] [5]6,6[9,1				5 2,2 1,7,0
ZONE EASTING c 1 8 5667	NORTHING 610 415 212 31710			RTHING 5 212 41810
ELIILI		FLIJ LLI		
		нці Ці		
	al center is located on	Tot 26. Block	ong and that	
side Park contai	ining the iris gardens	is delineated of	n attached m	portion of mountain an prepared by R. P
Vicari dated Feb	bruary 13, 1980.			
LIST ALL STATES /	AND COUNTIES FOR PROPERTIE	ES OVERLAPPING STA	TE OR COUNTY P	JOUNDARIES
STATE	CODE	COUNTY		CODE
STATE	CODE	COUNTY		CODE
II FORM PREPAR	ED BY	Powieed h	- +ha Office	-£ 112-kordo
NAME / TITLE		Preservati	y the Office	OI HISTORIC
William B. Grant				
ORGANIZATION Citizen	ns Committee of the Pres		DATE	
Iris Ga STREET & NUMBER	ardens of Montclair, Ind	<u>.C .</u>	2/18/1980 TELEPHONE	(201) 783-5000
474 Upper Mounta	ain Avenue		IELEFIIONE	(201) 783-5000 (201) 783-5974
CITY OR TOWN			STATE	(201) 100 000
Upper Montclair			New Jersey	y 07042
	RIC PRESERVATION			
	EVALUATED SIGNIFICANCE OF T			
NATIONAL X	<u>K</u> STATE	·	LOCAL	
hereby nominate this propert	oric Preservation Officer for the Na ty for inclusion in the National Re with by the National Park Service.			
	ssioner, Dept. of Enviro	onmental Protect	tion DATE 6	-25-80
FOR NPS USE ONLY I HEREBY CERTIFY THAT(THIS PROPERTY IS INCLUDED IN	N THE NATIONAL REG	HETER	
1 W, Ray 5	fice		DATE	9/17/80
ATTEST: On Man	IONAL REGISTER		DATE	9-17.80
CHEF OF REGISTRATI	ION /			

NATIONAL REGISTER OF HISTORIC PLACES INVENTORY -- NOMINATION FORM

FOR HCRS			
RECEIVED	JUL 22	000	
DATE ENTE	RED.	1980 _{SEP} ,	17 1980

CONTINUATION SHEET

ITEM NUMBER 7 PAGE 1

7. <u>DESCRIPTION</u> (Continued)

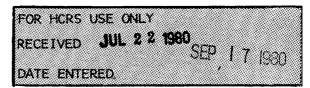
The overall setting is as follows: Mountainside ^Park is a Montclair municipal park located in the northwest end of the Town of approximately 33 acres in size. The park is intersected by Highland Avenue and Upper Mountain Avenue, two main north/ south Montclair streets. The approximately 3.5 acres east of Upper Mountain is flat and is actively used for tennis (8 municipal clay courts), swimming (a small municipal pool open in the summer only), basketball (a small paved court) and softball or touch football depending on the season. The southern half of the sloping field between Upper Mountain and Highland is used for the iris gardens and the northern half, separated by a hedge of brush and trees, is used for sledding in the winter. West of Highland is a steep tree covered slope through which rambles a nature trail maintained by the Montclair Parks Department and the Montclair Nature Center who conduct educational tours on the fauna and geology of the area for school children and other groups. On the top of the hill to the west but not visible from Montclair is the 115 acre Mills reservation maintained by Essex County.

The Victorian property (Lot 26, Block 802) owned by the Citizens' Committee of the Presby Memorial Iris Gardens of Montclair, Inc. is approximately 1.43 acres in size, fronts the west side of Upper Mountain Avenue at the south end of Mountainside Park.

Sought for historical site designation is the $1 \ 1/2$ acre and Victorian house and that portion of Mountainside Park covered by the iris gardens as laid out on the enclosed maps.

The Iris Gardens are slightly larger than six acres and in a vaguely rectangular configuration lenthwise going north to south. The east-west traverse rises to the west. Most of the iris beds are at the eastern portion although there are two connected beds in the western end along Highland Avenue.

NATIONAL REGISTER OF HISTORIC PLACES INVENTORY -- NOMINATION FORM



CONTINUATION SHEET

ITEM NUMBER 8 PAGE 1

8. <u>SIGNIFICANCE</u> (Continued)

Walther was ahead of her time in appreciating the value of preserving land in a park for passive use and for this vista. It was her belief that such an area put into a park could be as valuable to the spirit as was a recreation area in a park for the body.

Mrs. Walther approached the governing body to attempt to persuade them to acquire the open fields to the north of her property for this purpose. The elected officials expressed some reservation and said that they would not be willing to acquire the property for that purpose unless she was able to bring in a petition seeking this with 5,000 signatures. Mobilizing many sectors of the town including the Boy Scouts and the Girl Scouts, the 5,000 signatures were acquired. The governing body advised her that not all of the 5,000 signatures were those of registered voters. However, they did agree to put the matter on the ballot. Again a massive educational effort was organized by Mrs. Walter and in the election of November 8, 1921, the people of Montclair did vote in a nonbinding referendum to have the Town acquire this area as a park. The Commission then moved to implement the citizens' decision, passing an ordinance appropriating the necessary funds on February 14, 1922.

Montclair's mayor at that time, Mayor Lardner, expressed some reservation about the ability of the Town to supervise the type of project Mrs. Walter had in mind for the preservation of this open space, and he requested Mrs. Walther to chair a citizens' committee whose task it would be to be responsible for implementing the people's wishes.

Mrs. Walther accepted this challenge. The citizens' committee was formed and a decision was made by the citizens' committee with the concurrence of the governing body to establish an iris garden. Mr. John Wister, an internationally known horticulturist and hybridizer, agreed to lay out the beds. Mr. Wister was founding director of the American Iris Society. Mrs. Walther was chairman of the citizens' committee which was responsible for these iris gardens until her death in 1977. She lived in the Victorian home for which historical site status is being sought adjacent to these iris gardens during that entire time.

Mrs. Walther was a well-known and highly regarded horticulturist in her own right. She developed her own property with rate plant material, much of which remains and is cared for by the present owners of the home.

NATIONAL REGISTER OF HISTORIC PLACES INVENTORY -- NOMINATION FORM

FOR HCRS USE ONLY RECEIVED JUL 2 2 1980 DATE ENTERED. SEP , 1 7 1980

ITEM NUMBER 8 PAGE 2

8. SIGNIFICANCE (Continued)

CONTINUATION SHEET

The iris gardens on the Town property were named the Presby Memorial Iris Gardens in 1927 in honor of Mr. Frank Presby, a prominent Montclair resident, a director of the Montclair Art Museum and a leader in other community endeavors. Mr. Presby was also a founding director of the American Iris Society. Under Mrs. Walther's constant care and supervision, these iris gardens became the finest collection of all kinds of iris in the United States if not the world. Iris gardens in Dallas, Texas, and in Florence, Italy, display plaques describing their debt to these Montclair gardens for many of their specimen plantings.

Mrs. Walther was honored with a number of awards for her contribution in bringing Montclair and New Jersey the distinction of having perhaps the finest iris gardens in the world. In 1962, she was awarded the Joint Service Clubs Annual Award by the service clubs of Montclair. She was awarded the "Golden Plants" Award by the Men's Garden Club of America, an award given to outstanding women gardeners.

The gardens reached two pinnacles of international recognition when the American Iris Society held its 41st and 46th Annual Conventions there in 1961 and 1966. The garden is internationally renowned and the Historical Bed alone contains over 900 varieties of iris which predate 1922, including the "Florentina" which dates back to 1500. Some specimens here are no longer found in their native habitat.

Of historical importance to Montclair and indeed to New Jersey is the open sweep of fields from the gardens to the wooded hillside and cliffs a thousand feet to the west. As mentioned earlier, this is the only example of this left in Montclair which looks like what this former farming community looked like in the 18th and 19th centuries.

Iris are one of the few plants that reproduce both vegetatively and sexually. In effect, an iris can live forever, which means that you can have, side by side, many generations of a family. Dr. W. McGarvey of S.U.N.Y (Oswego) has predicted that one day the Presby Gardens will be designated a genetic laboratory because nowhere else in the world except in New Jersey is there so complete a catalogued array of successive generations for the study of genetics.

A non-profit organization, the Citizens Committee for the Presby Memorial Iris Gardens of Montclair, Inc., was formed in 1965 to insure the perpetuity of the iris gardens. This non-profit corporation bought the Walther property in 1977 with the intention of providing a headquarters near the gardens where records could be kept, educational activities carried on, volunteer workers would meet, and garden tools

NATIONAL REGISTER OF HISTORIC PLACES INVENTORY -- NOMINATION FORM

FOR HCRS USE ONLY RECEIVED JUL 2 2 1980 DATE ENTERED SEP / 7 1980

ITEM NUMBER 8 PAGE 3

8. SIGNIFICANCE (Continued)

CONTINUATION SHEET

could be stored. Thus the house and its yard are really an integral part of the garden complex. This Citizens Committee has also permitted the house to be used by other horticulturally related groups, and this practice is expected to be continued with the Committee retaining the ongoing right to decide if such requested usage conflicts with the goals of the Committee.


The park, gardens, and house form a unique contribution that Monclair and New Jersey should preserve.

Continuation sheet

United States Department of the Interior Heritage Conservation and Recreation Service

Bibliography

National Register of Historic Places Inventory—Nomination Form



Deed to Geo. Dettig - Book G 11, page 332	Montclair Times Montclair Times Montclair Times Montclair Times	June 1, 1961
---	--	--------------

Item number

9

The Gardeners Chronicle of America, 2/1946.

NATIONAL REGISTER OF HISTORIC PLACES INVENTORY -- NOMINATION FORM

FOR HCRS USE ONLY RECEIVED **JUL ? 2 1990** SEP J 7 1980 DATE ENTERED

CONTINUATION SHEET

ITEM NUMBER 10 PAGE 1

10. GEOGRAPHICAL DATA

IRIS MEMORIAL GARDENS

MOUNTAINSIDE PARK

Beginning at a point in the westerly line of Upper Mountain Avenue at the northeast corner of lands now or formerly of Frederick P. Walther, said point being distant 422.83 feet northerly as measured along the said line of Upper Mountain Avenue from its intersection with the northerly line of Laurel Place, and running:

Thence (1) N. $0^{-37'-30''}$ E. along the westerly line of Upper Mountain Avenue a distance of 84.96 feet to an angle point in said line;

Thence (2) N. 12^{-17'-40"E.} and still along the westerly line of Upper Mountain Avenue a distance of 510.00 feet to a point;

Thence (3) N. 78^{-16'-30}" W. a distance of 341.83 feet to a point in the easterly line of Highland Avenue;

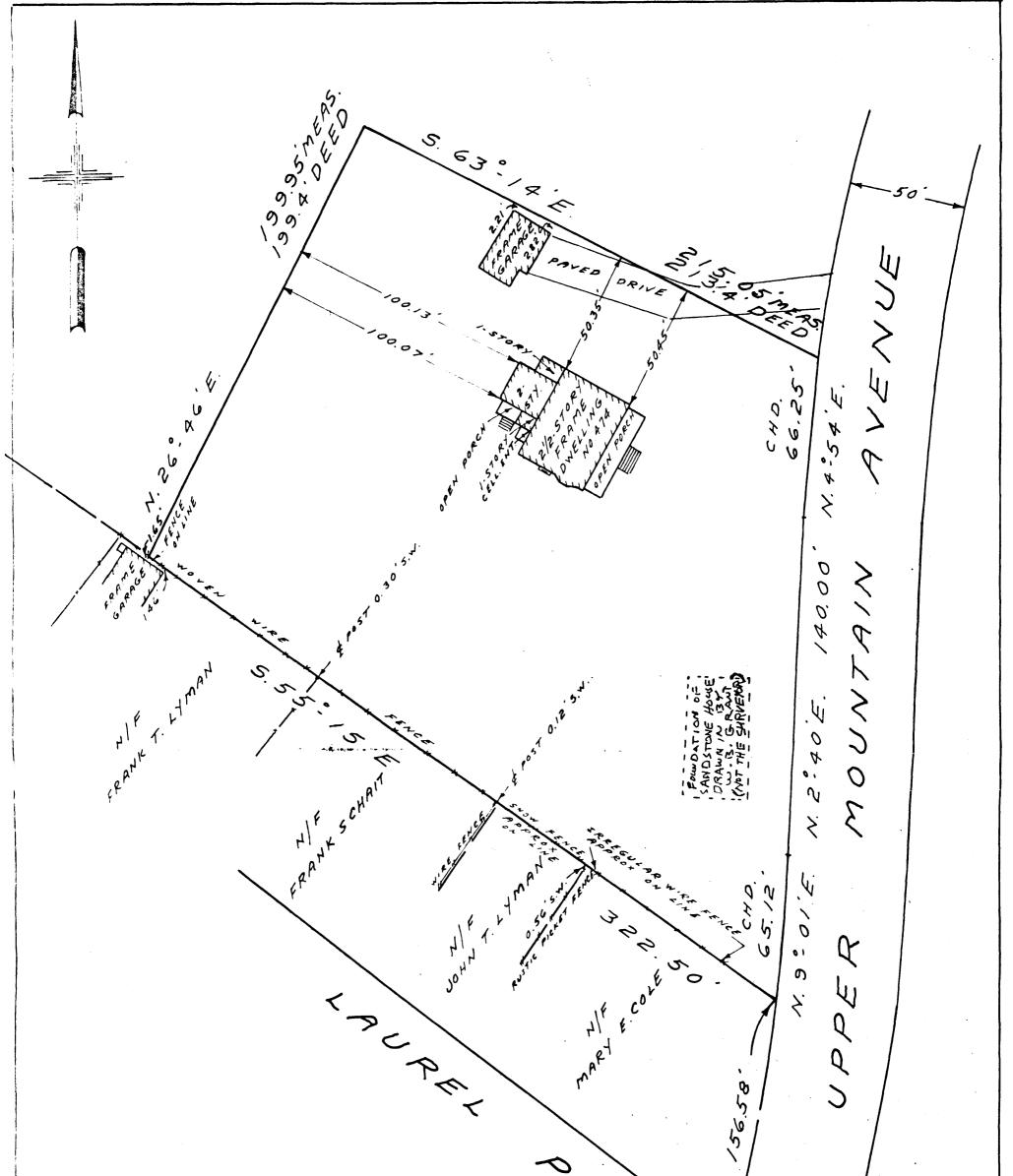
Thence (4) Southerly along the easterly line of Highland Avenue on a curve to the right with a radius of 1029.61 feet, an arc distance of 301.20 feet to a point of tangency in said line;

Thence (5) S. 30^{-15'-20}" W. and still along the easterly line of Highland Avenue a distance of 411.53 feet to a point;

Thence (6) S. 63^{-02'-20"} E. a distance of 308.92 feet to a point said point being the southwest corner of lands now or formerly of Frederick P. Walther;

Thence (7) N. 19^{-26'} E. along the westerly line of said lands of Walther a distance of 199.40 to the northwest corner of lands of Walther;

Thence (8) S. 71^{-50'-20"} W. along the northerly line of lands of Walther a distance of 213.40 feet to the westerly line of Upper Mountain Avenue the point or place of Beginning.



, L D C M 58,214.53 5Q.FT. MAP OF PROPERTY SITUATED AT TOWN OF MONTCLAIR, ESSEX COUNTY, N.J. THE CITIZEN'S COMMITTEE OF THE IRIS GARDENS OF MONTCLAIR, A NEW JERS RESBY MEMORIAL EY CORPORATION SCALE 1" = 40 This survey is certified to be ALFRED J. CLARK INC. DATE SEPT. 12 1977 accurate and correct to The PROFESSIONAL LAND SURVEYORS REV Citigen's Comittee of the Presby 484 BLOOMFIELD AVENUE REV MONTCLAIR, N.J. 07042 R.S.H. Memorial Iris Gardens of Mont. DRAWN TEL. 201 - 746 - 1036 CHECKED Clair, a New Jersey Corporation alfred Clock is REF MAP and chicago Title Insurance TAX MAP 802.26 Company. ALFRED J. CLARK SURVEY 3478 MAP 681M BK 27 FPG 41 LICENSE NO. 11135

, and parameters