Page 1 of _____ pages

KENTUCKY HISTORIC RESOURCES

Individual Inventory FormDEC 3 8 1980

Resource #____

3313

Madison

 21		
 Col	I	tu

1. Name of Resource: Karr House 2. Original Owner: Samuel Karr 3. Other Names: Gentry House 4. Prehistoric Site Building Object Historic Site Structure x Other 5. Location: West side of Lost Fork Road 6. Owner's Name: [p] J.B. Hatton **Owner's Address:** Rt. 5, Richmond, KY 40475 8. Evaluation: 9. Recognition & Date: Nat.Landmark Local Landmark Nat.Register HABS/HAER Highway Marker KY Inventory 1979 **KY** Landmark Certificate 10. N.R.Status & Date: 11. N.R.Group: **District Name:** Mult.Resource Area: Madison County[Thematic Name: 12. Historical Theme: Primary: Architecture [030] Secondary: Exploration & Settlement **[**140 **]** Other: **13. Statement of Significance:** See attached.

14. History:

The house was built during the first quarter of the 19th century on land belonging to Samuel Karr who died prior to 1826. The land was subsequently divided among his heirs including William Karr. There is a Karr Cemetery on the land. The land and house were subsequently owned by the Bennetts, B.T. Gentry (1876 Beers Map), J.W. Smith and General and Mary Black (1901).


15. Source of historical information and/or contact person:

DEED Research Madison County Courthouse.

16. Date:
Original Building 1800-1824 [8]
Addition 1950-1974 [2]
17. Style:
[]
Federal [21]
18. Architect/Builder:
Unknown 19. No. of Stories: [1,5]
20. Original Floor Plan:
Hall Darlor [HD]
21. Single Pile X Double Pile N.A.
22. Roof Form & Material: Original
Gable Not Original X
23. Structural Material:
Brick []
24. Exterior Material:
Brick/Flemish Bond [B] 25. Foundation Material:
Stone[_S]
26. Major Alterations: None
Moved/Rebuilt Other brick
Additions y transom removed .
27. Special Features:
N A
28. Outbuildings:
None []
29. Original Function:
Single Dwelling [O1A]
30. Present Use:
Single Dwelling [] 31. Condition:
· · · · · · · · · · · · · · · · · · ·
Good I G J 32. Endangered: Yes
No v
33. Attach Photos:

Roll: Photo Nos:

No. of Slides:



34. Prepared by:S. Willis and H. Powell35. Organization:Madison County His. Society36. Date:198537. New SurveyResurvey

Form KHC1985-2 Page 2 of _____ pages

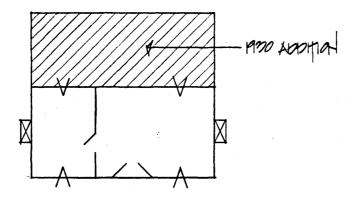
KENTUCKY HISTORIC RESOURCES Individual Inventory Form

Resource # 21

38.	UTM Point of Primary Building: Quadrant: <u>Richmond North</u>	Zone LU	Easting 730640	Northing 4/9/720		G.I.S. Mod. Coordi.Accuracy	[]
41.	UTM Points of Boundary (for N. R	. eligibl	e sites only):					
	A	_	I).				
	B	_	H					
	C	- -	F	· ·				
42.	Total Acreage in Present Property	/:	43. Acre	age included in p	ropose	d N.R. boundary:		

44. Site Plan (and boundary description and justification for N.R. sites):

See Attached.



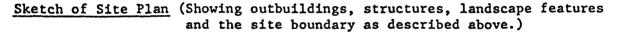
45. Description and House Plan:

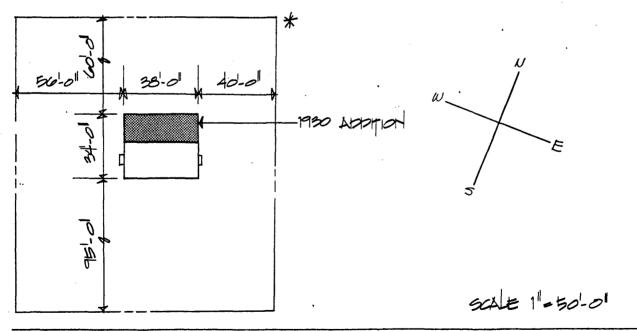
The Karr House is a one and one half story brick residence. The front or southeast facade is three bay (2 windows, one door) with Flemish bond and jack arches over the windows. The roof is gable with interior brick end chimneys; side walls are 5 course American bond; the foundation is stone; the floor plan is hall-parlor with windows opposite one another on the southeast and northwest walls; the windows on the northwest wall have been changed to doors for access to the frame rooms added in 1950. The front door has been modified from a two leaf door to a single door and the transom filled in. The window sashes have been changed, but the reeding on the window surrounds remains. The chair rails remain in the orginal rooms. Page 3 of 4

KENTUCKY HISTORIC RESOURCE INVENTORY SUPPLEMENT BOUNDARY AND LOCATION INFORMATION

Historic Property Name	Samuel	Karr Ho	use		Site #	Ma	ı 21
Multiple Resource/Thematic	Nominati	ion Title	MULTIP	LE RESC	URCES	OF	MADISON
U.T.M. Coordinates - List	multiple	UTMs if	property	is ten c	r more	acre	:S.
A		D					
B		E.					
C		F					
Verbal Boundary Descriptio	n	Acr	eage	60			

From the northeast corner of the building, east 40 feet and north 60 feet to the point of beginning; then south 189 feet to a point; then west 134 feet to a point; then north 189 feet to a point; then east 134 feet to the point of beginning.





Official Courthouse Property Reference:

Page 4 of 4 Ma-21 Karr House

Statement of Significance

The Karr House is significant under criterion C for the period 1800 to 1824 as an example of how brick hall-parlor houses often appeared symmetrical due to the central location of the entrance in the three-bay principal facade.

Verbal Boundary Justification

The boundary was chosen arbitrarily to provide a minimal setting for the house.

The boundary includes one contributing building.

United States Department of the Interior National Park Service

National Register of Historic Places Continuation Sheet

Section number _____ Page _____

SUPPLEMENTARY LISTING RECORD

NRIS Reference Number: 88003313

Date Listed: 2/8/89

Karr House Property Name Madison County KY State

Madison County MRA Multiple Name

This property is listed in the National Register of Historic Places in accordance with the attached nomination documentation subject to the following exceptions, exclusions, or amendments, notwithstanding the National Park Service certification included in the nomination documentation.

Signature of the Keeper

Amended Items in Nomination:

On the form this building is incorrectly labeled as a structure. Marty Perry with the KY SHPO says that this was an oversight. The form is now officially amended to list this as a building.