United States Department of the Interior Heritage Conservation and Recreation Service

National Register of Historic Places Inventory—Nomination Form



See instructions in *How to Complete National Register Forms*Type all entries—complete applicable sections

1.	Nam	e			
histo	ric	Minnewawa Lodge			
and/o	or common				
2.	Loca	ation of	MN. 13		
street	t & number	Off State Aid Hig	hway 13	_	not for publication
city, t	own	Nisswa	vicinity of	congressional district	7th
state		Minnesota cod	e 22 county	Crow Wing	code 035
3.	Clas	sification			
_X	gory district ouilding(s) structure site object	Ownership public _X private both Public Acquisition in process being considered	Status X occupied unoccupied work in progress Accessible yes: restricted yes: unrestricted no	Present Use agriculture commercial educational entertainment government industrial military	museum park private residence religious scientific transportation X other: resort
street	t & number	John and Carol Ro	ntund		
city, t	own	Nisswa	X vicinity of	state	Minnesota
		ation of Leg	al Descript	ion	
court	house, regis	stry of deeds, etc. Cro	w Wing County Cour	thouse	
street	& number				
city, t	own	Bra	inerd	state 1	Minnesota
6.	Rep	resentation	in Existing	Surveys	
title	Statewic Resour	de Survey of Histor rces		roperty been determined ele	egible? yes no
<u>date</u>	1979			federal _X_ state	e county local
depos	sitory for su	rvey records Minnesot	a Historical Socie	ty 240 Summit Ave	nue-Hill House
city, t	own St.	Pau1		state 1	Minnesota

7 .	Des	crip	tion
		~	

Condition deteriorated excellent deteriorated good ruins fair unexposed	Check one unaltered _X altered	Check oneX original site moved date
---	--------------------------------	-------------------------------------

Describe the present and original (if known) physical appearance

Minnewawa Lodge is located on the pine tree-lined southeast shore of Clark Lake within the municipality of Nisswa, not far from the Burlington Northern Inc. (originally Minnesota and International Railway) line and State Trunk Highway 371. The nominated property includes the main lodge building, Pinewood Lodge (also called the "Annex"), and Basswoods or cottage #1 (originally the Benjamin Heald residence).

The main lodge is a building of irregular plan and wood frame construction, consisting of a basic two story rectangle, with a one story kitchen extension to the rear and a one story dining room extension filling in the "L" created by the first two units. Each wing has a simple gable roof and the entire structure is sheathed in white lap siding. Centered on the front (lakeshore) facade is a large but unornamented portico including eight smooth Morway Pine log columns with unadorned capitals. The deteriorated column bases have been removed and replaced with unsympathetic concrete pilings and the portico structure is somewhat deteriorated. Fenestration consists of 1/1 and 6/6 double-hung sash. The interior has been altered.

Pinewood Lodge (the Annex) is a simple, large rectangular wood frame structure with simple gable roof and white lap siding. A one story screened porch extends across the front (lakeshore) facade. In the 1920s, sympathetic extensions with white lap siding and low sloping shed roofs were added to both ends to house bathrooms and new indoor plumbing. Fenestration consists of 2/2 double-hung sash.

Basswoods cottage consists of a simple one story wood frame rectangle with small additions including a room, enclosed porch, and screened porch, all with simple gable roofs and white lap siding. Fenestration consists of six-light, vertical-slide pocket windows, arranged singly and in twos and threes.

Other buildings within the overall property boundaries of Minnewawa Lodge are excluded from nomination because they do not meet the criteria for age and integrity.

8. Significance

Period prehistoric 1400–1499 1500–1599 1600–1699 1700–1799 X 1800–1899 X 1900–	archeology-historic agriculture architecture art commerce	heck and justify below community planning conservation economics education engineering exploration/settlement industry invention	landscape architecture law literature military music philosophy politics/government	religion science sculpture social/ humanitarian theater transportation X other (specify) recreation
Specific dates	1890s. 1920s	Builder/Architect	Jnknown	

Statement of Significance (in one paragraph)

The Minnewawa Lodge properties included within the nomination boundary are significant as being among the earliest extant resort lodge structures in the Cass-Crow Wing county resort area. The lodge property was first purchased and settled about 1894 by Freeman Thorp, an Ohio portrait painter. The present Minnewawa buildings were constructed by Benjamin Heald Sr., brother of Thorp's son-in-law. Heald was a actor from New York City and reportedly used the complex as a resort lodge as well as an actors' retreat. Basswoods cottage was constructed as Heald's residence around the turn-of-the-century. Pinewood Lodge (the "Annex") was constructed in 1915, with 1920s end extensions. The main lodge was constructed circa 1920 with the portico added in the 1940s. It has numberous additions of varying age. The design and construction of the Minnewawa Lodge buildings predate the rustic log architecture which became popular for the resort region during the 1920s. In contrast, the Minnewawa style more closely resembles modest wood frame domestic construction of the 1890-1918 period. Predating World War I, Minnewawa Lodge is a rare survivor of the earliest period of resort and recreational lodge construction and operation in north central Minnesota.

9. Major Bibliographical References

(see continuation sheet - page 1)

10. Geographical Data UM NOT VERSON
Acreage of nominated property approx. 2.5 acres ACREAGE NOT VERIFIED
Quadrangle name Nisswa Quadrangle sçale 7.5
UMT References
A 1 5 4 0 2 8 4 0 5 1 5 1 2 1 0 B
E
G
Verbal boundary description and justification
(see continuation sheet - page 2)
(see conclude on once page 2).
List all states and counties for properties overlapping state or county boundaries
state code county code
out county cour
state code county code
11. Form Prepared By
name/title Robert M. Frame III, Architectural Historian/Research Historian-Survey
organization Minnesota Historical Society date March 19, 1980
street & number 240 Summit Avenue-Hill House telephone 612-296-9074
city or town St. Paul state Minnesota
12. State Historic Preservation Officer Certification
The evaluated significance of this property within the state is:
national stateX local
As the designated State Historic Preservation Officer for the National Historic Preservation Act of 1966 (Public Law 89-665), I hereby nominate this property for inclusion in the National Register and certify that it has been evaluated according to the criteria and procedures set forth by the Heritage Conservation and Recreation Service.
State Historic Preservation Officer signature
Russell W. Fridley
title State Historic Preservation Officer date 3///80
For HCRS use only I hereby certify that this property is included in the National Register
Con 218011 date 8/11/80
Keeper of the National Register
Keeper of the National Register Attest: Wriatin O'Connell date 7/1/80
CLEANS COMMITTED

Form No. 10-300a (Rev. 10-74)

UNITED STATES DEPARTMENT OF THE INTERIOR NATIONAL PARK SERVICE

NATIONAL REGISTER OF HISTORIC PLACES INVENTORY -- NOMINATION FORM

FOR NPS USE ONLY

RECEIVED MAY 1 3 1980

AIG | 1 1980

DATE ENTERED

PAGE

Minnewawa Lodge

CONTINUATION SHEET

ITEM NUMBER

9

1

Bibliography:

Heald, Sarah Thorp. "History and development of the summer resorts of the region."
Unpublished typescript in Division of Archives & Manuscripts, Minnesota Historical Society. No date.

"Homes for Settlers in Northern Minnesota." The Northwest Magazine, February, 1895, Pages 34-35.

Brainerd Minnesota 1871-1971. "Reproduced from the Centennial Edition of the Brainerd Daily Dispatch." Brainerd(?): Bang Printing, 1971(?). Page 133.

Form No. 10-300a (Rev. 10-74)

UNITED STATES DEPARTMENT OF THE INTERIOR NATIONAL PARK SERVICE

NATIONAL REGISTER OF HISTORIC PLACES **INVENTORY -- NOMINATION FORM**

FOR NPS USE ONLY RECEIVED MAY 1 3 1980 AUG 1 1 1980

Minnewawa Lodge -- Verbal Boundary Description

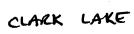
CONTINUATION SHEET


ITEM NUMBER 10

PAGE 2

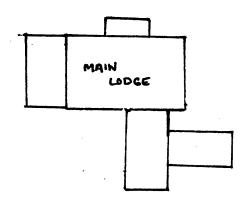
DATE ENTERED


Commencing at a point on Clark Lake, within the Minnewawa Lodge complex, in line with the east wall of Cottage #4 and continuing eastwardly along the lake shore approximately 120 yards to the Minnewawa Lodge property line; thence continuing southwardly in a direction perpendicular to the lake shore 100 yards to the approximate north edge of the dirt entrance road; thence continuing westwardly along approximate edge of said road 120 yards to a point in line with the east wall of Cottage #4; thence continuing northwardly 100 yards to the point of beginning.





AU0 1 1 1000







REMAINDER OF RESORT
PROPERTY (NOT NOMINATED)

MINNEWAWA LODGE CLARK LAKE NISSWA, MINNESOTA

SKETCH MAP OF NOMINATED PROPORTIES (NOT TO SCALE; BULLDING OUTLINES ARE APPROXIMATE)

United States Department of the Interior National Park Service

National Register of Historic Places Continuation Sheet

Section number Page	_
ADDITIONAL INFORMATION	Keeper Helong Jun

United States Department of the Interior National Park Service

National Register of Historic Places Continuation Sheet

	Note: These changes apply to Minnewawa Lodge in Crow Wing County, Minnesota.
REFERENCE NUMBER: 80002035	;
STATE: MINNESOTA	
COUNTY: Crow Wing	
RESOURCE NAME (HISTORIC):	
CITY:	
VICINITY OF:	
ADDRESS: Co.Hwy. 13	
CERTIFICATION DATE:	
REMOVED DATE:	
COMMENTS:	

Nina M. Archabal State Historic Preservation Officer JUN 1 7 1988

Date