### **United States Department of the Interior** National Park Service

## National Register of Historic Places Inventory—Nomination Form

See instructions in How to Complete National Register Forms Type all entries—complete applicable sections

## 1. Name

historic n.a.

and or common Orton Park Historic District

## 2. Location

1039-1221 Rutledge Street, 1040 and 1204 Rutledge Street, 1033-51 Spaight Streetstreet & number1050-1202 Spaight Street, 608-620 S. Ingersoll Street, 601-611 South Few Street,1144-1148 Florence Court, 714 S. Few Street, and Orton Parkcity, townMadison

state	Wisc	onsin	code	55	county	Dane	code	025
3.	Clas	sification						
	istrict uilding(s) tructure ite	Ownership X public X private both Public Acquisitio N/A in process being consider		Accessib	upied n progress	Present Use agriculture commercial educational entertainment government industrial military	museum _X_ park _X_ private res religious scientific transporta _X_ other: art	

## 4. Owner of Property

name Please see continuation sheet.

street & number

city, town		vicinity of		state		
5. Location of I	egal	Description	)			
courthouse, registry of deeds, etc.	Dane Cou	nty Courthouse				
street & number	210 Mart	in Luther King, Jr	. Bouleva	rd		
city, town	Madison			state	Wisconsin	53709
6. Representat	ion in	Existing Su	irveys	;		
title Wisconsin Inventory of	Historic	Places has this proper	ty been deter	mined el	igible? ye	s_X_no
date1985			federal	X_ sta	te county	local
depository for survey records	State	Historical Society	of Wisco	nsin		

city, town Madison

state Wisconsin 53706

OMB No. 1024-0018 Expires 10-31-87

For NPS use only

received EED 1 9 1088

date entered

OMB No. 1024-0018 Expires 10-31-87 (3-82) United States Department of the Interior National Park Service For NPS use only received FEB 1.8 ISB **National Register of Historic Places** Inventory-Nomination Form date entered Orton Park Historic District, Madison, WI 4 1 Continuation sheet Item number Page

Item #4: Inventory of buildings and list of owners

NPS Form 10-900-a

Note: All buildings are designated "contributing" except for the bandstand in Orton Park. and the house at 1037-1039 Spaight Street, which are non-contributing because they were constructed within the past fifty years. 601 S. Few Street - 1896 608-610 S. Ingersoll Street - 1906 Tillie S. Perkins James Peter Burkholder 601 S. Few Street 610 S. Ingersoll Street Madison, WI 53703 Madison, WI 53703 605 S. Few Street - 1897 614-616 S. Ingersoll Street - 1930 Andrew P. Olson and Eileen D. Doyle Sherwood Malamud 605 S. Few Street 616 S. Ingersoll Street Madison, WI 53703 Madison, WI 53703 609 S. Few Street - 1898 620 S. Ingersoll Street - 1907 Randall and Terri Alexander Henry Fred Fuller, Jr. 609 S. Few Street 802 Regent Street Madison, WI 53703 Madison, WI 53715-1235 611 S. Few Street - 1909 1039 Rutledge Street - 1925 Jim R. Kern, Dennis L. Eldridge-Kern, Thomas P. Solheim and S. E. Eldridge-Kern c/o Ross and Stevens 611 S. Few Street 1 S. Pinckney Street Madison, WI 53703 Madison, WI 53703 714 S. Few Street - 1914 1040 Rutledge Street - 1916 Andrew P. Cohn Michael Fox and Ann Ehrenreich 714 S. Few Street 1040 Rutledge Street Madison, WI 53703 Madison, WI 53703 1144 Florence Court - 1914 1043 Rutledge Street - 1936 Michael R. & Janet M. Van Vleck Phyllis Lovrien 1144 Florence Court 1043 Rutledge Street Madison, WI 53703 Madison, WI 53703 1146 Florence Court - 1914 1047 Rutledge Street - 1905 Kathy Bohrman Barbara Geocaris 1146 Florence Court 1047 Rutledge Street Madison, WI 53703 Madison, WI 53703 1148 Florence Court - 1914 1049 Rutledge Street - 1904-1905 Robert A. Kay and Barbara Besser John W. Mueller and Barbara A. Plaisted Kay 1148 Florence Court 1049 Rutledge Street Madison, WI 53703 Madison, WI 53703

### United States Department of the Interior National Park Service

### National Register of Historic Places Inventory—Nomination Form

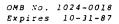
Orton Park Historic District, Madison, WI Continuation sheet Item number

- 1053 Rutledge Street 1905 Herbert W. Mueller 1053 Rutledge Street Madison, WI 53703
- 1101 Rutledge Street 1893 Henry & Joan Clay 1101 Rutledge Street Madison, WI 53703
- 1105 Rutledge Street 1893 Nathaniel W. and Virginia B.Sample 1105 Rutledge Street Madison, WI 53703
- 1107 Rutledge Street 1896 Richard C. and Joan M. Engel 1107 Rutledge Street Madison, WI 53703
- 1111 Rutledge Street 1896
  Doris E. Stone
  1111 Rutledge Street
  Madison, WI 53703
- 1115 Rutledge Street 1913 George A. Dahir 1115 Rutledge Street Madison, WI 53703
- 1121 Rutledge Street 1886 Jane Kroncke 1121 Rutledge Street Madison, WI 53703
- 1125 Rutledge Street 1907 Jessie C. Jacobs and Marc S. Shapiro 1125 Rutledge Street Madison, WI 53703

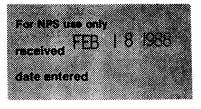
1133 Rutledge Street - 1886 Harry Treu 1133 Rutledge Street Madison, WI 53703

4

- 1139 Rutledge Street 1856 Linda Garrity 1139 Rutledge Street Madison, WI 53703
- 1145 Rutledge Street 1912 Susan R. Werner and Kris L. Johnson 1145 Rutledge Street Madison, WI 53703
- 1147 Rutledge Street 1912 Steven D. Silverberg 1147 Rutledge Street Middleton, WI 53703
- 1149 Rutledge Street 1912 Bernice M. Clifcorn 1149 Rutledge Street Madison, WI 53703
- 1151 Rutledge Street 1912
  Roderick D. and Florence N.
  McGregor
  4463 Newhall Street
  Milwaukee, WI 53211
- 1201 Rutledge Street 1881 Linda McAteer and Peter R. Burns 1201 Rutledge Street Madison, WI 53703
- 1204 Rutledge Street 1856/1883 Marsha and Stuart Dymzarov 1204 Rutledge Street Madison, WI 53703
- 1209 Rutledge Street 1891 Earl and Camilla Madden 1209 Rutledge Street Madison, WI 53703



2



Page

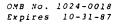
### United States Department of the Interior National Park Service

## National Register of Historic Places Inventory—Nomination Form

Orton Park Historic District, Madison, WI
Continuation sheet

- 1215-1217 Rutledge Street 1885 Wendy Rakower and Warren Buckles 1217 Rutledge Street Madison, WI 53703
- 1221 Rutledge Street 1883 Robert H. Diebel 2836 Coventry Drive Sarasota, FL 33581
- 1033 Spaight Street 1855 MetalFab Inc. c/o Anchor Property Management P.O. Box 9123 Madison, WI 53715
- 1035 Spaight Street 1908 Thomas and Janice Simmons 2431 Commonwealth Avenue Madison, WI 53711
- 1037-1039 Spaight Street 1938 Daniel J. Bier and Ann F. Knapstein 1039 Spaight Street Madison, WI 53703
- 1047 Spaight Street 1905 Ananda Marga, Inc. 1047 Spaight Street Madison, WI 53703
- 1049 Spaight Street 1903 Michael A. Warner and Mary Richter-Warner 1049 Spaight Street Madison, WI 53703
- 1050-1052 Spaight Street 1905 Gretchen Lutz 1052 Spaight Street Madison, WI 53703
- 1051 Spaight Street 1909 Richard F. Rodgers-Rhyme 1051 Spaight Street Madison, WI 53703

4 Item number Page 3 1102 Spaight Street - 1901 Management of Walden Homes, Inc. 1102 Spaight Street Madison, WI 53703 1112 Spaight Street - 1885 Hugo W. Olson 511 S. Ingersoll Street Madison, WI 53703 1114-1118 Spaight Street - 1935 Kate Nolan 1114 Spaight Street Madison, WI 53703 1122 Spaight Street - 1929 Ronald J. Blascoe and Leila C. Pine 1122 Spaight Street Madison, WI 52703 1124 Spaight Street - 1928 James D. Muehlenberg 1124 Spaight Street Madison, WI 53703 1126-1128 Spaight Street - 1931 Gregory H. Ripp and Elizabeth M. Behrend 1128 Spaight Street Madison, WI 53703 1132 Spaight Street - 1913 Richard A. Slone 1132 Spaight Street Madison, WI 53703 1134 Spaight Street - 1913 Henrik H. Albert 1604 Ruth Place Honolulu, HI 96816 1138 Spaight Street - 1908 Richard A. Flintrop 1138 Spaight Street Madison, WI 53703



For NPS use only IEB 19 III received date entered

OMB No. 1024-0018 Expires 10-31-87

4

### United States Department of the Interior National Park Service

## National Register of Historic Places Inventory—Nomination Form

Orton Park Historic District, Madison, WI Continuation sheet

Item number

4

Page

received FEB 18 19

For NPS use only

date entered

1142 Spaight Street - 1891 Thomas E. Lawler 1142 Spaight Street Madison, WI 53703 1144 Spaight Street - 1892 Steven M. Jacobson 1144 Spaight Street Madison, WI 53703 1148 Spaight Street - 1902-1903 Robert T. Hynum 1148 Spaight Street Madison, WI 53703 1150 Spaight Street - 1899 Andrew D. Weiner 1150 Spaight Street Madison, WI 53703 1202 Spaight Street - 1894 Dorothy and Norman Rynes 1202 Spaight Street Madison, WI 53703 Orton Park City of Madison Parks Division Dept. of Public Works 215 Monona Avenue


53710

Madison, WI

#### **United States Department of the Interior** National Park Service

### National Register of Historic Places Inventory—Nomination Form

Orton Park Historic District, Madison, WI Continuation sheet Item number



Item #6: Representation in Existing Surveys

Sites within the district that have previously been listed on the National Register of Historic Places:

6

Orton Park, 12-18-78 Lougee house, 620 S. Ingersoll Street, 6-7-78 B. B. Clarke house, 1150 Spaight Street, 11-28-80 Curtis-Kittleson house, 1102 Spaight Street, 4-10-80

These four sites are also designated Madison landmarks, and the entire district is located in the locally-designated Third Lake Ridge historic district, Madison Landmarks Commission, Madison, WI 53710.

## 7. Description

Condition		Check one
excellent X_ good fair	<pre> deteriorated ruins unexposed</pre>	unaltered _X altered

Check one \_X\_ original site \_\_\_\_ moved date \_\_

Describe the present and original (if known) physical appearance

The Orton Park historic district is composed generally of the buildings that face Orton Park, a one-block urban park on the near-east side of Madison. The historic district also includes a row of architecturally and historically interesting houses nearby on Spaight Street (1033-1051, please see enclosed map), and a second grouping of interesting residences on Rutledge Street (1201-1221). Another group of six houses at 1040 and 1039-1053 Rutledge Street is included because its location on a short dead-end street extending from the south corner of Orton Park makes it a definite part of the Orton Park area.

The general effect is one of pleasant, middle class, turn-of-the-century houses surrounding a tree-studded park. Several key landmark houses of outstanding design add a particular distinction to the district. The Lougee house (built 1907, 620 S. Ingersoll), the Mason house (1913, 1115 Rutledge), the Clarke house (1899, 1150 Spaight), the Martin house (1855, 1033 Spaight), the Curtis-Kittleson house (1901, 1102 Spaight) and the Swenson house (1885, 1215-1217 Rutledge) are residences within the district which stand out, not only because of their fine design, but also because of their imposing size.

A gently sloping terrain contributes to the picturesque appearance of the area. The land slopes upward from Spaight Street to Rutledge Street. Behind the houses on Rutledge, it drops abruptly along the lakeshore. Beacuse of this, the modern two-story apartment and condominium buildings behind 1209-1221 Rutledge Street detract little from the usual character of the district.

Orton Park itself is a lovely neighborhood greenspace. Open lawn shaded by mature trees constitutes the landscaping. It is interesting to note that the two major tree varieties in Orton Park -- oak and hickory -- are the same tree types that existed in this section of Madison before it was settled by white folk. Inconspicuous playground equipment and basketball courts are tucked under the trees. The focal point of the park is an octagonal bandstand constructed in 1979 to replace the original, demolished before 1925.


The Orton Park historic district is a focal element in the Third Lake Ridge historic district, an area so designated by the Madison Landmarks Commission. Although the Third Lake Ridge neighborhood surrounding the Orton Park district is similar in many respects to the Orton Park area, its architecturally and historically significant buildings are scattered more widely apart. In addition, and most importantly, most of the other structures in the larger area have suffered varying degrees of integrity loss. A systematic analysis of the exterior integrity of the buildings in the Third Lake Ridge area revealed that three out of four blockfaces on Orton Park retain over 50% of their integrity while only three other blockfaces scattered across the larger area retain over 50% of their original appearance.

All of the 56 primary buildings in the Orton Park historic district are houses, almost all of them built as single family residences. About half remain single-family. The rest have been subdivided into two or more units, although nearly all of the houses are owneroccupied. In addition to the primary buildings, there are 18 garages and two boathouses, none of significance, but all contributing structures. Eighty-six percent of the houses in the district are two or two-and-one-half stories high, but a few, most notably the row

**United States Department of the Interior** National Park Service

### National Register of Historic Places Inventory—Nomination Form

Orton Park Historic District, Madison, WI
Continuation sheet Item number



OMB No. 1024-0018

Expires 10-31-87

of bungalows on Florence Court, are one-and-one-half stories high. Fifty-nine percent of the houses were built with wood siding, 20% with brick, 14% have stucco siding, 6% are stucco-and-brick or stucco-and-wood, and one house is stone.

7

Eighty percent of the houses in the area were built between 1881 and 1916. Because of this, turn-of-the-century styles predominate. The largest percentage (34%) of the houses in the district are Queen Anne in style. Queen Anne houses include the early 1880s types, with shingled gable ends and stick style wall panels (1215-1217 Rutledge Street and 1133 Rutledge Street), and the more eclectic 1890s version of the style. The Ford house at 1111 Rutledge Street, built in 1896, has Richardsonian Romanesque rusticated stonework on the first floor, and the 1899 B. B. Clarke house at 1150 Spaight Street has Tudor revival design elements. Neo-classical elements predominate on the Queen Anne houses built after 1900, such as the dentils, Palladian windows and Tuscan porch columns on the 1901 Curtis-Kittleson house at 1102 Spaight Street and similar details on the less pretentious Prendergast two-flat (1906, 608-610 S. Ingersoll Street).

The Craftsman-progressive-prairie styles make up an additional 34% of the houses in the area. The houses of this era fall into four categories. The horizontal lines, banded windows, geometric stained glass, and simple stucco surfaces of the Lougee house (1907) at 620 S. Ingersoll Street, make it a fine example of the prairie style. Several other houses in the area were built in a vernacular version of the prairie style, often with Craftsman details. The houses at 1145-1151 Rutledge Street (1912), 1134 Spaight Street (1913), and 1053 Rutledge Street (1905) are examples of this vernacular prairie-Craftsman style. Another group of houses displays a clearer influence of the Craftsman style, including the brick and half-timber Klueter house (1913) at 1132 Spaight Street and the stuccoed Blake house (1909) at 611 S. Few Street, with its many projecting beam ends and corner brackets. The final category is the progressive style, in which a simplified prairie style massing is combined with historical design elements. A fine example of this type of building is the Mason house (1913) at 1115 Rutledge Street, designed by noted prairie style architects, Claude and Starck. A denticulated cornice, pedimented dormers, balustered balconies and a basically symmetrical composition show a strong neo-classical influence in the design of this house. Yet the oversized windows, unusual and powerfully conceived central entrance pavilion, geometric stained glass, and very Wrightian dining room make it clear that this is no historical copy of a colonial house. Other examples of this mixture of historical and modern design elements include the houses at 1035 (1908), 1051 (1909), and 1148 Spaight Street (1902-1903).

A sprinkling of houses in other styles adds variety to the visual character of the Orton Park district. The simple, clapboarded Collinson house (1856) at 1139 Rutledge Street is the Orton Park area's sole example of the Greek revival style. The Martin house (1855) at 1033 Spaight Street is a majestic example of the Italianate style, rendered in Madison's native sandstone. The Kingston house (1885) at 1112 Spaight Street and the Jerdee house (1856, remodelled in 1883) at 1204 Rutledge Street are vernacular Victorian residences. The simple, stuccoed Hannum house at 1040 Rutledge Street (1916) is an early version of the bungalow style, while the Thompson two-flat at 614-616 S. Ingersoll Street (1930), with its Mediterranean revival details, is a later example of the style. Representative

### **United States Department of the Interior** National Park Service

## National Register of Historic Places Inventory—Nomination Form

Orton Park Historic District, Madison, WI
Continuation sheet
Item number

For MPS use only received FEB | 8 1350 date entered

of the 1920s colonial revival and English cottage styles is the Better Homes Co. house at 1122 Spaight Street, built in 1929 in a small grouping of 1920s and 1930s brick, revival style houses (1114-1126 Spaight Street). More detailed descriptions of the architecturally significant houses in the Orton Park historic district follow:

7

The Martin house, 1033 Spaight Street (1855). Constructed of native sandstone, this twoand-one-half story Italianate mansion with a raised basement has a shallow hipped roof with shed dormers added sometime after 1947. The three-bay facade is symmetrical with a central doorway. Three eyebrow windows pierce the cornice, which is embellished with brackets and dentils. Dentils also trim the raised entrance porch which is a small, vaguely neo-classical replacement for the picturesque veranda which before 1946 wrapped around three sides of the house. First floor windows are two-over-two double hungs over a wooden panel. The original windows probably extended down to the old porch floor. Second story windows are doubled, tall and narrow double-hungs under a transom. Originally located in a 1-1/2 acre grove of trees, the house now shares its site with a long carport to one side of the house and a large, modern apartment building behind it on the lakeshore (both modern structures are just outside the district boundaries).

Coombs house, 1035 Spaight Street (1908). A steeply-pitched hipped roof with flared eaves shelters this Craftsman style house with Tudor revival details. The house is two-and-onehalf stories high with stucco facing on the first floor and pseudo-half-timber above. Large dormers have gable roofs with deep overhangs. A porch extends across the front of the house and has tripled Ionic columns at each corner. The porch walls and foundation of the house are red brick. Windows are over-sized double-hungs. Decorative brackets trim the eaves.

Curtis-Kittleson house, 1102 Spaight Street (1901, Gordon and Paunack, architects). This massive Queen Anne mansion is constructed of pink-orange brick. It is two-and-one-half stories high with a steeply pitched hipped roof and wide gable-roofed wings. A deep veranda wraps around one half of the Ingersoll Street side and across the front. A round corner tower is crowned by a witch's-cap roof. Stone trim is abundant on this house and includes porch walls and columns, belt courses, lintels and Palladian surrounds on the attic windows. Terra cotta insets, denticulated cornices, reticulated brickwork and stained glass further embellish the design. A porte-cochere on the east side of the house was filled in before 1942 to make an additional room.

Clara Clarke house, 1148 Spaight Street (1902-1903, attributed to Claude and Starck, architects). This simple house is two-and-one-half stories high with a steeply-pitched gable roof. The siding is aluminum. A porch across the front has wide, flared eaves and a clapboarded porch wall. Corner columns are composed of alternating large and small blocks, similar to a motif used by prairie school architect George Maher of Chicago. About two feet in from these corner columns are second columns, round with Roman Ionic capitals. Plain pilasters trim the entrance door. Flat triglyph-like blocks trim the gable end fascia. Although the massing of the house is similar to simple Queen Anne houses in the area, the abstracted classical details and simple design show influences of the prairie school.

NPS Form 10-900-a OMB No. 1024-0018 (3-82)Expires 10-31-87 United States Department of the Interior National Park Service For NPS use only FEB 18 988 **National Register of Historic Places** received **Inventory—Nomination Form** date entered Orton Park Historic District, Madison, WI Continuation sheet 7 3 Item number Page

B. B. Clarke house, 1150 Spaight Street (1899, Claude and Starck, architects). This multiple gabled house has Queen Anne massing with Gothic revival details. Narrow clapboards were used for siding. A hipped roofed veranda extends across the front of the house and is trimmed with rectangular columns and braces which form wide triangular arches. Attic-story gables are lit by tripled lancet windows. Roof pitches are steep and decorative fascia boards and brackets trim the eaves.

Wynne house, 1047 Rutledge Street (1905, Claude and Starck, architects). This two-story prairie style house has a stucco exterior and an unusual doubled gable roof with the ridges running parallel to the street. The front facade features bands of small rectangular casement windows with Gothic triangular arches in the top of each sash. One window band runs across the first floor between the main entrance on the left and a second, flat-roofed entrance pavilion with a gate on the right. The window in the main door and the opening in the entrance pavilion also have triangular arched tops. On the second floor a band of four small windows is centered under the eaves, with a large double-hung window to each side. Belt courses run across the top of the first floor openings and at the sill line of the second-story double-hung windows. A flat canopy shelters the main door and brackets trim the eaves. On the sides, orielled bays project from the second floor area.

Mason house, 1115 Rutledge Street (1913, Claude and Starck, architects). This two-andone-half story dark red brick house has prairie style massing and neo-classical details. The wide hipped roof is covered with slate and has dormers with pilasters and full triangular pediments. The deep eaves are trimmed with simple brackets and a denticulated cornice. The front facade is essentially symmetrical with a central porch trimmed with four applied Tuscan columns. The door, however, is at the left of the entrance pavilion; the center and right hand sections are filled with low, rectangular, stained glass windows in a simple prairie style design. Above, a cantilevered balcony rests on heavy modillions. Behind a low classical balustrade, a second-story wooden bay window has a door leading onto the balcony. To each side of the main doorway is a very large, doublehung window with a stone, keystoned jack arch. A similarly sized window pierces the second story directly above. On the west side of the house is an original, one-story, flat-roofed wing now housing a bathroom. A wide, multi-story porch extends across the back of the house.

Miller house, 1125 Rutledge Street (1907, Claude and Starck, architects). A simple, Tudor revival design with superb stained glass windows, this house is two stories high. The ridges on its double gabled roof run parallel to the street. Two slightly projecting dormers on the main facade have steeply pitched gable roofs. The first story is stained board-and-batten, the second story is pseudo-half-timber. The central doorway has stained glass sidelights and a gable roofed porch with built-in benches. Most windows on the house are double-hung with leaded stained glass sash. The main facade is essentially symmetrical except that to the left of the front door is a triple, double-hung window; to the right is a smaller triple casement. The foundation is red brick and the roof is slate.

OMB No. 1024-0018 Expires 10-31-87 NPS Form 10-900-a (3-82) United States Department of the Interior **National Park Service** For NPS use only FEB B **National Register of Historic Places** 60.50 Yes Inventory-Nomination Form date entered Orton Park Historic District, Madison, WI Continuation sheet 4 Item number 7 Page

Collinson house, 1139 Rutledge Street (1856). This simple, frame, Greek revival cottage is one of the oldest houses remaining in the city of Madison. From the one-and-one-half story main block a low one-story wing extends to the west. The original, two-over-two double-hung sash remain, as does the original clapboard siding, which for many years was covered with asbestos shingles. The shallow gabled roof of the main section has returned eaves. A simple entrance porch with a slightly pitched roof has square columns and a vaguely Eastlake style frieze and brackets.

Swenson house, 1215-1217 Rutledge Street (1885). This very large Queen Anne house has a hipped roof with gabled wings. The siding is clapboard with belt courses and corner boards reminiscent of the stick style. Fish-scale shingles decorate the gable ends. Most windows are tall double-hungs. Distinctive features include a wide veranda supported by slim multiple columns with Ionic capitals, fancy brickwork on the chimney and jigsawn ornament.

Sime house, 1221 Rutledge Street (1883). The roof of this load-bearing, cream brick, twostory house is cross gabled. The main block of the 1885 structure has three evenly-spaced windows, double-hung, across the second story; two windows and a door are directly underneath. Sandstone was used for the sills and lintels and also as a surround for the bull's-eye attic windows. The front door was originally a double door with no porch, but now a single door is sheltered by a small gable-roofed porch on wrought iron supports added later in the 19th century. A rectangular bay projects westward from the side of the west wing.

Lougee house, 620 S. Ingersoll Street (1907, Claude and Starck, architects). A very Targe, two-story house with a raised basement, the Lougee house has a stucco exterior. Wood window trim and beltcourses emphasize the horizontal lines of this fine prairie style house. A gable roof covered in slate runs parallel to the street with a two-story gabled wing projecting toward the front. A one-story porch on the Rutledge Street side and bay windows add variety to the massing. Wide concrete steps lead to a stucco faced piazza and the inset entrance. Stained glass sash in many of the windows add distinction to the design, which was modelled after Frank Lloyd Wright's design for the Harley Bradley house in Kankakee, Illinois of 1900.

A note about interiors: Several of the houses in the Orton Park historic district have interesting and significant interior details. The B. B. Clarke house (1150 Spaight), the Gay house (1101 Rutledge), and the Curtis-Kittleson house (1102 Spaight) have excellent Queen Anne interiors, with built-in cabinets, oak staircases and wainscotting among other original elements. The Mason house (1115 Rutledge), the Lougee house (620 S. Ingersoll), and the Miller house (1125 Rutledge) have exquisite prairie style interiors, with stained glass windows and bookcases, mosaic tile fireplaces and original dining rooms. Although all three of these houses have been remodelled as multi-unit apartment buildings, much of their original interior ornament has been retained. A systematic study of interiors was not undertaken as part of this nomination, but there is no doubt that other houses also retain significant interior features.


### **United States Department of the Interior** National Park Service

## **National Register of Historic Places Inventory—Nomination Form**

Orton Park Historic District, Madison, WI Continuation sheet

Item number

7



Preservation activities: The Orton Park historic district is a small part of the Marquette neighborhood, one of the oldest and most active neighborhoods in the city. The Marguette Neighborhood Association has taken a comprehensive approach to revitalization, preparing master plans, tackling zoning issues, studying parking and traffic problems, requesting building code enforcement, etc. In 1979, the old section of the Marquette neighborhood, known as the Third Lake Ridge, was designated an historic district by the Madison Landmarks Commission. The Landmarks Commission reviews all building and demolition permits for projects in this area and has the authority to stop incompatible alterations and demolitions. The Orton Park area is within this larger district. Also in 1979, residents of the neighborhood succeeded in constructing a bandstand in Orton Park to replace the original bandstand that had been demolished over fifty years ago. Orton Park is again the scene of many summertime activities, including band concerts, festivals and flea markets. Individual property owners are justifiably proud of their renovation projects, including the Lougee house (620 S. Ingersoll St.), the Gay house (1101 Rutledge Street), the Frederickson house (1105 Rutledge Street), the Mason house (1115 Rutledge Street), and the B. B. Clarke house (1150 Spaight Street) among others.

Archeological potential: There exists a high probability of archeological resources remaining in the Orton Park historic district because of its location along a lakeshore and because a large part of Orton Park has never been disturbed by construction activity. However, no known archeological studies have been undertaken in this area in the past.

Non-contributing resources: There are only two non-contributing resources within the boundaries of the Orton Park historic district. One house is similar in size, type, setback, design and all other visual aspects to the other buildings within the district boundaries, but is designated as non-contributing because it was built within the last 50 years. The house at (1037-1039 Spaight Street) was constructed in 1938 in a two-story, brick, colonial revival design. The other non-contributing element is the recently constructed Orton Park bandstand.

Number of resources:

- 52 contributing primary buildings 1 non-contributing primary building
- 20 contributing boathouses and garages
  - 3 previously listed NRHP buildings
  - 1 previously listed NRHP site

## 8. Significance

Period	Areas of Significance—C	heck and justify below		
prehistoric 1400–1499 1500–1599 1600–1699 1700–1799 _X 1800–1899	archeology-prehistoric archeology-historic agriculture X architecture art X commerce	conservation     economics     education     engineering     exploration 'settlement		science sculpture social/ humanitarian theater
_X_ 1900– Specific dates	_X communications 	Builder Architect	politics/government  Various	transportation other (specify)

#### Statement of Significance (in one paragraph)

The Orton Park historic district is architecturally significant as a turn-of-the-century neighborhood with pleasant, relatively intact middle-class houses and several key landmark houses of excellent design. The neighborhood surrounds Orton Park, a National Register property significant as Madison's first city park. In addition, several of the individual houses are historically significant for their association with locally important personages in the fields of commerce and communications.

#### Historical Background

The first white settlers arrived in Madison in 1837 to build the capitol building in the newly appointed seat of the Wisconsin territory. Early growth of the small community was slow. In 1846, just after Madison became a village, village trustees purchased all of Block 180, twelve blocks east of the Square, to serve as the village burial ground. The ground was divided into 256 plots. Just about this time, however, Madison's population began to boom. Thousands of Yankee, Norwegian and German families poured into Madison and the surrounding farmlands. By 1853, due to the rapid population growth and also due to a series of cholera epidemics, less than half of the burial lots in the cemetery were left unfilled. In 1856, just after Madison became a city, a large tract of ground west of the city limits was purchased and the old village cemetery was phased out.

The population growth described above became known in Madison as the "Farwell boom." Leonard J. Farwell came to Madison in 1848 and started buying up most of the land east of the Capitol Square. He canalized and dammed the Yahara River, and erected saw and flour mills, cleared and improved major roads leading eastward, filled lowlands, built a hotel, helped finance the railroads, was an incorporator of the gas light company, and advertised Madison's beauty and economic potential in eastern newspapers. In 1855 Farwell erected a magnificent three-story, sandstone, octagonal mansion for himself on the shores of Lake Monona (demolished in 1895). The location of the 9000-square-foot house in the middle of Farwell's east side land holdings was meant to attract other wealthy families to the area. One well-to-do gentleman who decided to build a home nearby was banker and newspaper owner John J. Martin, who erected his lovely sandstone mansion in the middle of the next block to the east (1033 Spaight Street, please see map). In 1856 William Collinson built a small Greek Revival house one block further to the east (1139 Rutledge Street), and in the same year George Paine built his house nearby (1204 Rutledge Street). A sprinkling of other, mostly smaller houses (all demolished) sprang up on nearby blocks, especially to the northwest of these lakeshore houses.

The Panic of 1857 was tragic for Farwell, whose extensive real estate holdings suddenly became almost worthless. The entire city mourned when Farwell went bankrupt and moved out of his fancy new mansion. For several years the mansion stood vacant and little more development occurred in the area around the old burial ground.

1. The period of significance was determined by the dates of construction of the oldest and youngest contributing buildings within the district.

United States Department of the Interior National Park Service




## National Register of Historic Places Continuation Sheet

Orton Park Historic District, Madison, WI Section number <u>8</u> Page <u>1a</u>

List of Individuals who are significant under Criterion B

Carpenter, Stephen Clarke, Bascom Curtis, William Fauerbach, Amelia Fauerbach, Louis Gay, Leonard



In 1875, John George Ott, a prosperous Swiss businessman and neighborhood leader who lived five blocks east of the cemetery, proposed that the bodies interred there be transferred to Forest Hill and that the old cemetery be converted into a park. The City Council approved the measure and by 1877 all of the known bodies had been disinterred and reburied. The park developed slowly, \$100 at a time. In 1881 the City Council planted grass and erected a fence.

Probably due to the conversion of the cemetery into a fledgling park, a few new houses appeared around its perimeter. In 1881, Norwegian-born jeweler Gerhard Scott bought the entire block at the east corner of the park and built his pleasant frame Victorian house at 1201 Rutledge Street. In 1883 his neighbor across the street, reaper agent Lars P. Jerdee, extensively remodelled the old 1856 Paine house. Other houses, erected in the 1880s by a machinist, a major building contractor, a speculator, and a wealthy widow appeared at 1221 Rutledge, 1215-1217 Rutledge, 1121 Rutledge and 1133 Rutledge Street.

In 1887 Orton Park was officially opened, named in gratitude after Mayor Harlow S. Orton who had broken a council tie in favor of establishment of the park. Neighborhood residents raised funds to clean up the grounds, lay out walks, erect a two-story octagonal bandstand and install gas lights and twenty cast iron settees.

In the 1890s local residents sponsored regular summer concerts by the Lueders band in the evenings, while the sounds of building construction filled the days. Twelve houses were built in the district in the 1890s. Five were built on speculation, three by J. A. Swenson, the building contractor who lived at 1215-1217 Rutledge Street. Other houses were built for a real estate developer, a lumber dealer, the owner of an electrical supplies shop, a publisher of a major agricultural journal and an insurance agent. One house (1209 Rutledge) was built as the Norwegian Lutheran Church parsonage. During the cold winter weeks, residents could watch ice harvesting operations on the lake. H. P. Allen operated a giant ice house behind his own house at 1147 Rutledge Street (both gone).

In the first decade of the 1900s, 15 houses were constructed. Owners ranged in occupation from a railroad engineer who built a two-flat at 1050-1052 Spaight Street to the wealthy owner of a major Madison manufactory who constructed his mansion across the street at 1102 Spaight Street. Nine of the 15 houses were built on land subdivided by Thomas Urdahl shortly after the turn of the century. Urdahl, a University professor, had lived on the property (which includes 1035-1051 Spaight, 608-620 S. Ingersoll and 1040 and 1039-1053 Rutledge) in a little house at 1037 Rutledge Street (gone) since his youth in the 1870s.

In the years between 1910 and World War I, another twelve houses were constructed within the district. Harvey E. Nichols purchased the site of Allen's ice house and residence and built four identical Craftsman style houses (1145-1151 Rutledge), including one for himself, in 1912. Two years later he built four identical bungalows to the rear (1144-1148 Florence Ct. and 714 S. Few).

### National Register of Historic Places Inventory—Nomination Form

For NPS use only received FEB 1.8 1935 date entered

OMB No. 1024-0018

Expires 10-31-87

Orton Park Historic District, Madison, WI Continuation sheet Item number 8 Page

In the late 1920s and 1930s, eight brick, in-fill houses were added, completing the physical configuration of the district as we know it today. The depression and housing shortages of the 1930s and 1940s saw many owners subdividing their houses into several units. Between 1929 and 1950 the number of households in the district increased by 70%. Unlike some areas of the city, however, most houses remained owner occupied. Since 1950 the number of houses being subdivided has tapered off to almost zero, and the neighborhood is now dedicated to preserving or reducing housing density in the area.

#### Architecture


Many residential historic districts in the midwest are significant for the variety of architectural styles they represent, from the 1840s and 1850s Greek revival to the 1920s and 1930s colonial and Tudor revival styles. The premier example of this phenomenon in Madison is Mansion Hill -- where the mostly Yankee movers-and-shakers of early Madison erected their high style abodes. Orton Park is a middle-class counterpart of ritzy Mansion Hill.

The Collinson house (1856) at 1139 Rutledge Street is a simple, intact example of a Greek revival cottage. Only three of the many Greek revival buildings erected in Madison remain. The Collinson house is the most intact, protected probably by its once remote location.

The Martin house (1855, 1033 Spaight Street), is a pleasant representation of the Italianate style, with its low hipped roof, raised basement, symmetrical three-bay design and denticulated and bracketed cornice. It is constructed of native sandstone, a material so evocative of Madison's pioneer days that the Madison Landmarks Commission considers all relatively intact buildings constructed of that material to be significant.

The Queen Anne style is prevalent in the Orton Park district. The Swenson house (1215-1217 Rutledge) is an excellent local example of the early Queen Anne, with its shingled gable ends, fancy chimney, wide classical veranda, colonial gingerbread and stick style beltcourses and corner boards. The Curtis-Kittleson house (1901, 1102 Spaight) designed by the local firm, Gordon and Paunack, is a later version of the style with a heavier, more monumental interpretation of classical and chateauesque motifs. It is one of Gordon and Paunack's finest residential designs. The Prendergast two-flat (designed by Ferdinand Kronenberg, 608-610 S. Ingersoll), the Gay house (1896, 1107 Rutledge), and the Ford house (1896, 1111 Rutledge) are intact illustrations of Queen Anne houses built for less wealthy occupants.

The progressive, prairie and Craftsman style houses are among the finest house designs in the district. Most of the best examples were designed by the prominent local architectural firm of Claude and Starck. Louis W. Claude, the principal designer of the firm, was born in Baraboo, Wisconsin in 1868. After attending the University of Wisconsin, Claude worked for the architectural firms of Conover and Porter in Madison, and



Adler and Sullivan, D. H. Burnham and Co., and Schlacks and Ottenheimer in Chicago. In 1894 or 1895 Claude embarked on his own architectural practice in Madison. Around 1896 he took on Edward F. Starck as a partner in the firm. Starck was born in Madison in 1868 and studied architecture with D. R. Jones and E. T. Mix in Milwaukee and Handy and Cady in Chicago. The partnership continued until 1929. Because of his training, Claude had a strong tendency toward progressive design. In Madison, about 100 residential buildings are known to have been designed by the firm, which in the 1900s and 1910s was the most prolific architectural office in town.

Claude and Starck are known to have designed seven houses in the Orton Park historic district and probably were responsible for several more. The Miller house (1907, 1125 Rutledge), the Lougee house (1907, 620 S. Ingersoll) and the Mason house (1913, 1115 Rutledge) are Claude and Starck designs. Interior and exterior details on these houses were superbly conceived and executed. More modest homes in the prairie-Craftsman mode also contain fine details, such as the progressive style Coombs house (1908, 1035 Spaight), and the Craftsman style Klueter house (1913, 1132 Spaight).


Finally, the district contains several intact representations of the Colonial and English cottage styles, such as the Better Homes Co. house (designed by Henry Dysland, 1929, 1122 Spaight), with its steeply pitched gable roof, half-timber entrance porch, tall, picturesque chimney, and matching garage.

There are several architecturally significant residential areas in Madison that are probably eligible for the National Register. The distinction of the Orton Park historic district lies in its architectural diversity, its representation of middle class, rather than high style design, and its unique visual character, created by the location of the houses around a picturesque and historic urban park and overlooking the shores of Lake Monona.

#### Association with historic personages/commerce, communications

Residents of the Orton Park area have always been proud of the diversity of people living in their neighborhood. For instance, in 1916 the influential lawyer and civic leader William R. Bagley (1133 Rutledge) lived next door to plumber Ed Appleby (1139 Rutledge). Across the park, James Clarke, secretary-treasurer of his family's internationally-known publishing company (1134 Spaight), lived next door to Thomas Tuttle, manager of a small lunch room (1138 Spaight). In that year, ten percent of the households within the district were occupied by blue collar workers, 12% by retired folk, 29% by white collar workers, 14% by professional people, and 35% by officers or owners of retail, wholesale or manufacturing concerns.

\*Study of City directory by K. H. Rankin.



The area is ethnically diverse also. Yankees settled the district first, drawn by Governor Farwell's magnificent edifice. Later, Germans settled here, congregating in the blocks to the east of the park, while Norwegians tended to favor the blocks to the west. Orton Park attracted some of the more prosperous folk from both groups, including the Kronckes (1121 Rutledge), the Klueters (1132 Spaight), and the Fauerbachs (1053 Rutledge) of German ancestry, and the Scotts, Swensons and Simes of Norwegian blood (1201-1221 Rutledge).

Several of the residents in this neighborhood were among the top local business and political leaders of their day. One of the first residents of the area was wealthy Cincinnatian, John J. Martin (1033 Spaight), co-owner of the pioneer Bank of Madison and of the leading local newspaper, the Wisconsin Patriot. Later (1868-1874) Martin's house was owned by a colorful local figure, Stephen D. Carpenter. Before he purchased the Martin house, Carpenter had lived next door in a small house he had built in 1854 (1037 Rutledge, later owned by the Urdahls, gone). Carpenter, who was born in New York state, was a newspaperman who began his career writing editorials for several New York newspapers. In 1850 he came to Madison where he worked in the newspaper business until he retired a short time later to devote himself to inventing. He invented a pump, known as the Carpenter pump, and then returned to publishing, purchasing the Patriot with Martin in 1854. A democratic paper opposing abolition and opposing Lincoln, the paper grew under Carpenter's editorship to become the leading newspaper in Madison. For many years during this time, the Patriot also had the lucrative state printing contract. Carpenter became "probably personally acquainted with 90 percent of politicians, members of the legislature and other officeholders in Wisconsin."<sup>2</sup> In the meantime, he invented an automatic selfbinder, which was sold to Cyrus McCormick, a voting machine, a typesetting machine and a power press. Although none of these inventions brought Carpenter much fame or wealth, it was said that "few\_men have excelled him in variety and originality of design for laborsaving machinery." During the Civil War, Carpenter switched allegiances to the republican party. Although his Patriot did not survive the transition, Carpenter went on to publish several other newspapers and periodicals in Wisconsin. In his later years, after finances forced him to move out of Martin's grand mansion, Carpenter became a somewhat pathetic figure as he persistently lobbied the state legislature for \$50,000 he claimed they owed him from old state printing contracts.

In 1885 John Albert Swenson built his large Queen Anne mansion on Rutledge Street (1215-1217). Swenson was born in Norway and came to Wisconsin in 1868 at the age of seventeen. In 1877 he moved to Madison to work for the architectural firm of D. R. Jones. Later he became a carpenter-contractor and built the Unitarian Society church, the guild hall of Grace Episcopal Church, the first house on University Heights, the first concrete floor in

2 3Madison Democrat, October 21, 1906. 3Park, p. 118. NPS Form 10-900-a OMB NO. 1024-0018 (3-82) Expires 10-31-87 United States Department of the Interior **National Park Service National Register of Historic Places** REFERENCES Inventory—Nomination Form date entered Orton Park Historic District, Madison, WI 5 8 Continuation sheet Item number Page

Madison (in the central police station), and scores of residences, including three speculative ventures in the Orton Park district, the Scott house (1202 Rutledge) and the Curtis house (1102 Spaight). Swenson retired from contracting in 1904 to devote himself to real estate. He died at his home in 1936.

Around the year 1886, William R. Bagley moved into the neighborhood. Born in Iowa in 1860, Bagley became a lawyer, representing Madison's Fuller and Johnson Plow Co. for the state of Iowa. The plow company asked Bagley to come to Madison to work in its legal department and Bagley moved into a house owned by Mr. Fuller at 1121 Rutledge Street. Shortly thereafter, Bagley moved into a larger house at 1133 Rutledge Street where he lived for many years. In 1903, Bagley hung out his own shingle as an attorney and became very successful. He also served as the president of the state board of bar examiners, where he took under his wing several young attorneys who, like himself, were self-taught. Bagley was also well-known as the master of ceremonies at numerous political inaugurations in the state.

In 1892, Bascom B. Clarke built a house for his family at 1144 Spaight Street. An orphan of the civil war. Clarke made a sizeable fortune in Indiana investing in and promoting the sale of threshing machines. In 1890 Clarke moved to Madison to continue in the agricultural implements business and also to found the Dane County Telephone Company. In 1898 Clarke began publishing the American Thresherman, a magazine devoted to farming that gained a wide readership among the non-farming community due to Clarke's witty writing style. The magazine became internationally known and was very influential in the mechanization of the farm. In 1899 Clarke had a new home constructed for his family down the street at 1150 Spaight Street. Around 1926 he moved to a third house, kitty-corner from the second one, at 601 S. Few Street, where he died in 1929. Clarke was a well-known philanthropist and fund-raiser for underprivileged children. At his death, he was called "one of the most beloved, respected and influential men of this city."<sup>4</sup> The corner of Spaight and Few Streets was a sort of Clarke compound. Clarke's son, James, who served as the secretary-treasurer of the Clarke Publishing Co., lived in two houses nearby (1142 Spaight, ca. 1909-1913, and 1136 Spaight, 1913 to the 1960s). Nephew Linnaeus Clarke lived at 1202 Spaight (ca. 1916 to the 1940s), and worked as the secretary-treasurer of a spin-off firm, Thresherman's Insurance Co. The house at 1148 Spaight Street was built in 1902-1903 for son Harry, who died shortly after the house was erected. It is interesting to note that the president of the Thresherman's Insurance Co., Charles C. Doring, lived a few doors away, at 609 S. Few Street, from ca. 1914 to 1923.

In 1893, Leonard Gay had a house built for himself and his wife at 1101 Rutledge Street. Gay was a leading local real estate developer, building erector and civic leader, who was born in Madison in 1864. For ten years he worked as a tailor in his father's establishment before becoming a developer. Among his projects were the Gay Building (the

Capital Times, March 18, 1929.

OMB No. 1024-0018 Expires 10-31-87 NPS Form 10-900-a (3-82) United States Department of the Interior National Park Service **National Register of Historic Places** Inventory—Nomination Form date entered Orton Park Historic District, Madison, WI 8 6 Continuation sheet Item number Page

first "skyscraper" in Madison), many commercial buildings, several apartment buildings, scores of residences (including the houses at 1107 and 1111 Rutledge Street), and several suburban subdivisions. He lived in the house on Rutledge Street for about five years.

One of Madison's leading manufacturers at the turn of the century was William D. Curtis, son of the founder of the Dexter Curtis Co., manufacturer of zinc-impregnated horse collar pads. The large and prosperous firm, which had a branch in England, became even more prosperous handling military contracts in World War I. However, the rise of the automobile eventually spelled the end of the firm. The family retained their imposing residence at 1102 Spaight Street until 1949.

In 1902, the Kroncke family moved into the house once occupied by William Bagley at 1121 Rutledge Street. George Kroncke was born in Germany in 1869 and came to Wisconsin at the age of two. He became a lawyer in 1895 and worked with several firms, specializing in probate. For many years he was president of the board of education. He also was president of the Madison Turnverein for several terms and had a strong interest in the perpetuation of German culture. In 1927 he was appointed a county judge and served in that position until his death in 1941. The house is still owned by his son, Attorney George Kroncke, Jr.

Sidney Park Rundell erected a house at 1049 Rutledge Street in 1904. Born in Troy, New York, Rundell established a men's clothing shop on the Square in Madison in 1888. Rundell was also active in civic and university activities until his death in 1926. His wife, Georgianna, then ran the business, which is still in operation at its original location. The family sold the house around 1950.

In 1907 George P. Miller's house was constructed at 1125 Rutledge Street. Miller was president of the George P. Miller Lumber Co., which he founded in northern Wisconsin and which became a thriving enterprise. Miller later became an auto dealer. Just before he moved into this house he was also a state senator. In 1919 he moved to Chicago and sold the house to Olaf Jacobson, who was also a prosperous lumber and automobile dealer. The house remained in the Jacobson family until the 1970's.

The Louis Fauerbach family moved into the house at 1053 Rutledge Street in 1909. Fauerbach was the president of the Fauerbach Brewing Co. founded by his father in 1868. One of the leading breweries in Madison, Fauerbach's was the only local brewery to survive prohibition. Fauerbach's wife, Amelia, became president of the firm upon her husband's death in 1925. She moved to a smaller house a few blocks to the west of this one ca. 1929, and died in 1934. The brewery closed in 1966.

# 9. Major Bibliographical References

Please see Continuation Sheet

SEP | 6 1998

10. (	Geographical Data		
Acreage of	nominated property 13.1 acres		1,24000
Quadrangk UT M Refere	name Madison East, Wisconsin		Quadrangle scale 1:24000
-	3 0 7 7 2 0 4 7 7 2 4 9 0 Easting Northing	B 1 6 3 Zone E	01781810 4772320 sting Northing
	3 0 7 5 8 5 4 7 7 1 2 0 0	<b>D</b> [1,6] [3	0,7,4,5,0,4,7,7,2,2,4,0
		₹└⊥┘ └	
٥لـــا ا		┍	
Verbal bo	undary description and justification	5 <sup>-1</sup> - 78 - 88	
	Please See Continuation Sheet	:	
List all sta	ites and counties for properties over		ly boundaries
state	code	county	code
state	code	county	code
11. F	orm Prepared By		
ame/title	Katherine H. Rankin, Preserva	tion Planner	
organization	City of Madison	date	January, 1987
itreet & nun	nber 215 Martin Luther King Jr.	Blvd. telepi	none (608) 266-6552
ity or town	Madison	state	Wisconsin 53710
12. S	tate Historic Pres	ervation Of	ficer Certification
The evaluate	ed significance of this property within the	state is:	
	national state	<u>X</u> local	
i65), I hereb iccording to	Inated State Historic Preservation Officer ( by nominate this property for inclusion in t b the criteria and procedures set forth by the ic Preservation Officer signature	he National Register and	certify that it has been evaluated
itie	State Historic Preservation	Officer#WI	date February 3, 1988
	use only by certify that this property is included in t	the National Register	1 1
Be	the Boland		dete 1/31/88
Keeper o	f the National Register		
Attest:			date
Chief of	Registration		

### United States Department of the Interior National Park Service

## National Register of Historic Places Inventory—Nomination Form

Orton Park Historic District, Madison, WI Continuation sheet Item number 9

Item #9: Major Bibliographic References

Architect and Builder, 9-13-1897.

Building permits, Department of Planning and Development, City of Madison.

Capital Times, 3-18-1924, 9-30-1929, 6-8-1947, 7-13-1947, 6-8-1951, 10-19-1951, 10-26-1951, 6-22-1964, 5-29-1967.

"Centennial Edition," Wisconsin State Journal, September 24, 1939.

City directories for Madison, Wisconsin, 1855-1939.

Daily Argus, 3-12-1858.

Draper, Lyman Copeland, <u>Madison</u>, the Capital of Wisconsin, Madison: Calkins and Proudfit, 1855.

Durrie, Daniel S., History of Madison, the Capital of Wisconsin, including the Four Lakes Country, Madison: Atwood and Culver, 1874.

Holmes, Frederick Lionel, <u>Wisconsin:</u> Stability, Progress, Beauty..., Chicago: Lewis Publ. Co., 1946, v. III, pp. 614-616.

Kroll, Wayne, Badger Breweries: Past and Present, Jefferson: Kroll, 1976. Madison Democrat, 10-21-1906.

"Madison, Past and Present....1852-1902," Wisconsin State Journal, 1902.

Mollenhoff, David V., <u>Madison: A History of the Formative Years</u>, Dubuque: Kendall/Hunt, 1982.

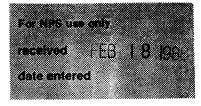
Orr, Gordon D., Jr., FAIA, "Louis W. Claude: Madison Architect of the Prairie School," Prairie School Review, (or d.), v. XIV.

Park, William J., ed., <u>Madison, Dane County and Surrounding Towns</u>, Madison: W. J. Park and Company, 1877.

Plat maps for the City of Madison, 1855, 1872, 1890.

Quaife, Milo M., Wisconsin: Its History and Its People, Chicago: S. J. Clarke Publ. Co., 1924, v. 4, pp. 119-120.

Sanborn-Perris maps, 1902, 1908 and 1942 updated.



Page

1

FEB 18 9

received

date entered

### United States Department of the Interior National Park Service

## **National Register of Historic Places** Inventory—Nomination Form

Orton Park Historic District, Madison, WI Continuation sheet Item number १६१० Page 2

Tax assessment records, Department of Planning and Development, City of Madison.

Third Lake Ridge Historic District Plan, City Planning Department, 1978.

Usher, Ellis Baker, Wisconsin: Its Story and Biography, 1848-1913, Chicago: Lewis Publishing Co, 1914, v. 5, pp. 1255-1256.

Weekly Wisconsin Patriot, 8-11-1855, 10-13-1855.

- Wisconsin State Journal, 12-27-1883, 12-31-1885, 12-18-1886, 1-31-1891, 4-4-1893, 3-16-1894, 3-6-1895, 1-2-1897, 12-31-1897, 1-2-1900, 1-3-1903, 5-10-1903, 10-7-1904, 10-13-1904, 12-2-1905, 1-3-1907, 1-11-1910, 4-22-1922, 11-28-1924, 12-14-1925, 7-11-1926, 3-18-1929, 9-30-1929, 11-28-1930, 10-27-1934, 12-12-1936, 8-27-1938, 6-18-1941, 11-19-1944, 7-2-1953.
- Works Progress Administration -- Wisconsin Biographies, Mss. collection, State Historical Society of Wisconsin.

#### Boundary Description and Justification

Beginning at the east corner of the property at 1050-1052 Spaight Street. proceed northeasterly along the rear property line of said property and northeasterly across S. Ingersoll Street to the southwest property line of the house at 1102 Spaight Street. thence northwesterly along said property line to the rear property line of said house, thence northeasterly along the rear property lines of the houses at 1102 through 1150 Spaight Street to the northeast property line of 1150 Spaight Street, thence southeasterly along said line to a line extrapolated along the rear property line of 1202 Spaight Street across S. Few Street. Proceed northeasterly along this line to the northeasterly property line of the house at 1202 Spaight Street, thence southeasterly along the said line and across Spaight Street in the same direction to the northwesterly property line of the house at 601 S. Few Street. Thence northeasterly to the rear property line of said house, thence southeasterly along the northeastern property lines of the houses at 601 through 611 S. Few Street and 1204 Rutledge Street. Proceed in the same direction across Rutledge Street to the northwestern property line of the house at 1209 Rutledge Street, thence northeasterly along the northwestern property lines of 1209 through 1221 Rutledge Street to the northeasterly property line of 1221 Rutledge Street, thence southeasterly along said line to the southeasterly property line of 1221 Rutledge Street, thence generally southwesterly along the rear property lines of the houses at 1221, 1215, 1209 and 1201 Rutledge Street, thence in the same direction across S. Few Street to the northeasterly property line of 714 S. Few Street. Then proceed south-easterly along said property line to the shore of Lake Monona, thence generally southwesterly along said shore to the southwesterly property line of the house at 1039 Rutledge Street, thence northwesterly along said line and in the same direction across Rutledge Street to the southeastern property line of the house at 1036 Rutledge Street. Thence northeasterly to the southwestern property line of the house at 1040 Rutledge Street, thence northwesterly along said line to the rear property line of the house at 1035 Spaight Street, thence

**United States Department of the Interior** National Park Service

## National Register of Historic Places Inventory—Nomination Form

Orton Park Historic District, Madison, WI
Continuation sheet Item number

For NPS use only FEB 18 CBB received date entered Page 2

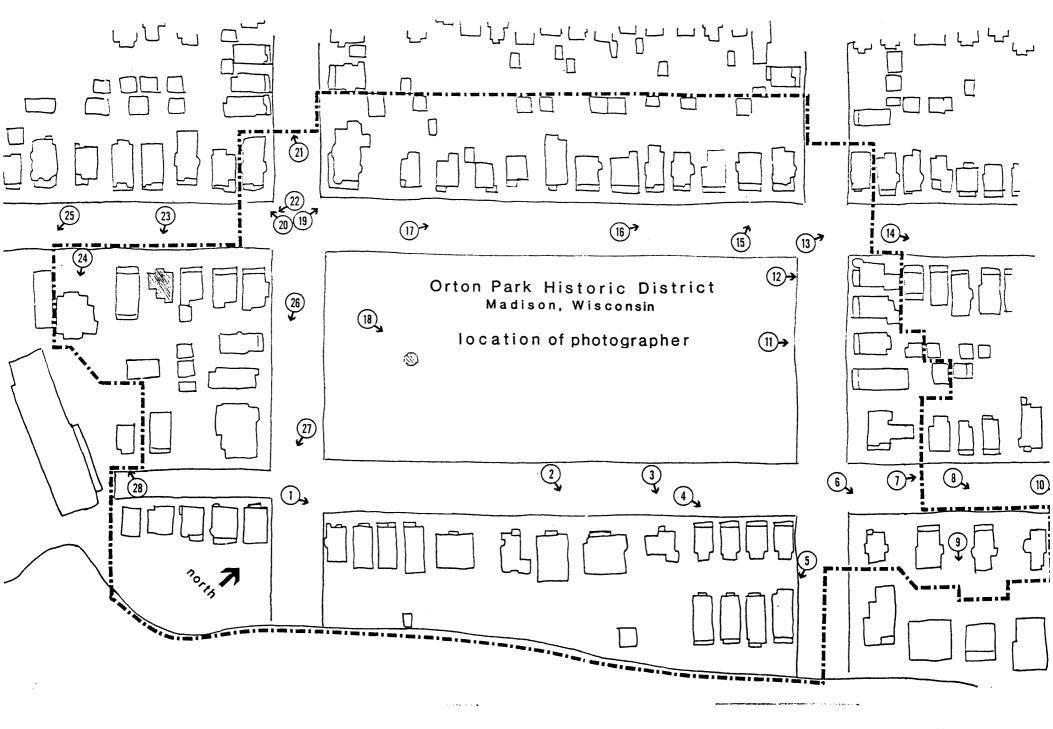
OMB No. 1024-0018

Expires 10-31-87

southwesterly along the rear property lines of 1035 and 1033 Spaight Street to the southwestern property line of the house at 1033 Spaight Street, thence northwesterly along said line to the front property line of said house, thence northeasterly along said front property line and the front property lines of the houses at 1035 through 1049 Spaight Street to the north corner of the property at 1049 Spaight Street, thence northwesterly across Spaight Street and along the southwestern property line of the house at 1050-1052 Spaight Street to the point of beginning.

10

The southeastern edge of the district is clearly demarcated by the shore of Lake Monona. At the eastern edge one house and three modern condominiums, all built within the last fifty years along the shore of Lake Monona, are omitted from the district. At the southwestern edge two modern apartment buildings, a recently constructed church and a parking shelter provide a visual boundary along Spaight Street. To the west, northwest, north, and northeast the residential neighborhood continues. Outside of the district boundaries, the houses are generally closer together and less architecturally distinctive. A high percentage are multi-unit residences and, most importantly, very many of the residences outside the boundaries have been altered, detracting from the historic appearance of the surrounding neighborhood. In general, the boundaries of the district were chosen to include those buildings which face Orton Park and also include two groupings of historically and architecturally significant buildings along Spaight (1033-1051) and Rutledge (1201-1221) Streets.



20 994 976 2 988

### ORTON PARK HISTORIC DISTRICT

### Madison, Wisconsin

Contributing Buildings

1

gs

Non-contributing Buildings

---- Boundary

,

not to scale

