

United States Department of the Interior

NATIONAL PARK SERVICE 1849 C Street, N.W. Washington, D.C. 20240

The attached property, the Market Square Commercial Historic District in Knox County, Tennessee, reference number 84001138, was listed in the National Register of Historic Places by the Keeper of the National Register on 12/20/1984, as evidenced by the FEDERAL REGISTER/WEEKLY LIST notice of 12/28/1984. The attached nomination form is a copy of the original documentation provided to the Keeper at the time of listing.

Keeper of the National Register of Historic Places

<u>3/11/2009</u>

NPS Form 10-900 (3.82)

United States Department of the Interior National Park Service

National Register of Historic Places Inventorv—Nomination Form

See instructions in How to Complete National Register Forms Type all entries—complete applicable sections

Name

Market Square Commercial Historic District historic and/or common Same Location Market Square Mall bounded by Wall and Union Avenues and the two buildings on the southeast corner of Market N/A not for publication street & number Street and Union Avenue. city, town Knoxville N/A_ vicinity of 047 Knox 093 Tennessee county code code state Classification 3. **Present Use** Category **Ownership** Status X_ occupied _ district . public agriculture muséum X_ unoccupied $\Delta_{\rm m}$ building(s) X. private commercial park structure both X work in progress educational private residence **Public Acquisition** Accessibie entertainment reliaious site N/A in process X_yes: restricted government scientific object being considered ves: unrestricted industrial transportation · military no other: **Owner of Property** name Multiple Ownership street & number N/A N/A_ vicinity of city, town N/A state N/A **Location of Legal Description** 5. City-County Building courthouse, registry of deeds, etc. 400 Main Street street & number Knoxville 37902 Tennessee state city, town **Representation in Existing Surveys** Knox County Survey has this property been determined eligible? title 1983-1984 federai _X__state date county local Tennessee Historical Commission, 701 Broadway depository for survey records

OMB No. 1024-0018 Exp. 10-31-84

received T. Starte Constanting date entered n a a fair a start

For NPS use only

4.

7. Description

Condition _X_excellent deteriorate _X_good ruins _X_fair unexposed	_X_ altered	Check one _X_ original sit moved	te date .		
---	-------------	--	--------------	--	--

Describe the present and original (if known) physical appearance

The Market Square Commercial Historic District is located in the area which is considered the heart of the Knoxville central business district. The district is composed of twentyeight buildings of which twenty **dime** retain enough of their historical appearance to be considered contributing at the present time. Twenty-seven of the structures face the Square where the Market House sat until 1960 when it burned. There is one vacant lot facing the Square. The Square itself is now an open space pedestrian area, with landscaping, seating, a fountain and an open-air covered market which were constructed in 1961. These alterations are considered to be noncontributing to the historic district because of their age but are not listed in the inventory. The Arnstein Building and 406-418 Union are located across the street from the actual Market Square area and because their development pattern is similar to the Market Square, they are also included in the historic district.

The land for Market Square was given to the City of Knoxville in 1854 by William G. Swan and Joseph A. Mabry, two of early Knoxville's outstanding civic leaders. Perceiving the need to reinforce the area's agriculture, and to provide local farmers with access to the existing regional market, they dedicated the area as "a market for farmers forever." The first market house, built in 1854 and the second built in 1897, no longer survive. The presence of those market houses, however, caused the buildings which do survive to be constructed around the square. They line the two blocks facing the square where the Market House stood, and retain a strong visual unity. This unity results from the consistent height and massing of the structures, the Italianate and Neoclassical detailing, and the brickwork, cornices and windows of the buildings.

Only one of the buildings listed as non-contributing is a new structure and one lot is vacant. The remainder of the non-conforming buildings have been altered by the application of fixed panels over upper stories or by the installation of storefronts of later eras. While these do affect the individual buildings, they do not alter the appearance or tone of the square. In addition, over fifty per cent of the buildings have now been or are in the process of being restored through a cooperative venture with the city. A portion of this effort will result in removal of the continuous canopy covering installed by the city in 1960, after the last market house burned. This canopy design won a national award from the American Institute of Architects. However, the installation of the canopies at the front building line visually separates the buildings' first stories from the upper ones and makes the architecture of the buildings difficult to comprehend. Their removal will do much to restore the architectural, visual unity of the Square.

Market Square in 1890 was crowded and busy. While farmers marketed their products in the market house, merchants, druggists, saloon and restaurant owners, bakers and others maintained their businesses in the surrounding buildings. The market house also housed Knoxville's city offices. Boarding houses occupied many of the buildings' upper stories.

Market Square today much resembles the physical appearance of its predecessor. The Square is still, in many ways, the center of the city with public events, performances and festivals taking place there. Produce is sold in the market area, and many of the commercial uses duplicate the earlier ones. Changes in the buildings' appearance have occurred; however, the bulk of these changes are reversible. The buildings are described below with contributing (C) and non-contributing (N) buildings noted.

 Market @ Union - Arnstein Building (1906) Brick, seven story building with Neoclassical detailing, limestone quoins, belt courses and arch at main (Market Street) entrance. (C).

OMB No. 1024-0018 Exp. 10-31-84 NPS Form 10-900-a (3-82) **United States Department of the Interior** National Park Service and share the **National Register of Historic Places** Inventory-Nomination Form Market Square Commercial Historic District 7 2 Continuation sheet item number Page 1,3,5 Market Square - Mall Building (NR 1982), (c.1872) 2) Italianate Commercial. two buildings with identical facades, 11 bay, three story, brick, bracketed cornice, arched windows, elaborate window hoods. (C). 2 Market Square (c. 1935) Vernacular Commercial, two story, three bay, brick, black -3) carrarra glass storefront, chamfered corner, two story brick addition to south elevation with elaborately corbeled cornice along Union Street, under restoration. (C). 6 Market Square - (c. 1925) Neoclassical Commercial, three story, four bay, brick 4) limestone trim and sills, pressed metal cornice, pilasters divide bays of upper stories, 1950s storefront, replaced windows, under restoration. (C). 7 Market Square - (c, 1890) Neoclassical Commercial, two story, three bay, brick, arched 5) loggia on second story, corner pilasters, elaborate pressed metal cornice, 1950s storefront, under restoration. (C). 8 Market Square - (c. 1920) Vernacular Commercial, three story, two bay brick, simple <u>6</u>) terra cotta detailing, original storefront. (C). 9 Market Square - Ziegler Building (c. 1880) Neoclassical Commercial, three story, 7) three bay, brick, pressed metal cornice, decorative pilasters, raised parapet wall, fenestration filled in with brick, 1940s storefront, under restoration. (C). 8) 10 Market Square - Vacant lot. States and the second 11,13,15 Market Square -- (c: 1890) Italianate Commercial, two story, three bay, brick, 9) arched second story windows with contrasting stone keystones, springers and sills, pressed metal cornice, new storefront. (C). 12 Market Square - (c. 1890) Vernacular Commercial, two story, four bay, brick, 10) corbeled cornice, rowlock arched windows on the second story, window openings were bricked up, new storefront, under restoration. (C). 14 Market Square - (c. 1880) Italianate Commercial, two story, three bay, brick, 11) elaborate pressed metal cornice, upper story fenestration completely covered, 1940s. storefront. (C). 16 Market Square - Caldwell Building (1910) Neoclassical Commercial, two story, three 12) bay, brick, upper story fenestration completely covered with panels, 1960s storefront. (N). 17,19,21 Market Square - (1960) two story, three bay, brick, no upper story - 13) fenestration, (N).

NPS Form 10-900-a (3-82)

United States Department of the Interior National Park Service

National Register of Historic Places Inventory—Nomination Form

Market Square Commercial Continuation sheet Historic District

Item number

Page

and the set

- 14) <u>20,18 Market Square</u> (C. 1890) Two story brick with engaged Tuscan columns forming four bays on second floor. Second story windows now covered with panels. 1940s storefront. (N).
- 15) <u>23 Market Square</u> (c. 1890) Vernacular Commercial, two story brick building with three bays, arched second story windows, applied arched window hoods, corbeled brick cornice, 1930s storefront. (C).
- 16) <u>24,22 Market Square</u> (c. 1870) Vernacular commercial, two story, 6 bay brick with arched second story windows, applied arched window hoods, corbeled brick cornice, 1930s storefront. (C).
- 17) <u>25 Market Square</u> (c. 1890) Facade substantially altered. Two story brick with casement windows. (N).
- 18) <u>26 Market Square</u> (c. 1880) Two story brick with applied panel which obscures second story. (N).
- 19) <u>27 Market Square</u> (c. 1890) Vernacular commercial. Two story, three bay, brick with arched second story windows, corbeled cornice. Duplicates 23 Market Square. (C).
- 20) <u>28 Market Square</u> (c. 1905) Vernacular commercial, two story, three bay, brick with elaborate corbeling, limestone sills, lintels and cornice, 1930s storefront. (C).
- 21) <u>29 Market Square</u> (c. 1920) Three story brick with applied limestone keys, sills and cornice, 1950s storefront. (C).
- 22) <u>30 Market Square</u> (c. 1920) Four story brick commercial style building with pressed metal cornice, limestone sills. (C).
- 23) <u>31 Market Square</u> (c. 1890) Vernacular commercial, two story brick with segmental arched second story windows, corbeled cornice, altered storefront. (C).
- 24) <u>32 Market Square</u> (c. 1890) Two story brick. Original segmental arched windows now bricked in. (N).
- 25) <u>33, 35 Market Square</u> (c. 1892) Two story brick with applied facade on second story, altered storefront. Second story covering obscures original detailing. (N).
- 26) <u>36 Market Square</u> (c. 1890) Vernacular commercial, two story brick with segmental arched second story windows, corbeled brick cornice, 1930s storefront. (C).
- 27) <u>37 Market Square</u> (c. 1870) Two story brick with altered facade and applied wooden-shingle mansard roof. (N).

1

OMB No. 1024-0018 Exp. 10-31-84

3

NPS Form 10-900-a (3-82)

United States Department of the Interior National Park Service

Continuation sheet Historic District

National Register of Historic Places Inventory-Nomination Form Market Square Commercial



OMB No. 1024-0018 Exp. 10-31-84 e4

28) <u>406,418 Union</u> - Union Building (1925) Seven story brick veneer Art Moderne with casement windows, limestone sills, marquee. (C).

29) <u>320 Wall</u> (c. 1910) Vernacular commercial four story brick with engaged Tuscan columns punctuating bays; pressed metal cornice with modillions, chamfered corner. (C).

8. Significance

. .

Period prehistoric 1400–1499 1500–1599 1600–1699 1700–1799 X 1800–1899 X 1900–	Areas of Significance—C archeology-prehistoric archeology-historic agriculture Xarchitecture art Xcommerce communications	heck and justify below community planning conservation economics education engineering exploration/settlemen industry invention	Indscape architectur Iaw Iterature Iterature Itary	re religion science sculpture social/ humanitarian theater transportation other (specify)
Specific dates	1875-1925	Builder/Architect Mu]	tiple	· · · · · · · · · · · · · · · · · · ·

Statement of Significance (in one paragraph)

The Market Square Commercial Historic District is being nominated under National Register criteria A and C for its historical and architectural importance to Knoxville, Tennessee. Market Square today is the public and ceremonial center of downtown. Two rows of two to four story brick buildings of Italianate, Vernacular Victorian Commercial and Neoclassical styles face a public square which now contains pedestrian and seating areas and a covered, open air market. The center space, until 1960, was occupied by a market house. Even though the market building itself is gone, the market function remains viable, and the interest of Knoxvillians in the market area continues. Additions made in the renovation of 1960 have not substantially altered the character of the structures surrounding the Square, which retain their original architectural diversity and historical integrity.

Market Square is a visible reminder of the city's early need for a town center in which to hold public events, of the city's role as a marketing agent for the agricultural production of the region, and of Knoxville's role as a distribution and retailing center for the area. A central market place was usually recognized as an essential feature by most city founders and Knoxville was no exception. From 1816 Knoxville's City Council designated one spot or another as a market. Market Square was the first market established with an eye toward permanence; that it survives today attests to its success as well as its important role in the city's development.

The architecture and craftsmanship of the buildings on Market Square also have significance to Knoxville. While few of them, if considered individually, possess great architectural style, together they portray an earlier style of construction and craftsmanship, as well as materials usage. They are unique in Knoxville in this consistency of height, scale and design details.

Knoxville during the time from the ending of the Civil War until the early-twentieth century saw a period of growth and prosperity unique in the city's history. Agriculture in the area prospered, in part as a result of efforts directed by the University of Tennessee's School of Agriculture. Its role as a distribution center makes Knoxville a magnet for salesmen and buyers who traveled to the city from the north and east, as well as outlying cities in the region including east Tennessee and west North Carolina. The development of railroads, the lumber and timber industries of the adjoining region, and the wealth of agriculture made Market Square an important hub. Knoxvillians visited Market Square daily for foodstuffs, mercantile goods, medicines and entertainment. Boarding houses on the upper stories of buildings surrounding Market Square housed salesmen and other overnight visitors. The construction of the Arnstein_Building (1906) with its tenant as the Arnstein Department Store, which featured exclusive, highest quality goods, was a reflection of this commercial importance. The activity of that time is visible in the buildings which are the subject of this nomination.

The first market house sat on the north end of the Market Square. Built in the midnineteenth century, it was replaced in 1897. The market was one of the most popular centers for the sale of fresh meat, fruit, flowers and produce well into the twentieth century.

NPS Form 10-900-a OMB No. 1024-0018 (3-82) Exp. 10-31-84 United States Department of the Interior National Park Service and the set of the set **National Register of Historic Places Inventory—Nomination Form** Market Square Commercial Continuation sheet Historic District 2 8 Item number Page

In the spring of 1960 the 1897 market house was partly damaged by fire and the building was demolished. The concept on Market Square Mall began in 1961 and continued through the decade as a series of improvements which would help bring people back downtown. Vehicular traffic was eliminated, canopies were erected around the square, and a pavillion was built on the site of the old market house. The mall was honored by the American Institute of Architects with a design award and received national publicity. Many of the buildings were altered at this time however most of the renovation work was done to the storefronts and most of the upper stories were either left intact or covered with a removable material.

In 1984 the Market Square Mall area is facing some of the same problems it did in decades past. Several months ago, a group of owners and merchants whose properties are located on the square formed a steering committee and petitioned the city for assistance in renovating the area. The city will, in addition to refurbishing the market area and arranging for new landscaping and lighting more in keeping with the character of the structures, remove the canopies which now obscure the front facades and establish a revolving fund to assist merchants and property owners in restoring storefronts and interiors. Over fifty per cent of the properties along the Square have currently committed to this project and have adopted design guidelines consistent with the Secretary of Interior's Standards for Rehabilitation. This interest in revitalization should do much to restore the architectural integrity of the area and assure its continued vitality and visibility.

9. Major Bibliographical References

The second second

Heart of the Valley: A History of Knoxville, Tennessee. Lucille Deaderick, Ed. East Tennessee Historical Society, Knoxville, Tennessee. 1976.

			• •					
10. Ge	ograpi	nical Da	ta					
Acreage of nom Quadrangle name	me Knoxv11	y <u>approximate</u> le, <u>Ten</u> nessee	<u>ely 4 a</u> cre: e	S	G	uadrangie s	cale <u>1:240</u>	00
[1,7] [2] : Zone East		3 9 8 3 8 0 1 Northing	0	B Zone	Easting		orthing	
				D] F] H]				
erbal bounda	arv descriptio	n and justificat	tion					
	uation Sheet	-		·		. ,		
		for properties		state or c	•	ndaries		· · ·
ite N	1/A	code	N/A cou	unty	N/A	•	code N/	4 .
it e N	N/A	çode	N/A cou	unty	N/A .		code N/	4
1. For	rm Pre	pared B	y					
me/titie	Ann K. Ber	nnett, Planne	r			•		• •
anization		Knox County Commission	Metropolii		ate	July 10), 1984	· ·:
eet & number	Suite 403	, City-County	Building	te	ephone	615/521	-2500	
or town	Knoxville			S	tate	Tenness	see 3790	2 .
2. Sta	ate His	toric Pr	eserva	ation	Office	er Cer	tificat	ion
e evaluated si	ignificance of th	his property within	n the state is:			· ·		· ·
· _	national	state		al			•	
5), I hereby no cording to the Deputy	minate this pro	c Preservation Of perty for inclusio ocedures set forth cer signature	on in the Natio	nal Register	and certify	ation Act of that it has be	1966 (Public L een evaluated	aw 89-
 Fyecuti	ve Director	, Tennessee	Historical	Commiss	ion .	data 111	7/84	
						date ///		
Con an		Sector Contact and the sector of the sector	All the state of t			and the second		

NPS Form 10-900-a (3-62)

United States Department of the Interior National Park Service

National Register of Historic Places Inventory—Nomination Form

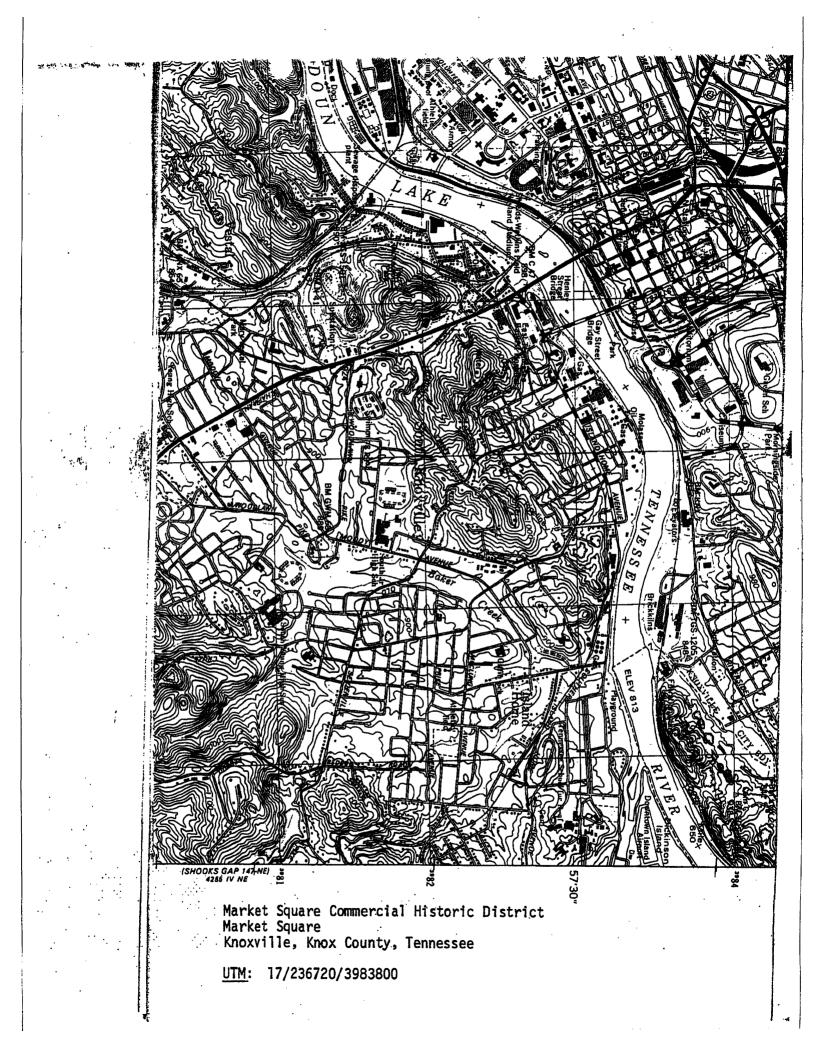
Market Square Commercial Continuation sheet Historic District Item number 10 Page 2

VERBAL BOUNDARY:

The district is roughly bounded on the north by Wall Avenue, on the east by an alley, on the south by Union Avenue and on the west by an alley. Also included in the district are the Union Building at 406-418 Union Avenue and the Arnstein Building on the southwest corner of Market Street and Union Avenue. The nominated area includes an architecturally and historically cohesive district whose boundaries are defined by new construction and vacant land.

OMB No. 1024~0018

Exp. 10-31-84



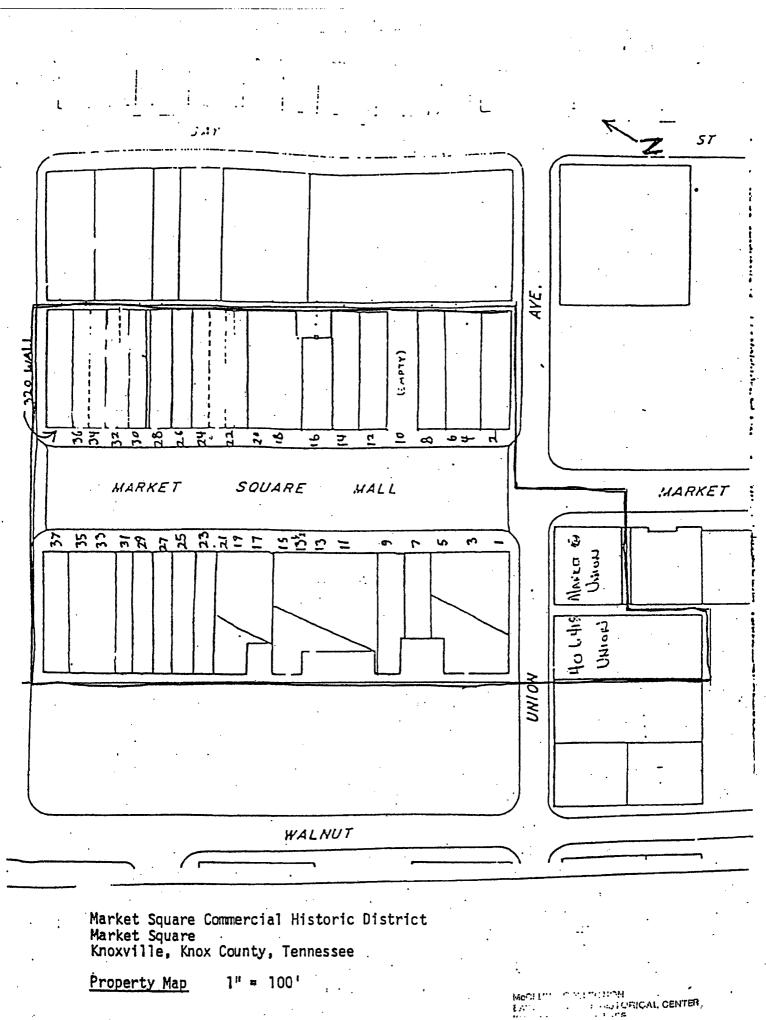
Market Square Commercial Historic District Market Square, Union to Wall Knoxville, Knox County, Tennessee Photo: Tennessee Valley Authority Knoxville, Tennessee Neg: Same Date: March 1984 East elevations facing west.

1 of 36

and the second second

•

-



EAT -


· · · · · ·




• • •

•

Market Square Commercial Historic District Arnstein Building (Union @ Market) and Union Building (406-418 Union Knoxville, Knox County, Tennessee Photo: Christine Campbell and John James Neg: Metropolitan Planning Commission Knoxville, Tennessee Date: July 1984 North elevations facing southwest # 2 of 36



Market Square Commercial H._coric District Kern Building, 1-3 Market Square Knoxville, Knox County, Tennessee Photo: Tennessee Valley Authority Knoxville, Tennessee Neg: Same Date: March 1984 East elevation, facing west #3 of 36



.