UNITED STATES DEPARTMENT OF THE INTERIOR NATIONAL PARK SERVICE

#### NATIONAL REGISTER OF HISTORIC PLACES **INVENTORY -- NOMINATION FORM**

FOR FEDERAL PROPERTIES

FOR NPS USE ONLY

DATE ENTERED

RECEIVED OCT 1 0 1979

LATE ENTERED JUN 1 7 1981

SEE IN	ISTRUCTIONS IN HOW T			·	
NIANAE	TYPE ALL ENTRIES C	COMPLETE APPLICABI	LE SECTIONS		
NAME	,				
HISTORIC	aguirite.	<b>a</b>			
Jacob Riis/Pa	rk Historic District	(Gateway NRA)			
Jacob Riis Pa	rk				
LOCATION					
STREET & NUMBER					
Rockaway Beac	h Boulevard		NOT FOR PUBLICATION		
CITY, TOWN	kawan Paint un		CONGRESSIONAL DISTRICT		
New York STATE	<u> </u>	VICINITY OF CODE	11 COUNTY	CODE	
New York		36	Oueens	81	
CLASSIFICA	ATION				
CATEGORY	OWNERSHIP	STATUS	PRESI	ENT USE	
_XDISTRICT	_XPUBLIC	X.OCCUPIED	AGRICULTURE	MUSEUM	
BUILDING(S)	PRIVATE	UNOCCUPIED	COMMERCIAL	XPARK	
STRUCTURE	вотн	WORK IN PROGRESS	EDUCATIONAL	PRIVATE RESIDENCE	
SITE	PUBLIC ACQUISITION	ACCESSIBLE	ENTERTAINMENT	RELIGIOUS	
OBJECT	IN PROCESS	X.YES: RESTRICTED	GOVERNMENT	SCIENTIFIC	
	BEING CONSIDERED	YES: UNRESTRICTED	INDUSTRIAL	TRANSPORTATION	
		NO	MILITARY	OTHER:	
AGENCY				,	
REGIONAL HEADQUAR					
	Service, North Atla	entic Regional Off	ice		
STREET & NUMBER					
15 State Stre	<u>et                                     </u>	······································	STATE		
_		VICINITY OF			
Boston			Mass.		
FOCULION	OF LEGAL DESCR	IL HOM			
COURTHOUSE,	-0				
REGISTRY OF DEEDS, ET	Queens County Cou	ırthouse			
STREET & NUMBER					
CITY, TOWN	45th Avenue		STATE		
CITT, TOWN	37 371				
DEDDECENT	New York	INC CLIDVE'VC	New York		
KEPKESEN I	TATION IN EXIST	ING SURVE 15			
TITLE Tony W.	Wrenn, "General Hist		a Bay, Breezy Poi	nt, and	
DATE	Staten ISTAL	nd Units," GATE			
9/31/75		FEDERAL _X	STATECOUNTYLOCAL		
DEPOSITORY FOR					
SURVEY RECORDS	NAR				
CITY, TOWN			STATE		

## 7 DESCRIPTION

#### CONDITION

**CHECK ONE** 

**CHECK ONE** 

\_\_EXCELLENT

\_\_FAIR

\_\_DETERIORATED

\_UNEXPOSED

\_\_UNALTERED

CORIGINAL SITE

MOVED DATE

#### DESCRIBE THE PRESENT AND ORIGINAL (IF KNOWN) PHYSICAL APPEARANCE

The Jacob Riis Park Historic District comprises three significant recreational buildings constructed between 1932-1937. These buildings are the core structures of Jacob Riis Park, now a unit of Gateway National Recreation Area, Queens County, New York. Jacob Riis Park (220 acres) occupies a mile-long section of the Rockaway Peninsula. Aside from swimming and sunbathing, the park provides other recreational activities such as fishing, hiking, boating, limited biking, and playing fields.

The Bathing Pavilion (HS 606), a massive structure commonly known as the Bathhouse, is a roughly T-shaped brick masonry building which consists of a rectangular, singlestory unit built in 1932 and enlarged by a long two-story addition on the south built in 1936-37. The earlier section is composed of a rectangular open court enclosed by high brick walls on the north, east, and west, and by the two-story addition on the south. In the center of the north wall there is a single-story projection which provides the entrance to the bathhouse and also houses bathhouse facilities. Its front is faced with a long arcade supported by corinthian pillars and topped with two octagonal turrets. Within the arcade there are pairs of double doors topped with fanlight transoms and separated by booths which provide entry into the vestibule of the locker area. This projection is covered with an asphalt shingled gable roof. The locker area, which is not covered, is divided into a women's area on the west and a men's area on the east. There are 10,000 simple wooden cabanas in this inner court. Passageways lead from each of these areas out onto the promenade through the southern addition. There are two identical single-story, rectangular brick buildings located on the southeast and southwest corners of this inner court. The eastern building houses a garage; and the western contains office space. The architects for this portion of the bathhouse were Stoughton and Plonck. In 1936 and 1937 the bathhouse was enlarged by the New York City Department of Parks. Clinton Lloyd was the chief of architectural design and Aymar Embury, II, was the architectural consultant for the Marine Parkway projects. The ocean side of the bathhouse is a long, two-story brick structure with concrete trim dominated by two octagonal four-story towers. The central area, projecting between the two towers, consists of an arcade supported by round concrete columns. Above the arcade is a rectangular concrete bay with rounded corners, a flat roof, and glass block windows, which contains a restaurant. On either side of this central projection, there are four rectangular, single-story projecting bays. The inner bays provide access to the locker courts; the outer bays contain the umbrella and deck chair concessions. There are symmetrical stairways on either side of these projections which lead up to a sun deck. Extending to the east and west of the central area, there are symmetrical two-story wings with gable roofs which terminate in square wings with hip roofs. The end wings contain refreshment bars on the ground level. The windows at the second story level are all glass The concession booths and the refreshment bars are indicated by steel-lettered signs mounted above the windows.

The two Central Mall Buildings (HS603 and 604), constructed in 1936-37, are twin brick and tile masonry buildings with concrete trim which face each other across the southern end of the mall. Both buildings consist of a square, two-story block (flanked by one-story wings) connected to a rectangular, single story wing to the south by a single

#### 8 SIGNIFICANCE

PERIOD	AF	REAS OF SIGNIFICANCE CH	IECK AND JUSTIFY BELOW	
PREHISTORIC	ARCHEOLOGY-PREHISTORIC	COMMUNITY PLANNING	LANDSCAPE ARCHITECTURE	RELIGION
1400-1499	ARCHEOLOGY-HISTORIC	CONSERVATION	LAW	SCIENCE
1500-1599	AGRICULTURE	ECONOMICS	LITERATURE	SCULPTURE
1600-1699	<b>X</b> ARCHITECTURE	EDUCATION	MILITARY	SOCIAL/HUMANITARIAN
1700-1799	ART	ENGINEERING	MUSIC	THEATER
1800-1899	COMMERCE	EXPLORATION/SETTLEMENT	PHILOSOPHY	TRANSPORTATION
<b>X</b> .1900-	COMMUNICATIONS	INDUSTRY	POLITICS/GOVERNMENT	X_OTHER (SPECIEV)
		INVENTION		Urban Planning Recreation
SPECIFIC DAT	ES 1932-1937	BUILDER/ARCH	III LOI	, Stoughton & Plonck

#### STATEMENT OF SIGNIFICANCE

The buildings which comprise the Historic District--especially the Bathhouse--are excellent examples of recreational architecture of the early 1930's. They are the central structures in a fine example of public park design and community planning during the 1920's and 1930's. Also, Jacob Riis Park was completed through the Work Progress Administration, a Federal relief program of the Roosevelt Administration during the Depression. Therefore, it is associated with this important social and government program.

The Main Bathhouse is a good example of Art Deco design adapted to architecture. The Art Deco style, characterized by streamlined geometric shapes and occasional polychrome patterns, was particularly concentrated in New York City. The grounds at Jacob Riis were extensively landscaped to include ample recreational facilities among a setting of about 20,000 trees and 50,000 shrubs. Julius Burgevin, the landscape architect, included plantings of Japanese black pines, sea holly, bayberry, beach plum, as well as beach grass in his landscaping. The buildings and grounds, which have survived relatively unaltered since 1937, remain good examples of prevalent aesthetic design during the 1930's.

Although the development of the District as a city planned park begins in the early 1920's, the historical significance of the District derives from the implementation and construction of the park during the 1930's. Labor costs were funded through the Works Progress Administration. WPA projects in New York, including the nation's largest project, LaGuardia Airport, provided temporary relief for the city's unemployed.

As well as the district's association with a major innovation in public policy, the district is also associated with Robert Moses, the influential New York City Commissioner of Parks. In 1936, under Moses's direction, the bathhouse was enlarged, a mall was constructed, two semicircular buildings housing concessions and other facilities were erected, and new recreational facilities were added. A sixty-two acre parking lot located north of the bathhouse, was completed. With a 14,000 car capacity, it was the largest in the world at the time. Nearby the new Marine Parkway Bridge, another Moses project, was finished giving a new access route to the seashore park.

Jacob Riis Park officially opened on July 3, 1937. It was maintained by the City of New York until 1972 when the park was acquired by the National Park Service with the creation of the Gateway National Recreation Area.

### 9 MAJOR BIBLIOGRAPHICAL REFERENCES

General History of the Jamaica Bay, Breezy Point and Staten Wrenn, Tony: Gateway National Recreation Area, New York, NY Island Units. (n.p., 1975). 10 GEOGRAPHICAL DATA ACREAGE OF NOMINATED PROPERTY less than 1 acre & acres see phone report Dee Continuation Sheet received 10/16/1980 A 1 1 8 | | 5 | 9 5 | 0 0 0 d 4 4 9 0 8 8 0 ZONE NORTHING D VERBAL BOUNDARY DESCRIPTION see scale map rec'd LIST ALL STATES AND COUNTIES FOR PROPERTIES OVERLAPPING STATE OR COUNTY BOUNDARIES STATE CODE COUNTY CODE STATE CODE COUNTY CODE TIFORM PREPARED BY NAME / TITLE Ricardo Torres-Reyes, NARO ORGANIZATION DATE North Atlantic Region STREET & NUMBER 15 State Street STATE Boston Mass **CERTIFICATION OF NOMINATION** STATE HISTORIC PRESERVATION OFFICER RECOMMENDATION NO\_ STATE HISTORIC PRESERVATION OFFICER SIGNATURE In compliance with Executive Order 11593, I hereby nominate this property to the National Register, certifying that the State Historic Preservation Officer has been allowed 90 days in which to present the nomination to the State Review Board and to evaluate its significance. The evaluated level of significance is FEDERAL REPRESENTATIVE SIGNATURE FOR NPS USE ONLY I HEREBY CERTIFY THAT THIS PROPERTY IS INCLUDED IN THE NATIONAL REGISTER DATE ATTEST: DATE KEEPER OF THE NATIONAL REGISTER GPO 899-214

American Guide Series: New York City Guide (New York, Random House, 1939)

Form No. 10-300a (Rev. 10-74)

## UNITED STATES DEPARTMENT OF THE INTERIOR NATIONAL PARK SERVICE

# NATIONAL REGISTER OF HISTORIC PLACES INVENTORY -- NOMINATION FORM

FOR NPS USE ONLY
RECEIVED OCT 1 0 1979

JUN | 7 198|
DATE ENTERED

**CONTINUATION SHEET** 

ITEM NUMBER 7

PAGE two

story, semicircular wing. The northern sections have full, recessed porticoes supported by concrete columns. The semicircular wings have seven doorways with sliding steel doors separated by brick piers. Both buildings have flat concrete roofs, concrete cornices and concrete floors. The eastern building houses a cafeteria and the western building contains offices, restrooms and a small bathhouse.

Although the other small buildings in the park--maintenance shops, refreshment stands, boiler room, golf course concession stand and electrical hut--are part of the Jacob Riis Park, they do not add significance to the Historic District.

Form No. 10-300a (Rev. 10-74)

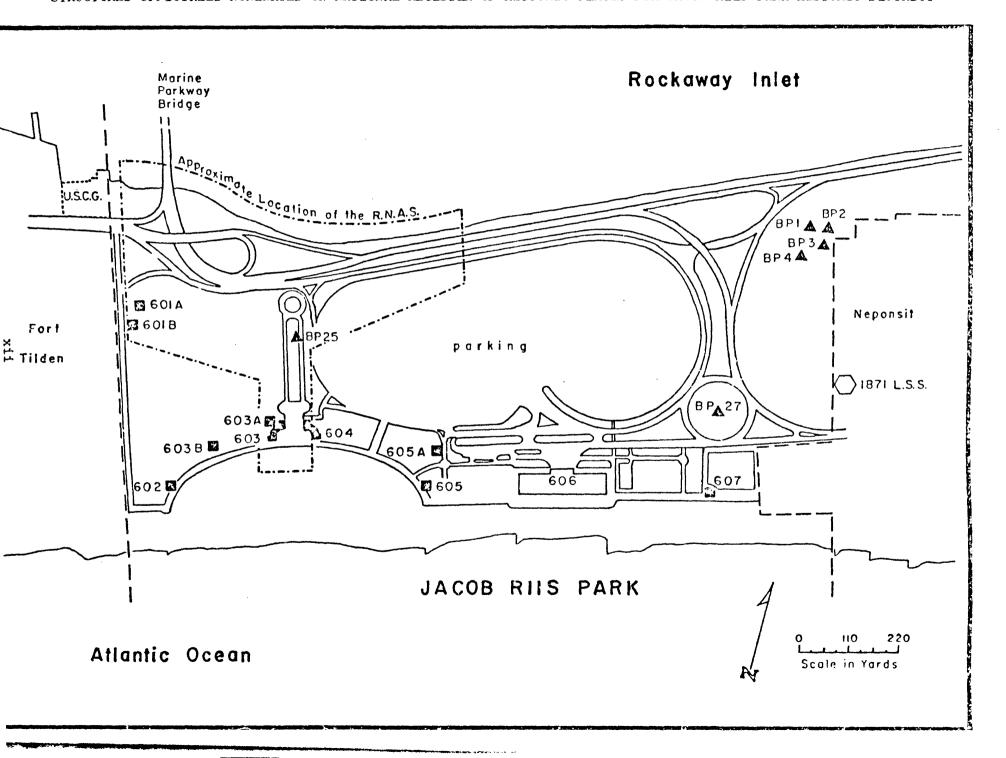
UNITED STATES DEPARTMENT OF THE INTERIOR NATIONAL PARK SERVICE

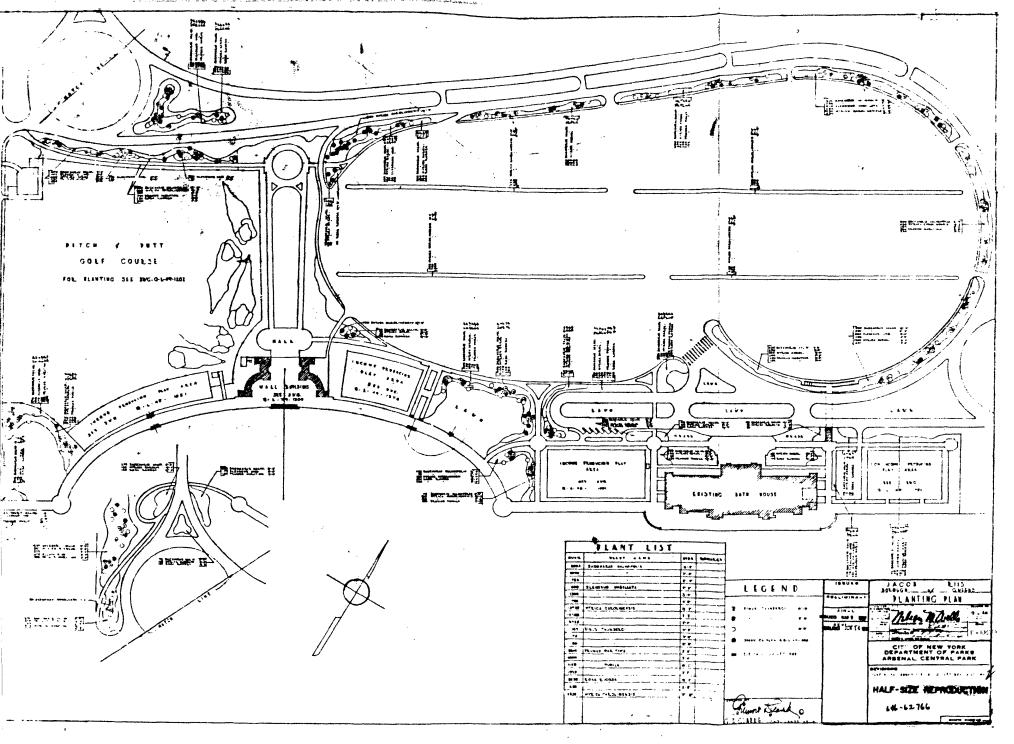
# NATIONAL REGISTER OF HISTORIC PLACES INVENTORY -- NOMINATION FORM

D 18 594 500 44 91 250

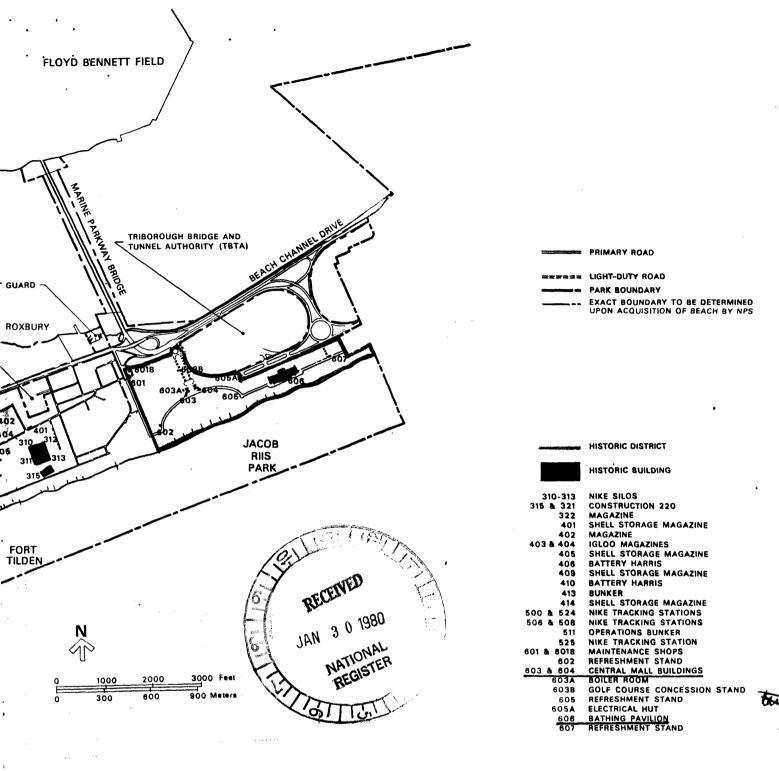
FOR NPS USE ONLY
OCT 1 6 1980
RECEIVED
DATE ENTERED JUN 1 7 1981

CONTINUATION SHEET	Jacob Riis	ITEM NUMBER 10 PAGE
UTM REFERENCES		For revisions see USGS map (returned to NR 6/11/1981)
A 18 595 655	44 91 880	
B 18 596 055	44 90 980	
c 18 594 880	44 90 380	





1937 DESIGN OF RIIS PARK PARKING LOT



amaica Bay

JUN 17 1981

## **CULTURAL RESOURCE CONCERNS**

### **BREEZY POINT**

GATEWAY NATIONAL RECREATION AREA
NEW YORK / NEW JERSEY

