PHO080411

Form 10-300 (Rev. 6-72)

Z

0

~

z

ш

ш

S

<u>Indianapolis</u>

## UNITED STATES DEPARTMENT OF THE INTERIOR NATIONAL PARK SERVICE

NATIONAL REGISTER OF HISTORIC PLACES

COUNTY

Indiana

STATE:

KNOX

DATE

18

INVENTORY - NOMINATION FORM FOR NPS USE ONLY ENTRY DATE (Type all entries - complete applicable sections) DEC 3 1 1974 1. NAME COMMON Vincennes Historic District AND/OR HISTORIC: 2. LOCATION STREET AND NUMBER: Various CITY OR TOWN: CONGRESSIONAL DISTRICT: Indiana **Vincennes** Eighth (8th) STATE COUNTY CODE CODE Indiana 18 083 Knox 3. CLASSIFICATION CATEGORY ACCESSIBLE OWNERSHIP STATUS TO THE PUBLIC (Check One) Public Yes: X District Public Acquisition: Building X Occupied Restricted ☐ Site Private In Process ☐ Structure X Unoccupied Unrestricted X Both Being Considered Object Preservation work ☐ No in progress PRESENT USE (Check One or More as Appropriate) Agricultural X Government X Park □ Transportation ☐ Comments ☐ Industrial Commercial X Private Residence Other (Specify) X Military XX Educational X Religious Mixed Use Museum ☐ Entertainment Scientific OWNER OF PROPERTY OWNER'S NAME: Various Indiana STREET AND NUMBER: RECEIVED CITY OR TOWN: STA 5. LOCATION OF LEGAL DESCRIPTION COURTHOUSE, REGISTRY OF DEEDS, ETC: NATIONAL Knox Recorders Office, Knox County Court HOuse REGISTER STREET AND NUMBER: 7th & Broadway CITY OR TOWN: STATE CODE Vincennes Indiana 18 6. REPRESENTATION IN EXISTING SURVEYS TITLE OF SURVEY: ENTRY NUMBER Indiana Historic Preservation Program & Survey FOR NPS USE DATE OF SURVEY: 1972 ☐ Federal County ☐ Local DEPOSITORY FOR SURVEY RECORDS: Indiana State Archives, Indiana State Library STREET AND NUMBER: ONLY 140 N. Senate Avenue CITY OR TOWN: STATE: CODE

7.	DESCRIPTION								
					(Check One)				
	CONDITION	☐ Excellent	Good	Fair	☐ Deteriorated	Ruins	Unexposed		
	CONDITION		(Check Or	re)		(Che	ck One)		
		Alter	red	Unaltered		☐ Moved	C' Original Site		

DESCRIBE THE PRESENT AND ORIGINAL (if known) PHYSICAL APPEARANCE

The Vincennes Historic District is bounded on the north by the Wabash River, on the east by the center line of College Avenue (formerly Hickman), on the south by the center line of Eleventh Street to the center line of Hart Street, then the center line of Hart Street south to the center line of the continuation of Eleventh Street, then southwest along the center line of Eleventh Street to the center line of Willow Street, and then on the center line of Willow Street to the Wabash.

Included within this area are several distinct sections that relate to the development of the town containing examples of different architectural styles covering over 100 years of growth.

- The site of the early Piankeshaw Indian Village: Although no physical evidence exists today, part or all of it was certainly contained within the district.
- The Riverfront area bounded on the north by the Wabash, on the east by Scott Street, on the south by First Street, and on the west by Willow: This area contains the William Henry Harrison Mansion "Grouseland", 1804 (a National Historic Landmark), the riverfront with several mid-19th Century warehouses and commercial buildings, the site of the first steamboat landing, and the George Rogers Clark National Memorial (on the National Register) near or on the site of Fort Sackville: At the eastern end of this area are two very early and historically important structures: one, the Indiana Territorial Capital Memorial (on the National Register) (moved to present location in the 1950's) which was constructed in this area in 1800, and second, a newly discovered French Creole Cottage, The Brouillet House (c. 1790). The site of Fort Knox I (1787) is located in this area. Elihu Stout's Print shop was located near the original site of the Territorial Capital which was originally in this area. The Indiana Gazette, later the Western Sun, the first Indiana newspaper, began operation in this office near the original location of the capital in 1804. A reproduction Stout's Shop has been included in the Territorial Capital State Memorial. Vincennes University, the oldest institution of higher learning west of the Alleghenies and north of the Ohio River was originally located on the riverfront not too far from "Grouseland". Established in 1801 as Jefferson Aca-demy, in 1806 they requested and received part of the one township that congress had granted for higher education in Indiana in 1804. University, now located northeast of the district, houses the collections of the Vincennes Library Company established in 1806.
- 3. Old French Town, bounded on the north by the Wabash, on the east by Broadway, on the south by Eighth Street, and on the west by Willow: The area contains the heart of the early French settlement, St. Francis Xavier Catholic Church (recommended for nomination to the National Register) constructed from 1826 to 1840 in the Greek Revival style. The typical French style house, the verandah running the length of the house on both sides, can still be found in this area, although many have been torn down or altered beyond recognition. As the French' influence declined after 1800, the area was claimed by Americans who

21-Yorm 10-300 CEIVED

NE

UNITED STATES DEPARTMENT OF THE INTERIOR NATIONAL PARK SERVICE

## NATIONAL REGISTER OF HISTORIC PLACES INVENTORY - NOMINATION FORM

TATE	
Indiana	
OUNTY	
Knox	
FOR NPS US	E ONLY
ENTRY NUMBER	DATE
DEC 3	1 1974

(Continuation Sheet)

(Number all entries) DESCRIPTION CONTINUED (2) then built homes in the period style. The French influence can be seen in a number of houses constructed well into the 19th century.

4. The Court House area bounded on the north by Sixth Street, on the east by Hart Street, on the west by Main Street and on the south by Tenth Street: The construction of the present Knox County Court House in 1873 prompted the building of a number of fine home; mostly done with Italinate

influence, near the new seat of local government.

5. The downtown commercial area, bounded on the north by Second Street, on the east by Busseron, on the south by Eleventh Street, and on the west by Vigo Street: Main Street and Sixth Street are the central avenues of the downtown area. Some shops on Main Street between First Street and Second Street have had their fronts renovated to give the appearance of Colonial America, but many features of the buildings still exhibit the styles of the late 1800's. Classic Revival Architecture influenced the construction of several structures on Second Street. The Old State Bank (c. 1835) (a State Memorial on the National Register) and the Abner T. Ellis Mansion both reveal this style. Very little new construction has taken place on Main Street since the latter part of the 19th century and it clearly retains its architectural unity.

by College, on the south by Eleventh, and the west by Broadway: This area exhibits no especially prominent feature or structure, but is composed of a number of structures that illustrate an architectural and cultural unity. Sixth Street west of Broadway has a number of fine residential homes of the Anglo-Italian mode mixed here and there with

composite style houses.

The following key structures illustrate the character of the district:

1. The Brouillet HOuse, 509 N. First Street, (c. 1790): A French Canadian Colonial House with vertical hewn logs with bousillage between "poteaux sur sol", approximately 35' x 25'. Original four room house has had a lean-to added to rear. The exterior has been covered with clapboard and it was remodeled before the turn of the century.

2. The Indiana Territorial Capital State Memorial (c. 1800) (on the National Register): This two story, Federal folk construction, wood building with a gallery, was originally located closer to the center of town but has been relocated near the University. Although it has been moved at least three times, the Territorial Capital has been restored and carefully placed to retain much of its significance.

3. The Ellis Mansion, 111 North Second Street: (C. 1830) Classic Revival Architecture. Roman Doric stone columns support the entablature of stone with a semicircular window in the Roman tradition. This building is maintained in excellent condition and is the present home of the Harmony Society.

 Lacy House (present owner) - 314 South Third (c. 1840): French Colonial influence. One story wood frame with gallery across front.

Original shutters and siding. Later wing at rear.

5. Dunn House - 815 & 817 Busseron Street (1847): Federal Style one

Form 10-300a (July 1969)

## UNITED STATES DEPARTMENT OF THE INTERIOR NATIONAL PARK SERVICE

## NATIONAL REGISTER OF HISTORIC PLACES INVENTORY - NOMINATION FORM

(Continuation Sheet)

STATE	
Indiana	
COUNTY	
Knox	
FOR NPS USE ON	NLY
ENTRY NUMBER	DATE
DEC 3	1 1974

(Number all entries) DESCRIPTION CONTINUED (3)

story brick duplex. Wood addition not part of original building but blends well with brick. Restored in the late sixties to its present condition which is certainly close to the original. It is currently being used as a duplex residence.

6. Summers House (present owner) 827 North Eighth Street (c. 1859-1866): Classic Revival. One story brick with hip roof. Exterior restored. Wood rear addition enhances the structure. Excellent example of classic facade with massive recessed entrance. The dormer is a later addition.

7. Fyfield House, 416 South Fifth Street (1860): Classic Revival. Brick one story with later rear additions. Front door opening is a fine example of Classic Revival with semicircle window above and slender columns at side of opening. Windows and doors were changed during an extensive remodeling around the turn of the century.

8. Grannan House (present owner), 825 Busseron Street (c. 1870):
Italinate two story brick. Excellent example of this style. As
originally built. The original iron fence and stone retaining wall
are extant.

9. Knox County Court HOuse, 7th and Busseron Streets (1873): "Norman Style". Newly restored. Exterior of stone with four impressive towers, each different in detail. A masterpiece of stone masonry work and roof details.

10. Cauthorn House, 506 N. Third Street (c. 1874): Two story brick Italinate on original lot with original fence. Rear is an addition to original square plan. Front porch remodeled. Interior is as originally built except for removal of rear stairway.

11. Gimble-Bond Store, 200 N. Main Street (1879): Two story brick example of extreme ornate Italinate as used for commercial store facades. Windows have been closed. This is on the site of the first Gimble's store (c. 1842).

12. Rabb House, 524 Broadway (c. 1880-1890): Massive Italinate two story brick. A new porch enhances the beauty of lovely example of this period. Interior plaster, molding and details preserved as originally built.

13. East side of Main Street between First and Second Streets: storefronts have been renovated to give the appearance of a Colonial Style structure, but exterior features of the building above street level are good examples of Renaissance architecture.



PERIOD (Check One or More as	Appropriate)		
Pre-Columbian	16th Century	18th Century	20th Century
☐ 15th Century	☐ 17th Century	X 19th Century	
SPECIFIC DATE(S) (If Applicab	le and Known)		
AREAS OF SIGNIFICANCE (Ch	eck One or More as Approp	oriate)	
Abor iginal	X Education	X Political	Urban Planning
☐ Prehistoric	☐ Engineering	Religion/Phi-	Other (Specify)
Historic	▼ Industry	· losophy	
☐ Agriculture	☐ Invention	☐ Science	
Architecture	□ Landscape	☐ Sculpture	
☐ Art	Architecture	X Social/Human-	
Commerce	★ Literature	itarian	
☐ Communications	Military	[ Theater	
Conservation	☐ Music	X Transportation	-

STATEMENT OF SIGNIFICANCE

Vincennes had one of the oldest and largest of the French Forts in Indiana and as such is perhaps one of the oldest continuously inhabited areas in the state. An early Piankeshaw Indian Village spread out along the edges of the Wabash was there to greet the early French trappers and hunters who explored the area at the beginning of the 1700's. The French settled the area, married with the Indians, and brought protection in the form of a military fort by 1733.

Thirty years later, in 1763, England gained control of the settlement for a period of some sixteen years. However, British influence on the town has been slight.

In 1779, George Rogers Clark captured Vincennes for the American cause which in turn contributed to the addition of much of the area which became the Old Northwest Territory to the United States. By this time, Americans had begun to cross over the Alleghenies and into the Wabash Valley. By 1800, they had taken over much of Vincennes and French influence slowly blended with American traditions.

From 1800 to 1813, Vincennes was the capital of the Indiana Territory, and William Henry Harrison, Governor of the Territory from 1800 to 1812, built his house "Grouseland" in 1804 and lived in it until he resigned as governor in 1812. Following the removal of the capital to Corydon in 1813, Vincennes lost some of its importance to the State and National Political scene, but continued to grow as a commercial town serving as a steamboat port and center for the farming community. It also housed Vincennes University, the first institution of higher learning west of the Alleghenies and north of the Ohio River. When the Wabash and Erie Canal bypassed the town several miles to the east, Vincennes lost some of its commercial importance and it was not until the coming of the railroad that Vincennes again became an agricultural trading center.

Vincennes was also a center of culture and learning in Indiana for many years. The institutions associated with the Catholic Church provided education to both the settlers and the Indians for years. Vincennes University operated at several locations in Vincennes and continues in the town. The Vincennes Library Company (1806), was an important effort to provide a resource for the frontier community. In 1838, Father Simon Brute brought his large library from Europe and the East to Vincennes to

MAJOR	BIBLIOGRAPHICAL R	EFERENCES	-5.4				
His	tory of Knox and	Dayiess Co	untie	5,	Chicago, The Goods	peed Publish	ing
His His Atl	<u>torical Sketches</u> as of Knox Count	of 01d Vin y, D. J. La	ke Pul	51	2-1901, Henry S. Ca Hubbard M. Smith, ishers, 1880. , Indiana to 1816,	1902.	
John	n B. Dillon, <u>His</u>	tory of Ind	liana,	18	343 Indianapolis.	1971 Indiana	ροττς.
). GEOGI	RAPHICAL DATA						
	ATITUDE AND LONGITU		William Commence N	0	LATITUDE AND LOP DEFINING THE CENTS OF LESS TH		
CORNER	LATITUDE	LONGITUE	DE .	R	LATITUDE	LONGITU	DE
NW NE SE	38° 40° 42° 38° 40° 40° 38° 41° 42° 38° 40° 42° 38° 40° 03° 40° 38° 40° 03° 40° 42° 40° 42° 40° 42° 40° 40° 40° 40° 40° 40° 40° 40° 40° 40	B7 . 31 . 87 . 32 .	31 .		Degrees Minutes Seconds	Degrees Minutes	Seconds "
APPROXI	MATE ACREAGE OF NOM			0	2	1	
LIST ALL	STATES AND COUNTIES	FOR PROPERTI			PPING STATE OR COUNTY E	OUNDABLES	
STATE:	27 - 1927 - <sup>78</sup>	in the second	CODE	- (	RECEIVE	) E	CODE
STATE:			CODE	-	NOV 15 1	974	CODE
STATE:			CODE	-	NATIONA	F	CODE
STATE:			CODE	-	REGISTE		CODE
FORM	PREPARED BY			1	VIITE.		
NAME AN					and Director of Le	wis Historic	al
ORGANIZ	ary; Rose Aimee	broz, Archi	tectur	d	consultant.	DATE	
	/incennes Univer	sity				10-1-74	
STREET	AND NUMBER:						
CITY OR	TOWN:			s	TATE		CODE
	ncennes				Indiana		18
STATE	LIAISON OFFICER CE	RTIFICATION		1	NATIONAL REGIST	ER VERIFICATIO	N
As the designated State Liaison Officer for the National Historic Preservation Act of 1966 (Public Law 89-665), I hereby nominate this property for inclusion in the National Register and certify that it has been evaluated according to the c-iteria and procedures set forth by the National Park Service. The recommended level of significance of this nomination is:  National State Local					I hereby certify that this positional Register.  Adductional Director, Office of Archeology	orleuser	~
Name  Name  Name  Title  Indiana State Liaison Officer					Date DEC 31  ATTEST:	Muita	5
Date	November 6, 19	74			Neeper of The Dec 3	National Register 1974	

Form 10-300a (July 1969)

## UNITED STATES DEPARTMENT OF THE INTERIOR NATIONAL PARK SERVICE

## NATIONAL REGISTER OF HISTORIC PLACES INVENTORY - NOMINATION FORM

STATE	
Indiana	
COUNTY	
Knox	
FOR NPS USE ONL	Y
ENTRY NUMBER	DATE
DEC 3	1 1974
	BOD - 124 /

(Continuation Sheet)

(Number all entries)

#### SIGNIFICANCE CONTINUED

further expand the cultural resources of the town and the state.

Vincennes is exemplary of many things in Indiana. Associations with the French are still visible in several structures but are most apparent in the streets laid out in the French survey system. There are archeological sites that have yet to be fully explored that certainly contain evidence of Native American, French, English and American occupation. Fort Sackville, Fort Knox I and III, a historic Indian settlement are all within this district. It also contains architectural evidence of development as a 19th century commercial center for western Indiana. The Vincennes Historic District has ties with all phases of the development of Indiana and has visible physical evidence of most of them.





S

04

SEE

## UNITED STATES DEPARTMENT OF THE INTERIOR NATIONAL PARK SERVICE

# PROPERTY PHOTOGRAPH FORM

(Type all entries - attach to or enclose with photograph)

STATE	
Indiana	
COUNTY	_
Knox	
FOR NPS USE ON	LY
ENTRY NUMBER	DATE
050 0 1 1	250

		DEC 31	1970				
1. NAME							
COMMON: Vincennes Historic District							
AND/OR HISTORIC:							
2. LOCATION		VATTLA.					
STREET AND NUMBER: 509 North 1st Street		(Si)	(3)				
CITY OR TOWN: Vincennes	17 RECEIVED OTA						
STATE: Indiana	CODE COUNTY:	Knox NOV 15	083				
3. PHOTO REFERENCE		1827 190	16 P				
PHO O CREDIT: Myron P. Boehm	. Vincennes	MACGIS	,				
DATE OF PHOTO: September 6, 10		List Bu					
NEGATIVE FILED AT:	al Library, Vincennes	University					
4. IDENTIFICATION							
DESCRIBE VIEW, DIRECTION, ETC	1 0 11 0		•				

#1413

French Canadian Colonial House, circa 1790. Vertical hewed logs with clay between "poteaux sur sol." Original house with lean-to added to rear. Exterior covered with clapboard siding. To be restored to its original design.



#### UNITED STATES DEPARTMENT OF THE INTERIOR NATIONAL PARK SERVICE

### NATIONAL REGISTER OF HISTORIC PLACES PROPERTY PHOTOGRAPH FORM

STATE	Indiana				
COUNTY	Knox	1-4			
	FOR NPS USE ON	LY			
E	NTRY NUMBER	DATE			
F	FC 3 1 1974				

	COMMON: Vincennes Historic	District	CON LITTLE OF				
	AND/OR HISTORIC:			Y			
2.	LOCATION		//Y				
	825 Busseron Street	RECEIVED	13				
	CITY OR TOWN: Vincennes	NOV 13 1974					
	STATE: Indiana	CODE COUNTY:	Knox NATIONAL	00			
3.	PHOTO REFERENCE , 18   Anox 108:						
1000	рното скерит: Myron P. Boehm, Vincennes						
	DATE OF PHOTO: September 6, 1974						
	(# A-9) Lewis Historical Library, Vincennes University						
4.	IDENTIFICATION						

Italinate two story brick. Excellent example of this style. As originally built. Original iron fence and stone retaining wa11.



S

D

Z

ш

## UNITED STATES DEPARTMENT OF THE INTERIOR NATIONAL PARK SERVICE

# PROPERTY PHOTOGRAPH FORM

(Type all entries - attach to or enclose with photograph)

Indiana	
COUNTY	OTHER DESIGNATION OF
Knox	
FOR NPS USE OF	VLY
DEC 3 1 1974	DATE

COMMON: Vincennes Historic	District				
AND/OR HISTORIC:					
LOCATION					
lst Street, between Harrison	and Scott	Streets	5 /	5111217	1
CITY OR TOWN: Vincennes			1		W
STATE:	CODE	COUNTY:	757	RECEIVED	A39
Indiana	18	1	Knox	RECE	08
PHOTO REFERENCE				NOV 15 19	14
PHOTO CREDIT: Myron P. Boehm, Vin	cennes			MOAIS	
DATE OF PHOTO: September 6, 1974				MOITA	1
DATE OF PHOTO: September 6, 1974  NEGATIVE FILED AT:  (# B-1)  Lewis Historical  IDENTIFICATION			\	NATGIST	ER /3/

#3 413

Indiana Territorial Hall, 1800. Federal folk construction. Two story wood with long gallery across front of building. Relocated to present site near University. Restored as originally built. Shutters added.



#### UNITED STATES DEPARTMENT OF THE INTERIOR NATIONAL PARK SERVICE

### NATIONAL REGISTER OF HISTORIC PLACES PROPERTY PHOTOGRAPH FORM

Indiana	
Knox	
FOR NPS USE ON	LY
ENTRY NUMBER	DATE
1 1974	

	COMMON: Vincennes His	toric District		
	AND/OR HISTORIC:			
2.	LOCATION	1	CLETTE STATE OF THE STATE OF TH	
	Main Street (old Market	Street), between 1st	and 2nd Streets	
	CITY OR TOWN: Vincennes		RECEIVED 074	6
	STATE:	CODE COUNTY:	15	COD
	Indiana	18	N Knox at	083
3.	PHOTO REFERENCE		100,50	1
	PHOTO CREDIT: Myron P. Boe	hm, Vincennes	My Cla,	7
	DATE OF PHOTO: September 6,		RI /	
	NEGATIVE FILED AT: (# B-3) Lewis Histor	rical Library, Vincenne	s University	
personal live	IDENTIFICATION		· ·	

Storefronts have been renovated to give the appearance 2nd. of a colonial style period. Exterior of the buildings are good examples of Renaissance period architecture.



S

œ

ш

ш

## UNITED STATES DEPARTMENT OF THE INTERIOR NATIONAL PARK SERVICE

## PROPERTY PHOTOGRAPH FORM

(Type all entries - attach to or enclose with photograph)

TATE Indiana

COUNTY KNOX

FOR NPS USE ONLY

ENTRY NUMBER DATE

1. NAME			DECIT		
COMMON: Vincennes Historic Dis	strict	(4)	THE		
ND/OR HISTORIC:			V	7	
2. LICATION		14.	Oan.	<b>(5)</b>	
TREET AND NUMBER: 416 South 5th Street		F B	ECENT 1974	H	
R TOWN:		1 4	NATIONAL REGISTER	1-6	
STATE:	CODE COL	JNTY:	NATIONER	17	CODE
Indiana	18	Knox	REGIST	2/	083
3. PHOTO REFERENCE					
PHOTO CREDIT: Myron P. Boehm, Vi	incennes		1160		
DATE OF PHOTO: September 7, 1974					
NEGATIVE FILED AT:				8:20117-4-10	U.S. Verreller

Lewis Historical Library, Vincennes University

(#C-6)

DESCRIBE VIEW, DIRECTION, ETC.

Fyfield HOuse, 1860. Classic revival. Brick one story with later rear additions.

#5 of 13



## UNITED STATES DEPARTMENT OF THE INTERIOR NATIONAL PARK SERVICE

## PROPERTY PHOTOGRAPH FORM

ILY
DATE

(Type all entries - attach to or enc.	lose with photograph)	ENTRY NUMBER	DATE
	rose with photography	DEC 3 1 1974	
1. NAM			
COMMON: Vincennes Historic Dist	rict		
AND/OR HISTORIC:			
2. LOCATION	-		
STREET AND NUMBER: 506 North 3rd Street	1	1	
Vincennes	15	RECEIVED	1
STATE: Indiana	CODE COUNTY:	W151914	083
3. PHOTO REFERENCE		10/1/0	
PHOTO CREDIT: Myron P. Boehm, Vine	cennes	NATION	
DATE OF PHOTO: September 7, 1974		REG	
NEGATIVE FILED AT: (#C-3) Lewis Historical L	ibrary, Vincennes	University	
4. IDENTIFICATION			
Cauthorn House, circa 1874.	Two story brick I	talinate on origina	al lot

Cauthorn House, circa 1874. Two story brick Italinate on original lot with original fence. Rear is an addition to original square plan. Front porch remodeled. Interior is as originally built except for removal of rear stairway.



#### UNITED STATES DEPARTMENT OF THE INTERIOR NATIONAL PARK SERVICE

### NATIONAL REGISTER OF HISTORIC PLACES PROPERTY PHOTOGRAPH FORM

STATE	
Indiana	
COUNTY	
Knox	
FOR NPS USE ON	LY
ENTRY NUMBER	DATE
DEC 3 1 1974	

I. NAME	Note to the	
соммом: Vincennes Historic D	)1Str1Ct	
AND/OR HISTORIC:		
2. LOCATION		- (NO.1)
Corner 2nd and Main Stre	eets	Gillian
CITY OR TOWN: Vincennes		IN ECEIVED
STATE: Indiana	CODE COUNTY:	ndx 1151974
3. PHOTO REFERENCE		LOA MAL
PHOTO CREDIT: Myron P. Boehm	n, Vincennes	LATIOTER
DATE OF PHOTO: September 7,	, 1974	NATION ER REGISTER
NEGATIVE FILED AT: (#C-5) Lewis Histo	orical Library, Vincenne	
4. IDENTIFICATION		المراق المراق
- A - A - A - A - A - A - A - A - A - A		

ornate Italinate as used for commercial store facades. Windows have been boarded.



#### UNITED STATES DEPARTMENT OF THE INTERIOR NATIONAL PARK SERVICE

### NATIONAL REGISTER OF HISTORIC PLACES PROPERTY PHOTOGRAPH FORM

STATE Indiana COUNTY Knox FOR NPS USE ONLY ENTRY NUMBER

	COMMON: Vincennes Historic District			MINIO	
	AND/OR HISTORIC:			Carly Property 8	100
2.	LOCATION		Z\>	y <	
SOLARITE	827 North 8th Street		A	RECEIVED	F5.
	CITY OR TOWN: Vincennes		SI	NOV 15 1974	
	STATE:	CODE	OUNTY:	140.	- C
	Indiana	18	Knox	NATIONAL	1.6
3.	PHOTO REFERENCE			pEG(21,p)	
	PHOTO CREDIT: Myron P. Boehm, Vincenne	S	- X.		. 7
	DATE OF PHOTO: September 7, 1974		1		*
	NEGATIVE FILED AT: (#C-9) Lewis Historical Libr	ary. Vir	ncennes Un	iversity	
4	IDENTIFICATION			<del>-</del>	

story brick with hip roof. Exterior restored as originally built. Wood rear addition enhances the beauty. Excellent example of classic facade with massive recessed entrance. Dormer a later addition.



#### UNITED STATES DEPARTMENT OF THE INTERIOR NATIONAL PARK SERVICE

## NATIONAL REGISTER OF HISTORIC PLACES PROPERTY PHOTOGRAPH FORM

STATE Indiana COUNTY Knox FOR NPS USE ONLY

(Type all entries - attach to or encl	lose with photog	raph)	DEC 9 1 197	74
1. NAME	-	DLU D I IOI		
COMMON: Vincennes Historic Dist	trict	K. C.	III	
AND/OR HISTORIC:			Kr.	
2. LOCATION		/ .		\
314 South 3rd Street		RECE		5
Vincennes		NOV 1	5 1974	and a second
STATE: Indiana	18 code	Knox REG	IONAL	083
3. 40TO REFERENCE				
DATE OF PHOTO: September 14, 1974	cennes 4			
NEGATIVE FILED AT: (#D-3) Lewis Historica	l Library, V	incennes Unive	ersity	
4. IDENTIFICATION			-	
Lacy House (present owner), cir story wood frame with gallery a	rca 1840. F	rench colonial	l influence	e. One I sidina.

Later wing at rear.




#### LINITED STATES DEPARTMENT OF THE INTERIOR NATIONAL PARK SERVICE

### NATIONAL REGISTER OF HISTORIC PLACES PROPERTY PHOTOGRAPH FORM

STATE Indiana COUNTY Knox FOR NPS USE ONLY ENTRY NUMBER

1		COMMON: Vincennes Historic Distr	ict			
STREET AND NUMBER:  2nd Street near Busseron Street  CITY OR TOWN:  Vincennes  STATE:  Indiana  TO REFERENCE  HOTO CREDIT: Myron P. Boehm, Vincennes  DATE OF PHOTO: September 6, 1974  NEGATIVE FILED AT:		AND/OR HISTORIC:			1,51112	
2nd Street near Busseron Street  CITY OR TOWN:  Vincennes  STATE:  Indiana  TO REFERENCE  HOTO CREDIT: Myron P. Boehm, Vincennes  DATE OF PHOTO: September 6, 1974  NEGATIVE FILED AT:	2.	LOCATION			S Y	14
Vincennes  STATE:  Indiana  TO REFERENCE  HOTO CREDIT: Myron P. Boehm, Vincennes  DATE OF PHOTO: September 6, 1974  NEGATIVE FILED AT:				13	RECEIVED	E
Indiana  TO REFERENCE  HOTO CREDIT: Myron P. Boehm, Vincennes  DATE OF PHOTO: September 6, 1974  NEGATIVE FILED AT:				12/	101/15 1974	» E
TO REFERENCE  HOTO CREDIT: Myron P. Boehm, Vincennes  DATE OF PHOTO: September 6, 1974  NEGATIVE FILED AT:				COUNTY:	MOA 12	E c
DATE OF PHOTO: September 6, 1974 NEGATIVE FILED AT:	-	Indiana	18		MATIONAL	100
DATE OF PHOTO: September 6, 1974 NEGATIVE FILED AT:	1	JTO REFERENCE			OFFISTER	$\sim$
NEGATIVE FILED AT:		HOTO CREDIT: Myron P. Boehm, Vince	ennes		MEGIE	13/
		DATE OF PHOTO: September 6, 1974				
			ry, Vinc	ennes Univ	ersity	

Roman Classic Revival. Roman Doric stone columns support an entablature of stone with semicircular window in Roman tradition. Building maintained in excellent condition. Present home of Harmony Society. Unfortunate Bar Room addition on right. Rear corner of Old State Bank Building.



## UNITED STATES DEPARTMENT OF THE INTERIOR NATIONAL PARK SERVICE

## PROPERTY PHOTOGRAPH FORM

(Type all entries - attach to or enclose with photograph)

STATE	
Indiana	1
COUNTY	1
Knox	
FOR NPS USE ONL	-Υ
ENTRY NUMBER	DATE
DEC 3 1 1974	

соммом: Vincennes Historic	District	
AND/OR HISTORIC:		
2. LOCATION	. 20100	
STREET AND NUMBER:	Vientra V	
Square bounded by 7th, Bus	eron, 8th and Broadway Streets.	1
CITY OR TOWN:	11.7	. \
Vincennes	RECEIVED	100
STATE:		Co
Indiana	18 COUNTY: 21-1 NOV 15 1974	08
3. PHOTO REFERENCE		
PHOTO CREDIT: Myron P. Boehm	Vincennes NATIONAL	
DATE OF PHOTO: September 6,	1974 REGISTER	10-1-1-1
NEGATIVE FILED AT:	KY	
(#B-7) Lewis Historica	Library, Vincennes University	
4. IDENTIFICATION	CISTAL AL MOSIMOS SHITTERS (S)	

#11 413

Knox County Court HOuse, 1873. "Norman style". Newly restored.\* Exterior of stone with four impressive towers, each different in detail. A master-piece of stone masonry work and roof details \* Restored by James Associates, H. Roll McLaughlin



5

## UNITED STATES DEPARTMENT OF THE INTERIOR NATIONAL PARK SERVICE

# PROPERTY PHOTOGRAPH FORM

(Type all entries - attach to or enclose with photograph)

STATE	22 10 12 - 10 10 10 10 10 10 10 10 10 10 10 10 10
Indiana	
COUNTY	
Knox	
FOR NPS USE ON	LY
ENTRY NUMBER	DATE
DEC 3 1 19/19	

	COMMON: Vincennes Historic District			21/12/	157.01	Solowan
	AND/OR HISTORIC:		_ <	CT CE		ACCURATE TO THE PARTY OF THE PA
2.	LOCATION		-/N	Y Y	$\mathcal{N}$	
	813-817 Busseron Street		Fil	RECEIVED	[5]	
	CITY OR TOWN: Vincennes			NOV 15 1974	F	
	state: Indiana	CODE 18	COUNTY	KnoxTIONAL REGISTER		083
3.	PHOTO REFERENCE			BEGIA,		
	рното сверит: Myron P. Boehm, Vincenne	es				
	DATE OF PHOTO: Spetember 6, 1974					
	NEGATIVE FILED AT:  (A-8) Lewis Historical Library,	Vinc	ennes I	Iniversity		

#12 413

Dunn House (Duplex), 1847. Federal style one story brick. Wood addition not part of original building but blends well with brick. Restored as originally built.\* Original stone retaining wall.

\* By H. Roll McLaughlin



#### UNITED STATES DEPARTMENT OF THE INTERIOR NATIONAL PARK SERVICE

### NATIONAL REGISTER OF HISTORIC PLACES PROPERTY PHOTOGRAPH FORM

STATE	-
Indiana	
COUNTY	
Knox	
FOR NPS USE ON	LY
ENTRY NUMBER	DATE
DEC 3 1 1974	

	COMMON: Vincennes Historic Distr	ICT	- 317	****
_	AND/OR HISTORIC:	/	S HILL OF	
2.	LOCATION			
	STREET AND NUMBER:	1/1	167 00	
	524 Broadway Street	13	-ECEIVED	7
	CITY OR TOWN:	H	REC 1074	-
	Vincennes	[7]	RECEIVED PARTY	6
	STATE:	CODE COUNTY:	NOV TONAL WATIONAL	C
	Indiana	18 Knox	ATIONAR A	/ 08
3.		1000	NACISTER /	
	PHOTO CREDIT: Myron P. Boehm, Vince	ennes		
	DATE OF PHOTO: September 24, 1974	1	189	
	NEGATIVE FILED AT:			
	(#F-2) Lewis Historical Lil	mary Vincennes II	niversity	
	IDENTIFICATION	<del>~~~~~~~~~~~~~~~~~~~~~~~~~~~~~~~~~~~~~</del>	maver sa cy	

molding and details preserved as originally built.

Form No. 10-301 Rev. 7-72

## UNITED STATES DEPARTMENT OF THE INTERIOR NATIONAL PARK SERVICE

# NATIONAL REGISTER OF HISTORIC PLACES PROPERTY MAP FORM

STATE	Indiana	
COUNTY	Knox	
	FOR NPS USE	ONLY
E	NTRY NUMBER	DATE
	DEU 3	7 121-4

(Type all entries - attach to or	enclose with map)	DE DE	U 3 1 1974
1. NAME	778		La Priz Briz
COMMON: Vincennes Historic	District		
AND/OR HISTORIC:			
2. LOCATION			
STREET AND NUMBER:			
Various			
CITY OR TOWN:			
Vincennes			
STATE:	CODE COUNTY		co
Indiana	18	Knox	083
3. MAP REFERENCE			
SOURCE:		112	
Zoning Ordinance Map		1.	41
SCALE: /" = 475'		V _	/ '
DATE: 1934	12	RECEIVED	8
4. REQUIREMENTS	72		i i
TO BE INCLUDED ON ALL MAPS		NOV 15 197	4
<ol> <li>Property broundaries where required.</li> </ol>	11-	11011319/	4
2. North arrow.	/	NATIONAL	Lin
<ol><li>Latitude and longitude reference.</li></ol>	+	REGISTER	.4./
	\	ON WEGISTER	1.1



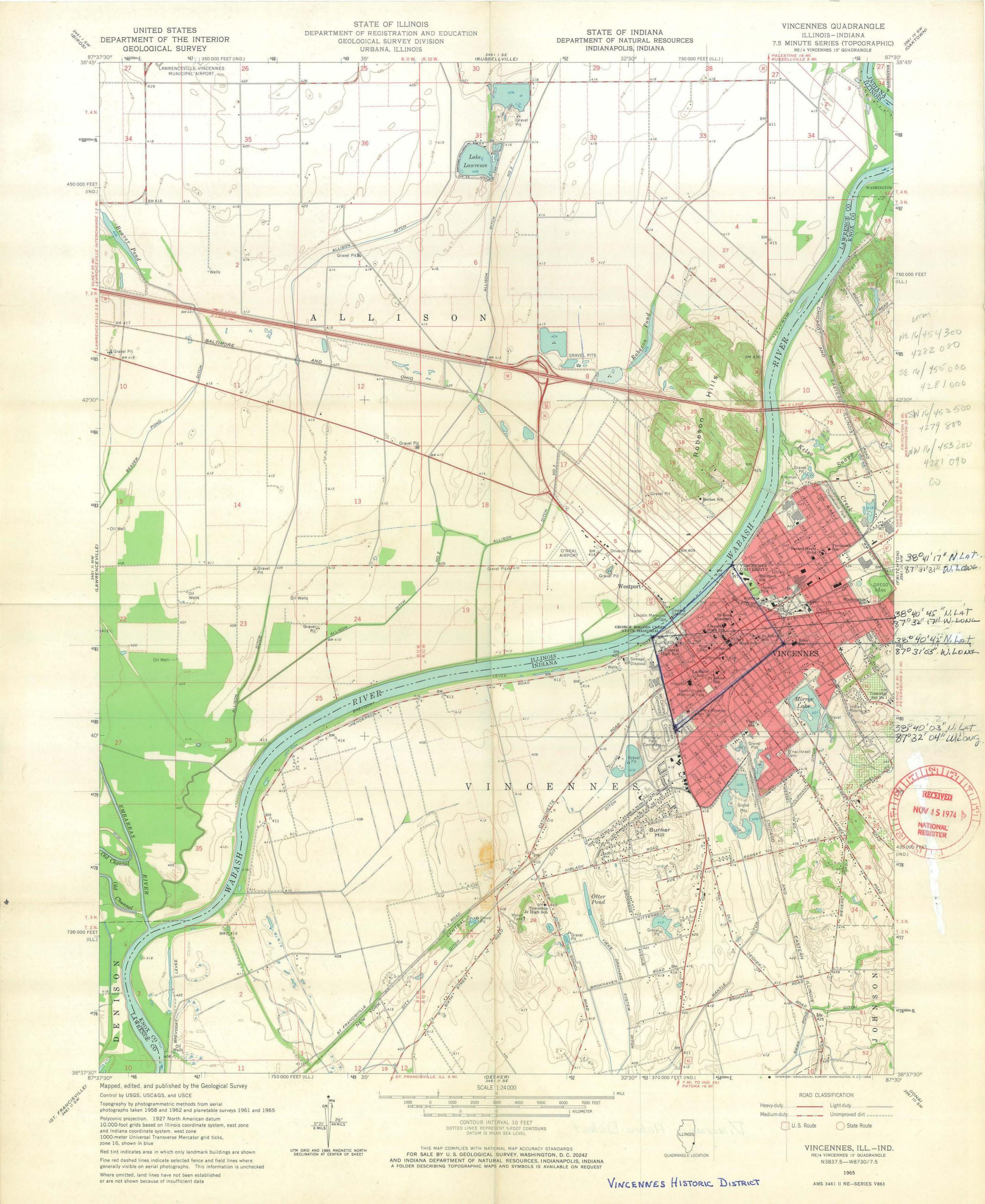
Form No. 10-301 Rev. 7-72

#### UNITED STATES DEPARTMENT OF THE INTERIOR NATIONAL PARK SERVICE

### NATIONAL REGISTER OF HISTORIC PLACES PROPERTY MAP FORM

Indiana	
Knox	
FOR NPS USE ONL	Y
ENTRY NUMBER	DATE
DEC 3 1 191	4

(Type all entries - attach to or e	enclose with map)	DEC 3 1 19/14
I. NAME		
common: Vincennes Historic Distr	rict	
AND/OR HISTORIC:		
LOCATION		
STREET AND NUMBER:		
Various		
CITY OR TOWN:		
Vincennes		
STATE:	CODE COUNTY:	co
Indiana	18 Knox	11011
. MAP REFERENCE		(S)
SOURCE:		
U.S.G.S. 7.5 Series, Vincennes,	Ill. Ind. Quadrang]	VEL DECOM
SCALE: 1:24000	7	- CEIVED
DATE: 1965	1.	Alou F
. REQUIREMENTS		15 1971
TO BE INCLUDED ON ALL MAPS		No.
<ol> <li>Property broundaries where required.</li> </ol>		NATIONAL
2. North arrow.	13	REGISTER 6
<ol><li>Latitude and longitude reference.</li></ol>		$\vee$
		Common Co
<b>\$</b> (	U.S. GOVERNMENT PRINTING OFFICE	: 1973-729-148/1841 24



## National Register of Historic Places

### Note to the record

Additional Documentation: 2014

# UNITED STATES DEPARTMENT OF THE INTERIOR NATIONAL PARK SERVICE

# NATIONAL REGISTER OF HISTORIC PLACES EVALUATION/RETURN SHEET

REQUESTED ACTION: ADDITIONAL DOCUMENTATION
PROPERTY Vincennes Historic District NAME:
MULTIPLE NAME:
STATE & COUNTY: INDIANA, Knox
DATE RECEIVED: 8/12/13 DATE OF PENDING LIST: DATE OF 16TH DAY: DATE OF 45TH DAY: 9/28/13 DATE OF WEEKLY LIST:
REFERENCE NUMBER: 74000022
NOMINATOR: STATE
REASONS FOR REVIEW:
APPEAL: N DATA PROBLEM: N LANDSCAPE: N LESS THAN 50 YEARS: N OTHER: N PDIL: N PERIOD: N PROGRAM UNAPPROVED: N REQUEST: Y SAMPLE: N SLR DRAFT: N NATIONAL: N
COMMENT WAIVER: N
✓ ACCEPTRETURNREJECTDATE
ABSTRACT/SUMMARY COMMENTS:
Additional documentation revises district's Period of Significance to 1787-1955 and provides a new inventory
RECOM./CRITERIA Accept Additional documentation  REVIEWER Patrick Andrew DISCIPLINE Historian  TELEPHONE DATE 9/27/2013
DOCUMENTATION see attached comments Y/N see attached SLR Y/N
If a nomination is returned to the nominating authority, the nomination is no longer under consideration by the NPS.

#### United States Department of the Interior **National Park Service**

#### **National Register of Historic Places Continuation Sheet**

Name of Property Additional documentation, Vincennes Historic District County and State Knox County, Indiana Name of multiple property listing (if applicable)

Section number

Page 1

#### Vincennes Historic District - Resource Count, Additional Documentation

The official documentation for the Vincennes Historic District on file at the NPS states that the district encompasses 1,087 resources. It is unknown how that figure was determined, since the documentation did not include a comprehensive list of resources. Based on the attached inventory, the district includes the following resources:

1,161 Contributing buildings 405 Non-contributing buildings 5 Contributing sites 9 Contributing structures

6 Non-contributing sites 5 Non-Contributing structures

37 Contributing objects

3 Non-contributing objects

1,212 Contributing

419 Non-contributing

205 vacant and parking lots are included in the attached inventory, for locational purposes, but are not included in the resource count. Only primary buildings are included in the count (no garages or temporary buildings such as yard sheds). Buildings that have been demolished since the inventory was first completed in 1997 have been included and noted in the attached inventory for locational purposes, but they were not counted in the above tally.

The non-contributing buildings are either too recent (post-1955 - see significance section), or have been too altered to contribute. Non-contributing buildings have lost historical feeling through application of siding that obscures detail, re-sizing of window openings, additions that compromise the historic form, removal of historic elements, or, a combination of the above. The net result is that these buildings are unable to convey their time and place in the development of Vincennes.

Vincennes Historic District - Statement of Significance, Additional Documentation (based on March 1997, Knox County Interim Report, by Indiana Division of Historic Preservation / Historic Landmarks Foundation of Indiana)

The purpose of this document is to expand the period of significance of the Vincennes Historic District. Additionally, this submittal includes a comprehensive inventory of every resource within the boundaries of the district as-listed. Listed in the National Register of Historic Places in 1974, the district encompasses much of the town's area. The district includes the oldest, continuously inhabited land in Indiana beginning with the Piankeshaw Indian Village. Locally the district can be divided into five different areas: the Riverfront area; Old French Town; the Courthouse area; the Downtown Commercial area; and a residential area.

The period of significance indicated in the original nomination includes check boxes for 18th Century, 19th Century, and 20th Century. Based on more current policies and approaches to the period of significance concept, this document establishes the period of significance as c.1787 (date of Fort Knox, deposits of which are known to exist in the district) - 1955. It should be noted that although the date c.1787 is cited here,

### United States Department of the Interior National Park Service

#### **National Register of Historic Places Continuation Sheet**

Name of Property Additional documentation, Vincennes Historic District

County and State Knox County, Indiana

Name of multiple property listing (if applicable)

Section number 8

Page 2

Vincennes undoubtedly could yield data as far back as c.1732 (construction of a French fort and subsequent French settlement). For the end of the period of significance, the year 1955 was chosen since it appears to coincide with both architectural and historical trends in Vincennes. As an industrial center, Vincennes was beginning a long descent by 1955. Additionally, after 1955, the number of buildings that contribute to the district falls off sharply.

The district's collection of early architecture is significant. Within the Riverfront area lies the site of the 1787 Fort Knox (26305), which was America's westernmost outpost at that time, and Grouseland (26069), the home of William Henry Harrison, Indiana's first Territorial Governor and the 9<sup>th</sup> President of the United States. Also included in this area are the 1806 Michel Brouillet House (26948). Reflecting the town's French heritage, and the Indiana Territory Capitol (26048) which was moved to its current location in 1949.

Old French Town includes the 1826 St. Francis Xavier Cathedral (26668), the oldest cathedral building in the state, St. Gabriel's College and the St. Francis Xavier Rectory (26671, 26670). The earliest known records of this parish date to 1749. The early 1800's ushered in a period of growth for the village, whose northern boundary at that time was Busseron Street with the eastern boundary stretching no further than 6<sup>th</sup> Street. In 1806, Vincennes University was founded as the College of Vincennes making it the oldest college in Indiana (26018).

The town's commercial activity included the organization of the Bank of Vincennes in 1814. Andrew Gardner opened a cabinet shop in 1816, later shifting from making caskets to conducting funerals. This business continues to this day as the Gardner Funeral Home (26566). Two of the town's business ventures, the Vincennes Bank and the Vincennes Steam Mill failed in 1821, although four years later, the town's first cotton mill opened for business. For the next three decades, Vincennes remained primarily an agricultural community.

It was the coming of the railroad during the 1850s that ushered Vincennes into a period of prosperity. Following the Civil War, the town's economic base expanded to include manufacturing. A number of factories were built along the river in the late 19<sup>th</sup> and early 20<sup>th</sup> centuries, including the Vincennes Foundry and Machine Company (26920). Shotgun houses such as the Leeds House (26942) and the Butler-Clark House (26943) provided housing for the factories' workers.

It was during the late nineteenth century and early twentieth century that Vincennes reached its zenith. Nowhere is this more evident that in the town's downtown business district. Main Street is lined with a number of outstanding commercial blocks, many incorporating locally-made cast iron and pressed metal architectural details. Among the most notable of these buildings are the Adam Gimbel Block (26480,26482), the Moore and Harris Drug Store (26542), the Frank Fay Building (26471) and the Moses Wile Store (26491). The downtown business district retained its singular role as the most important commercial center in Knox County well into the mid-twentieth century. The taverns, restaurants, and theaters of Vincennes were popular spots for servicemen during World War II.

## United States Department of the Interior National Park Service

#### National Register of Historic Places Continuation Sheet

Name of Property Additional documentation, Vincennes Historic District

County and State Knox County, Indiana

Name of multiple property listing (if applicable)

Section number 8

Page 3

This period also saw a residential boom. A number of the city's prominent families had their houses built in the area surrounding the downtown area, often employing some of Vincennes most prominent architects. This significant collection of architect-designed homes provides examples of the most popular architectural styles of the era. The 1889 Hiram Foulkes House (26325), and the William P. Ritterskamp House (27388) both designed by Thomas Campbell are two outstanding examples of the Queen Anne style. Louis Osterhage designed the Ray E. Fortune house (26284) in the Craftsman style. Osterhage and Campbell collaborated on the Romanesque Revival style Andrew Bruner House (26327) and the Colonial Revival style Marlin Mail House (26366).

Local architects were also responsible for a number of prominent public buildings in Vincennes. Foremost of these architects were John W. Gaddis and John Bayard. Gaddis' designs for a number of public and religious buildings are noteworthy. The Vincennes Presbyterian Church (27350) and St. John Evangelical United Brethren Church (27318), built two years apart are outstanding examples of the Gothic Revival style. Gaddis was also responsible for the 1903 Knox County Sheriff's Residence and Jail (27619) and the Clark Jr. High School (27439). Vincennes had a long tradition of interest in education. One of the first "libraries" in the Old Northwest Territory was the collection of Rev. Benedict Flaget, who organized a library, housed within the Vincennes Cathedral complex in 1794. Vincennes was also the site of Indiana's first college, as mentioned earlier. Two of John Bayard's most prominent educational buildings of the twentieth century are the Collegiate Gothic Revival style Vincennes Public Library (1919) and the LaSalle School (1927) (27493, 27510). Additionally, the Adams Coliseum (1926) is an example of a Collegiate Gothic gym that served the educational needs of the community.

Although the Great Depression of the 1930s hit Vincennes particularly hard, the formation of the George Rogers Clark Memorial Commission sparked renewed interest in the area's history. The construction in 1932 of the George Rogers Clark Memorial (26965), designed by Frank C. Hirons, commemorated the contributions of this Revolutionary War figure. On June 14, 1936, President Franklin Delano Roosevelt dedicated the memorial and 30 years later, the site was designated as a National Park. Another important Depression-era structure, the Lincoln Memorial Bridge (26617) was dedicated in 1933.

During World War II, industries in Vincennes contributed to the war effort. Undoubtedly, the town's links to the coal industry and its rail connections were useful as well. The U.S. Army Air Corps established George Field, just across the Wabash River in Lawrenceville, Illinois in 1942. By 1944, George Field was used for glider tow training, home to both C-47 crews and glider pilots. Vincennes established a USO club to entertain airmen and crew stationed at George Field. Many servicemen from George Field found housing or enjoyed the commercial and public attractions of Vincennes during the war. New businesses, such as the Art Moderne Fort Sackville Theater (1940, 711 Church St.) undoubtedly saw increases in patronage.

As manufacturing declined as an economic force in Vincennes and commercial activity shifted east and north of town with construction of a bypass, the community has concentrated more on the promotion of its rich past. The National Park site, the

#### **National Register of Historic Places Continuation Sheet**

Page 4

Name of Property Additional documentation, Vincennes Historic District

County and State Knox County, Indiana

Name of multiple property listing (if applicable)

Section number 8

Territory site and several restored buildings reflecting the city's settlement period, provide the visitor a glimpse of Vincennes rich heritage.

Photo Log

Vincennes Historic District - Additional Documentation 9/2013

Name of Property:

Vincennes Historic District, Additional Documentation

City or Vicinity:

Vincennes

County and State:

Knox Co., Indiana

Photographer:

Amy Kotzbauer

Date Photographed:

July 8, 2013

Location of Original

Digital Files:

Indiana DNR - Division of Historic Preservation &

Archaeology

Description of Photograph and number:

IN\_KnoxCounty\_VincennesHistoricDistrict0001.tif
First Baptist Church at 432 Broadway St., camera looking east.

IN\_KnoxCounty\_VincennesHistoricDistrict0002.tif
Fort Sackville Theater, 1940, 711 Main St., camera facing west.

IN\_KnoxCounty\_VincennesHistoricDistrict0003.tif
Fortnightly Club,1928, 421 N. 6<sup>th</sup> St., camera facing east.

IN\_KnoxCounty\_VincennesHistoricDistrict0004.tif
George Rogers Clark Memorial, 1932, South 2<sup>nd</sup> Street at Vigo St., camera facing
west/northwest.

IN\_KnoxCounty\_VincennesHistoricDistrict0005.tif
LaSalle School, 1927, 302 S. 7<sup>th</sup> St., camera facing southwest.

IN\_KnoxCounty\_VincennesHistoricDistrict0006.tif
Vincennes Masonic Lodge, 1916, 501 Broadway St., camera facing west.

IN\_KnoxCounty\_VincennesHistoricDistrict0007.tif
New Moon Theater, 1939, 529 Main St., camera facing northwest.

IN\_KnoxCounty\_VincennesHistoricDistrict0008.tif
Pantheon Theater, 1921, 428 Main St., camera facing north.

### United States Department of the Interior National Park Service

#### **National Register of Historic Places Continuation Sheet**

Name of Property Additional documentation, Vincennes Historic District

County and State Knox County, Indiana

Name of multiple property listing (if applicable)

Section number 8 Page 5

IN\_KnoxCounty\_VincennesHistoricDistrict0009.tif
American National Bank, 1917, 302 Main St., camera facing northwest.

IN\_KnoxCounty\_VincennesHistoricDistrict0010.tif
Sisters of Providence Home, 1927, 828 Vigo St., camera facing east.

IN\_KnoxCounty\_VincennesHistoricDistrict0011.tif
U.S. Post Office, 1907, 501 Busseron St., camera facing south.

IN\_KnoxCounty\_VincennesHistoricDistrict0012.tif
Vincennes Public Library, 1919, 502 N. 7<sup>th</sup> St., camera facing north.

IN\_KnoxCounty\_VincennesHistoricDistrict0013.tif
Oliphant Building, 214 Main St., 1916, 214 Main St., camera facing northeast.

n	******	Dist-Ist	2012		Date
Jincennes	HISTORIC	DISTRICT	71113	Inventory	uata

- East/West Streets

Survey#	St. #	Туре	Style	Const. dt.	rating	2013 Statu	s Notes
College Ave (South side)	AND THE PROPERTY OF THE PARTY O	CONTRACTOR OF THE PROPERTY OF THE PROPERTY SATISFACTOR	WASHINGTON TO THE TOTAL OF THE	and the property of the same o	entimpales(SSS)	er Sange Street [32	最近17.00mm 6.00mm 6.00m
a tautus de mateixa de saleira, el fair partir de la comercia del la comercia de la comercia del la comercia de la comercia del la comercia de la comercia del la c	26001 NA	parking lot	NA	NA	NC		
	26002 213-217	commerical bldg	Contemporary	c.1960	NC		
	26003 303	commerical bldg	Vernacular	c.1980	NC		
	26004 315	house	Gable-front	c_1900	C		
	26005 319	house	Vernacular	c.1893	c		
	26006 323	house	T-plan	c.1897	C		
	26007 327	house	Bungalow	c.1898	C		
	26008 411	house	Vernacular	c.1950	NC		
	26009 417	commerical bldg	Vernacular	c.1950	NC		
	26010 NA	parking lot	NA	NA	NC		
	26011 505	commerical bldg	Vernacular	c.1950	NC		
	26012 723	house	T-plan	c.1940	C		
	26013 817	house	Bungalow	c.1919	C		
arrison Street (North Side)			Contract — Industrial				
	26014 NA	Barracks	Vernacular	1943/1952	C	Demo	c.1995
	26015 NA	parking lot	NA	NA	NC		Constitution (Constitution of Constitution of
	26016 NA	Health Occupation Bldg	Contemporary	1971	NC		
	26017 NA	Historical Marker	NA	1938	C		Relocation of Vincennes University to this campus
	26018 NA	Historical Marker	NA		C		History of founding of Vincennes University
	26019 NA	Entry gate	Vernacular	1878/1981	C		
	26020 8	Maria Creek Chapel	Gable-front	1970	C		
	26021 110	Shirdiff Humanities Ctr.	Contemporary	1972	NC		
	26022 216	House	T-plan	c.1900	C		
	26023 314	commerical bldg	Vernacular	c.1900	c		
	26024 404	house	Gable-front	c.1910	С		
	26025 406	commerical bldg	Vernacular	c.1940	С		
	26026 412	house	Gable-front	c.1910	NC		
	26027 414	house	Ranch	c.1950	NC		
	26028 NA	vacant lot	NA	NA	NC		
	26029 NA	parking lot	NA	NA	NC		
	26030 NA	parking lot	NA	NA	NC		
	26031 708	House	Colonial Revival	c.1937	N		
	26032 720	house	Bungalow	c.1914	c		
	26033 NA	vacant lot	NA	NA	NC		
	26034 816	house	Bungalow	c.1912	c		
	26035 916	house	Vernacular	c.1920	NC		
	26036 926	house	Hall-and-Parlor	c.1880	C		
	26037 NA	vacant lot	NA NA	NA	NC		
arrison Street (South Side)	20037 117	Totalie IVE		1103	110		
a	26038 NA	industrial bldg.	Vernacular	c.1960	NC		
	26039 NA	levee	NA	c.1930	N		
	26040 NA	Vincennes Water Dept. Pumphouse	Raomanesque Revival	1886	0		
	26041 NA	parking lot	NA	NA	NC		
	26041 NA	house	Log Hall-and-Parlor	c.1810/1964	N		
	26042 NA 26043 NA	Maurice Thompson House	Single-pen	c.1840/1966	N		
	ADDM CMA	MODITICE THUMBOUT HOUSE	SITTE CONTROL				

Marker states she was born 1814; daughter of Zachary taylor and married

							Marker States she was born 1014, daughter of Zachary taylor
	26045 NA	Sarah Knox Taylor Historic Marker	NA	1814-1835	C		Jefferson Davis in1835
	26046 NA	Emison Mills Historical Marker	NA	1804	C		Explains origins and use of millstones
	26047 NA	commerical bldg	Gable-front	1954	C		
	26048 NA	The Capital	I-house	1805	0		NR; HABSI
	26049 NA	parking lot	NA	NA	NC		
	26050 NA	parking lot	NA	NA	NC		
	26051 NA	parking lot	NA	NA	NC		×
	26052 313	Thomas Kilfoil Tin Works	Vernacular	1916	N		Louis Osterhage, architect
	26053 409	house	Bungalow	c.1925	c		1 1 1 1 1 1 1 1 1 1 1 1 1 1 1 1 1 1 1
	26054 411	house	Bungalow	c.1915	c		
	26055 NA	house	Gabled-ell	c.1900	C		
	26056 515	house	Gable-front	c.1890	c		
	26057 521	house	Central-passage	c.1890	C		
	26058 609	house .	Hall-and-Parlor	c.1870	c		
	26059 721	house	Vernacular	c.1950	NC		
	26060 807	house	Bungalow	c.1919	C		
	26061 909	commerical bldg	Vernacular	c.1930	c		
		house	Vernacular	c.1940	NC		
	26062 913		NA	NA	NC		
W	26063 NA	vacant lot	NA	IVA	NC		
West Scott Street (North Side)	25251 111	1000	www.	1000	NG		
	26064 NA	barn	NA	c.1980	NC		2 7 12 74 7 97
	26065 15	John Hack House	Gabled-ell	1886	С		Peter Sertel, builder
	26066 3	WAC Barracks	Vernacular	1943	C		a to the fairning to the S
	26067 NA	Grouseland historical marker	NA	1803-1804	C		Denotes home of William Henry Harrison
	26068 NA	Grouseland National historical Landmark N		1803-1804	С		Designates Harrison home as a National historic Landmark
	26069 3	Grouseland	Federal	1803	0		NR; HABS; NHL
	26070 NA	Brick Street	NA	1915	C		
East Scott Street (North Side)							
	26071 NA	vacant lot	NA	NA	NC		
	26072 220	commerical bldg	Contemporary	c.1960	NC		
	26073 NA	vacant lot	NA	NA	NC		
	26074 310	house	Gable-front	1897	C		
	26075 402	house	Central-passage	c.1895	C		
	26076 422	house	American four-square	c.1900	C		
	26077 424	house	Gabled-ell	c.1900	C		
	26078 506	house	American four-square	c.1900	C		
	26079 510	house	American four-square	c.1900	C		
	26080 518	house	Bungalow	c.1897	C		
	26081 526	house	Hall-and-Parlor	c.1879	C	Demo	
	26082 616	house	American four-square	c.1907	C		
	26083 712	house	Bungalow	c.1925	C		
	26084 816	house	Bungalow	c 1916	С		
	26085 924	house	Central-passage/Greek Rev.		C		
	26086 1008	house	Hall-and-Parlor	c.1910	c		
	26087 1018	house	Central-passage	c.1900	NC		
West Scott Street (South Side)							
	26088 NA	levee	NA	c.1950	N		
	26089 NA	Baltimore & Ohio Railroad Bridge	Warren Through Truss/Pratt		0		
	26090 NA	parking lot	NA NA	NA	NC		
East Scott Street (South Side)	20000 1111	karming tot	190		110		
Last Section cet (South Side)	26091 NA	parking lot	NA	NA	NC		
	26092 303	John B. LaPlante House	I-house; Greek Revival	c.1860	C		
	20032 303	John D. Carrante 11003c	Lugase, orcev uching	LAGOU	C		

	26093 307	house	Bungalow	c.1920	C
	26094 309	house	Bungalow	c.1910	C
	26095 403-405	house	Queen Anne Cottage	c.1910	C
	26096 409	house	Vernacular	c.1903	C
	26097 419	house	American four-square	c.1905	C
	26098 429	Robert Wallace House	Vernacular	1883	C
	26099 509-511	house	Double-pen	c.1892	C
	26100 611	house	Vernacular	c.1868	C
	26101 613	house	Central-passage	c.1898	C
	26102 NA	parking lot	NA	NA	NC
	26103 913	house	Bungalow	c.1918	C
	26104 1019	house	Central-passage	c_1890	C
Shelby Street (North Side)	(00000)	3.00 m	•		
	26105 NA	parking lot	NA	NA	NC
	26106 8	commerical bldg	Vernacular	c.1940	C
	26107 104	commerical bldg	Contemporary	c.1980	NC
	26108 104	garage	Vernacular	c.1950	NC
	26109 214	house	Vernacular	c.1905	NC
	26110 216	apartment bldg	Contemporary	c.1960	NC
	26111 320	house	Shotgun	c.1910	C
	26112 420	James M. House House	Craftsman	c.1895/1916	C
	26113 502	house	Vernacular	c_1890	C
	26114 504	house	T-plan	c.1890	C
	26115 510	house	T-plan	c.1890	C
	26116 612	Squire B. Helms Jr. House	Bungalow	1912	C
	26117 820	house	Bungalow	c.1924	C
	26118 926	house	Bungalow	c.1915	C
	26119 1006	house	Colonial Revival	c.1930	C
Shelby Street (South Side)					
***************************************	26120 NA	shed	NA	c.1980	NC
	26121 117	apartment bldg	Contemporary	c.1970	NC
	26122 215	house	American four-square	c.1913	C
	26123 319-321	duplex	Vernacular	c.1940	C
	26124 405-407	house	Craftsman	c.1910	C
	26125 509	house	American four-square	c.1915	C
	26126 NA	parking lot	NA	NA	NC
	26127 703	house	American four-square	c.1920	C
	26128 707	house	Colonial Revival	c.1947	C
	26129 821	house	American four-square	c.1910	c
	26130 825	house	American four-square	C1910	C
	26131 827	house	American four-square	c.1903	C
	26132 925	house	Contemporary	c.1970	NC
Hart Street (North Side)					
	26133 10	house	Vernacular	c.1980	NC
	26134 12	commerical bldg	Vernacular	c.1940	C
	26135 14	commerical bldg	Vernacular	c.1920	C
	26136 118-120	duplex	Gable-front	c.1870	C
	26137 208	house	Gable-front	c.1910	C
	26138 222	house	Italianate	c.1886/c.192	C
	26139 NA	First Church of Christ Scientist	Colonial Revival	1915-1916	N
	26140 304	Shuler McCormick House	Vernacular	1915	C
	26141 306	Otto Heinekemp House	Bungalow	c.1919	C
	26142 318	house	Gabled-ell	c.1896	C

Campbell & Osterhage, architects

	26143 324	house	Gabled-ell	c.1893	C	
	26144 326-328	duplex	American four-square	c.1910	C	
	26145 NA	parking lot	NA	NA	NC	
	26146 504	Charles G. McCord House	Free Classic	1889	C	
	26147 506	house	Free Classic	c.1898	C	
	26148 510	house	Upright-and-wing	c.1859	С	
	26149 NA	parking lot	NA	NA	NC	
	26150 NA	parking lot	NA	NA	NC	
	26151 812	House	Bungalow	c.1923	C	
	26152 818	apartment bldg	Craftsman	c.1898	С	
	26153 826	house	Gabled-ell	c.1880	С	
	26154 1022	house	Gable-front	c.1880	C	
	26155 1024	house	Gable-front	c.1947	C	Demo
	26156 1030	house	T-plan	c.1890	С	Demo
Hart Street (South Side)	20130 1030	110036	, plan	0.2000		00.00
Hart Street (30001 310e)	26157 NA	levee	NA	c.1930	C	
	26158 11-13	commerical bldg	Vernacular	c.1890	c	
	26159 NA	vacant lot	NA	NA	NC	
			Central-passage	1880	C	
	26160 103	William Nugent House	Vernacular	c.1906	C	
	26161 115	house		c.1926	c	
	26162 215	house	Bungalow	C.1926	NC	
	26163 NA	parking lot	NA .	1937	C	
	26164 501	apartment bldg	Vernacular		NC	
	26165 NA	parking lot	NA	NA		
	26166 NA	parking lot	NA .	NA 1005	NC	
	26167 801	house	American four-square	c.1895	C	
	26168 803	house	Cottage	c.1906	С	
	26169 811	house	Craftsman	c.1913	C	
	26170 815	house	Free Classic	⊂1900	С	
	26171 821	house	American four-square	c.1915	С	
	26172 823	Central Church of Christ	20th Century Gothic Rev.	1951	С	
	26173 903	house	Free Classic	c.1905	С	
	26174 907	house	Bungalow	c.1925	С	
	26175 913	house	T-plan	c_1910	C	
	26176 917	house	Gabled-ell	c.1900	NC	
	26177 921	house	Queen Anne Cottage	c.1903	C	
	26178 925	house	Hall-and-Parlor	c.1870	c	-
	26179 1015	commerical bldg	Contemporary	c.1970	NC	
	26180 1021	commerical bldg	Contemporary	c.1970	NC	
Seminary Street (North Side)						
	26181 NA	parking lot	NA	NA	NC	
	26182 112	George Hilt House	Double-pen	1847/1919	C	
	26183 120	house	Cottage	c.1915	C	
	26184 NA	vacant lot	NA	NA	NC	
	26185 128	house	Cottage	c.1922	C	
	26186 NA	parking lot	NA	NA	NC	
	26187 714	house	Bungalow	c.1930	C	
	26188 716	house	Bungalow	c.1920	C	
	26189 720	house	Bungalow	c.1911	С	
	26190 810	house	Bungalow	c.1926	c	
	26191 816	house	Vernacular	c.1880	C	
	26192 826	house	Gable-front	c.1950	C	

26244 812

house

	26194 904	house		Bungalow	c.1920	C	
	26195 910	house		Colonial Revival	c,1936	C	
	26196 916	house		Colonial Revival	c.1939	С	
	26197 920	house		Bungalow	c.1919	С	
	26198 928	house		Central-passage	c.1880	c	
	26199 1004	apartment bldg		Contemporary	c.1970	NC	
	26200 NA	parking lot		NA	NA	NC	
		house	*	Gabled-ell	c.1910	NC	
S - 1 - 5 - 45 - 4 514 )	26201 1028	nouse		Gabled-ell	41310	140	
Seminary Street (South Side)	24202 200			Managarilan	c.1910	С	
	26202 209	apartment bldg		Vernacular	c.1960	NC	
	26203 213-217	apartment bldg		Contemporary		NC	
	26204 NA	parking lot		NA .	NA - 1070		Dama
	26205 411	house		American four-square	c.1920	NC	Demo
	26206 415	house		Ranch	c.1958	NC	
	26207 621	house		Contemporary	c.1951	NC	
	26208 NA	parking lot		NA	NA	NC	
	26209 715	house		Bungalow	c,1921	С	
	26210 719	Christian H. Meyer House		Queen Anne	1896	С	
	26211 729	house		Colonial Revival	c.1939	N	
	26212 803	Louis A. Meyer House		Queen Anne	c.1895	N	
	26213 809	house		Central-passage	c.1870	С	
	26214 815	house		Cruclform	c.1870	C	
	26215 825	house		Contemporary	C1984	NC	
	26216 829	house		Vernacular	c.1880	С	
	26217 903	house		Vernacular	c.1900	NC	
	26218 905	house		Free Classic	c.1904	С	
	26219 907	house		Free Classic	c.1904	C	
	26220 911	house		Gable-front	c.1905	C	
	26221 915	house		Bungalow	c.1908	С	
	26222 917	house		Bungalow	c.1920	C	
	26223 1003	house		T-plan	c.1900	С	
	26224 1005	house		T-plan	c.1905	C	
	26225 1007	house		T-plan	c.1900	С	
	26226 1009	house		T-plan	c.1905	C	
	26227 1029	commerical bldg		Contemporary	c.1980	NC	
Perry Street (North Side)	2000						
reny succeptoral stacy	26228 212	house		Vernacular	c.1910	C	
	26229 216	house		Central-passage	c.1870	С	
	26230 220	house		Gable-front	c.1880	c	
	26231 416	house		American four-square	c.1900	C	
	26232 420	house		American four-square	c.1900	c	
		house		Cottage	c.1945	C	
	26233 422			Queen Anne	c1910	N	
	26234 508	Benjamin Wheeler House			c.1850	C	
	26235 516	house		I-house/Greek Revival	c.1906	N	Thomas Campbell; architect
	26236 610	St. James Episcopal Church		20th Century Gothic Rev.			montas campben, architect
	26237 612	house		Free Classic	c.1910	c	
	26238 710	house		Cottage	c.1945		
	26239 720	house		American four-square	c1910	c	
	26240 728	house		American four-square	c.1910	c	
	26241 730	house		American four-square	c.1910	c	
	26242 804	house		T-plan	c.1890	c	
	26243 806	house		Vernacular	c.1910	C	

c.1900

Bungalow

	26245 816	house	Bungalow	c.1900	C		
	26246 826	house	Bungalow	c.1910	C		
	26247 830	house	Bungalow	c.1910	c		
	26248 902	house	Contemporary	c.1960	NC		
	26249 922	house	American four-square	c.1910	С	Demo	
	26250 930	house	Queen Anne Cottage	c.1900	c		
	26251 1004	house	American four-square	c.1910	C		
	26252 1012	house	Free Classic	c.1910	C		
	26253 1014	house	Free Classic	c.1910	C -		
	26254 1018	house	T-plan	c.1910	NC		
	26255 1020	house	T-plan	c.1910	С		
	26256 1024	house	T-plan	c.1910	С		
Perry Street (South Side)							
	26257 NA	Sidewalk	NA	c.1900	C		
	26258 NA	parking lot	NA	NA	NC		
	26259 211	commerical bidg	Vernacular	c.1915	С		
	26260 215	house	American four-square	1916	С		
	26261 415	H.W. Frund House	T-plan	1887	С		
	26262 417-419	house	Vernacular	c.1910	C		
	26263 NA	parking lot	NA	NA	NC		
	26264 NA	parking lot	NA	NA	NC		
	26265 715	house	Free Classic	c.1890	С	Demo	
	26266 727	house	T-plan	c.1910	С		
	26267 729	house	I-house	c.1910	C	Demo	
	26268 803	William S. Racey House	Free Classic	c.1897	С		
	26269 807	Thomas F. Palfrey House	Vernacular	1898	С		
	26270 811	house	Craftsman	c.1915	N		
	26271 819	house	American four-square	c.1910	C		
	26172 827	house	 Vernacular	c.1900	С		
	26273 829	house	Craftsman	c.1920	С		
	26274 915	house	Bungalow	c.1920	c		
	26275 921	house	1-house	c.1910	C		
	26276 929	house	Central-passage .	c.1870	С		
	26277 1013	house	Ranch	c.1950	NC		
	26278 1015	house	Ranch	c.1950	NC		
Buntin Street (North Side)							
	26279 NA	vacant lot	NA	NA	NC		4
	26280 NA	vacant lot	NA	NA	NC		
	26281 214	commerical bldg	Vernacular	c.1920	NC		
	26282 216	John Werker House	American four-square	1917	С		
	26283 NA	parking lot	NA	NA	NC		
	26284 416	Ray E. Fortune house	Craftsman	1915	N		Louis Osterhage, architect
	26285 420	house	American four-square	c.1915	С		
41	26286 422	Theofore M. Jackson House	Craftsman	c.1911	c		
	26287 620	Adams Coliseum	20th Century Gothic Rev.	1926	С		
	26288 702	house	American four-square	c.1920	С		
	26289 706	house	American four-square	c1920	N		
	26290 710	house	American four-square	c.1920	С		
	26291 714	house	Craftsman	c.1920	C		
	26292 718	house	Queen Anne Cottage	c.1910	С		
	26293 722	house	Queen Anne Cottage	c.1890	C		
	26294 726	house	Queen Anne Cottage	c.1890	C		
	26295 810	house	Ranch	c.1950	NC		

	26296 816	John C. Haartje House	Vernacular	1883	C
	26297 822	house	Free Classic	c.1910	C
	26298 828	house	Spanish Eclectic	c.1930	C
	26299 902	house	Craftsman	c 1920	C
	26300 914	house	Contemporary	c,1970	NC
	26301 1018	house	Vernacular	c.1900	C
	26302 1020	house	Pyramidal-roof	c.1900	С
	26303 1022	house	Pyramidal-roof	c.1900	C
Buntin Street (South Side)			- 1,600 to to to to to to		
	26304 NA	vacant lot	NA	NA	NC
	26305 NA	Fort Knox Historical Marker	NA	1787	С
	26306 NA	parking lot	NA	NA	NC
	26307 NA	parking lot	NA	NA	NC
	26308 121	U.S. Social Security Office	Contemporary	c.1980	NC
	26309 NA	parking lot	NA	NA	NC
	26310 215	August Schultheis House	Free Classic	1907	С
	26311 221	house	American four-square	c.1910	c
	26312 225	house	American four-square	c.1910	N
	26313 401	William A. Miller House	American four-square	c.1910	C
	26314 NA	parking lot	NA NA	NA	NC
	26315 421	commerical bldg	Contemporary	c.1970	NC
	26316 NA	Park	NA	NA NA	NC
	26317 517	house	Free Classic	c.1900	C
	26318 609	house	American four-square	c.1910	c
	26319 613	house	Craftsman	c.1910	c
	26320 701	house	Free Classic	c.1910	c
	26321 707	house	Free Classic	c.1910	c
	26322 715	house	American four-square	c.1915	c
	26323 725	house	Central-passage	c.1860	c
	26324 727	George Reily House	Queen Anne	c.1881	0
	26325 803	Hiram Foulkes House	Queen Anne	1889	0
		house	Free Classic	c.1910	N
	26326 813			1910	N
	26327 815	Andrew Bruner House	Romanesque Revival	c.1910	C
	26328 819	House	American four-square	c.1910	c
	26329 903	House	American four-square	c.1910	c
	26330 905	house	Bungalow		c
	26331 911	house	Bungalow	c.1915	c
	26332 915	house	Bungalow	c.1915	c
	26333 917	house	Bungalow	c.1915	
	26334 919	house	Gabled-ell	c.1900	C
	26335 923	house	T-plan	c.1900	C
	26336 925	house	Vernacular	c.1900	NC
	26337 1015	house	T-plan	c.1900	С
	26338 NA	vacant lot	NA	NA	NC
	26339 1021	house	Bungalow	c,1910	C
Suppose and annual suppose of Artist Mark	26340 1027	house	Hall-and-Parlor	c.1880	C
Broadway Street (North Side)		- 02000	V.	0.000	1999
	26341 104	commerical bldg	Vernacular	c.1890	NC
	26342 NA	vacant lot	NA	NA	NC
	26343 202	commerical bldg	Contemporary	c.1970	NC
	26344 210	commerical bldg	Contemporary	c.1970	NC
	26345 NA	parking lot	NA	NA	NC
	26346 310	Marone House	T-plan	c.1870	C

J. H. Stem; architect Thomas Campbell; architect

Campbell & osterhage; architects

Broadway Street (South Side)

26347 316	house	Vernacular	c.1900	NC	
26348 NA	parking lot	NA	NA	NC	
26349 324	commerical bldg	Contemporary	c.1960	NC	
26350 420	U.S. Post Office	Contemporary	1969	NC	
26351 430	house	American four-square	c.1915	C	
26352 NA	parking lot	NA NA	NA.	NC	
26353 432	First Baptist Church	Neoclassical	1915	0	Louis Osterhage; architect
26354 502	All and the state of the state	Colonial Revival	1909	N	Louis Osternage, architect
	Rush Bond house				
26355 NA	parking lot	NA	NA 1075	NC	
26356 524	Dr. John H. Rabb House	Italianate	1875	C	
26357 602	apartment bldg	Contemporary	c.1970	NC	
26358 612	Captain Allen Tindolph House	Italianate	1881	С	
26359 618	Ella agnew House	Gable-front	c.1910	c	
26360 624-638	commerical bldg	Contemporary	c.1980	NC	
26361 702	house	I-house	c.1908	NC	
26362 708	Frank G. Reiter House	American four-square	c.1908	C	
26363 714	house	American four-square	c.1908	N	
26364 718	house	Central-passage	c.1860	N	
26365 724	E.A. Bryan House	Queen Anne	1889	N	
26366 804	Marlin Mall House	Colonial Revival	1910	N	Campbell & Osterhage; architects
26367 810	house	Central-passage	c.1900	C	
26368 816	house	Cruciform	c.1910	C	
26369 818	house	American four-square	c.1910	C	
26370 822	house	American four-square	c.1910	C	
26371 828	house	Vernacular	c.1880	C	
26372 904	house	Prairle	c.1915	C	
26373 912	house	Bungalow	c.1920	C	1
26374 914	house	American four-square	c.1915	C	
26375 918	house	Vernacular	c.1880	С	
26376 926	house	Queen Anne Cottage	c.1910	C	
26377 1002	house	Craftsman	c.1915	С	
26378 1004-1006	duplex	American four-square	c.1900	c ·	
26379 1012	house	Gabled-ell	c.1910	C	
26380 1014	house	Gabled-ell	c.1900	c	
26381 1020	house	T-plan	c.1910	c	
26382 1026	house	Shotgun	c.1900	c	
	MARIE		State State		
26383 NA	commerical bldg	Contemporary	1995	NC	
26384 NA	parking lot	NA	NA	NC	
26385 NA	parking lot	NA	NA	NC	
26386 NA	Brick Street	NA	1995	NC	
26387 215-217	apartment bldg	Vernacular	c.1990	NC	
26388 NA		NA	NA NA	NC	
26389 301	parking lot		1978	NC	
	First Christian Church	Contemporary		NC	
26390 NA	parking lot	NA	NA 1000		
26391 NA	First Indiana Masonic Lodge Historical Mari		1809	C	
26392 501	Vincennes Masonic Lodge No 1	Neoclassical	1916	N	John W. Gaddis; architect
26393 NA	parking lot	NA	NA	NC	
26394 517	commerical bldg	Contemporary	c.1975	NC	
26395 NA	parking lot	NA	NA	NC	
26396 NA	parking lot	NA	NA	NC	
26397 605	House	Greek Revival	1859	N	
26398 NA	parking lot	NA	NA	NC	

	26399 619	house	Greek Revival	c.1860	C		
	26400 NA	parking lot	NA	NA	NC		
	26401 NA	parking lot	NA	NA	NC		
	25402 NA	U.S.C. & G. A. Survey Marker	NA	1930	C		
	26403 NA	parking lot	NA	NA	NC		
	26404 809	Knox County Records Library	Contemporary	c.1980	NC		
	26405 NA	parking lot	NA	NA	NC		
	26406 823	Christian Hoffman House	Vernacular	c.1902	C		
	26407 903	S.S. Hollingsworth House	Italianate	1883	С		
	26408 907	House	Queen Anne Cottage	c.1895	C		
	26409 909	A.M. Yelton House	Queen Anne Cottage	1897	C		
	26410 911	House	Queen Anne Cottage	c.1890	c		
	26411 925	St. Paul Lutheran Church	20th Century Gothic Rev.	1950	c		
	26412 1001	House	Vernacular	c.1860	C		
	26413 1017	House	Queen Anne Cottage	c.1870	č		
	26414 1019	House	Gabled-ell	c.1915	C		
			Contemporary	c.1960	NC		
S	26415 1023	House	Contemporary	C1960	NC		
Besseron Street (North Side)	20110 114	Date of decouply	NA	c.1992	NC		
	26416 NA	Brick sidewalk	NA NA	NA	NC		
	26417 NA	parking lot		NA	NC		
	26418 NA	parking lot	NA		NC		
	26419 NA	parking lot	NA	NA NA	NC		
	26420 NA	parking lot	NA		NC		
	26421 402	commerical bldg	Contemporary	c.1960	NC		
	26422 NA	parking lot	NA	NA			
	26423 NA	vacant lot	NA	NA	NC		I II Stern and the st
	26424 522	Wilson M. Tyler House	Queen Anne	1881	C		J. H. Stem; architect
	26425 NA	parking lot	NA	NA	NC		
	26426 820	John A. louis House	Gable-front	1869	NC		J.A. Piel; builder
	26427 824	Simon Pagen House	Queen Anne Cottage	1876	C		
	26428 904	house	Craftsman	c.1915	N		
	26429 906	house	Gable-front	c.1910	C		
	26430 910	Rudolph Grubeck House	Vernacular	1936	C		
	26431 914	house	Craftsman	c-1920	c		
	26432 916	house	Gable-front	c.1915	C		
	26433 926	house	Gable-front	c.1910	C		
	26434 1003	Herman H. Ostendorf House	Gabled-ell	c.1884	C		
	26435 1008	house	Gable-front	c.1880	C		
	26436 1010	house	Gable-front	c.1890	C		
	26437 1014	house	Hall-and-Parlor	c.1870	C		
	26438 1016	house	Bungalow	c.1920	C		
	26439 1018	house	Gable-front	c.1900	C		
	26440 1026	house	French Vernacular	c.1840	C	Demo	
Busseron Street (South Side)							
	26441 117	commerical bldg	Vernacular	c.1970	NC		
	26442 NA	parking lot	NA	NA	NC		
	26443 403	Vincennes Water Dept.	Contemporary	c.1988	NC		
	26444	Brick sidewalk	NA	NA	NC		
	26445	parking lot	NA	NA	NC		
	26446	parking lot	NA	NA	NC		
	26447 501	U.S. Post Office	Neoclassical	1907/1936	0		James Knox Taylor; architect 1907; John B. Bayard; architect 1936
	26448 609	Hoosier Gas Co.	Contemporary	1962	NC		Leser W. Roatt & Assoc.; architects
	26449	Substation	Vernacular	c.1980	NC		Versite trivial section of the STOCKES CONTROL
	20113		The state of the s				

Main Street (North Side)

			NA	NC		
26450	parking lot	NA	1961	NC		
26451 707	Goodyear Tire Company	Contemporary	NA NA	NC		
26452	parking lot	NA .		C		
26453 719	General George McCoy House	American four-square	c.1908 c.1910	C		
26454 723	Lyle C. Simpson House	American four-square		c		
26455 729	Harry W. Beggs House	American four-square	c.1911	NC		
26456 801	commerical bldg	Contemporary	c.1960			
26457 815-817	Samuel Dunn House	Double-pen/federal	1847	0		Dalama David, analyteast
26458 825	William B. Robinson House	Italianate	1876	0		Robert Boyd; architect
26459 903	House	Bungalow	c.1910	C		
26460 907	House	Hall-and-Parlor	c.1870	С		
26461 911	House	Ranch	c.1970	NC		
26462 917	House	Bungalow	c.1920	C		
26463 921 .	House	Central-passage	c.1870	C		
26464 929	House	American four-square	c.1915	С		
26465 1003	House	American four-square	c.1910	C		
25466 1009	House	T-plan	c1910	C		
26467 1013	House	Cottage	c.1915	C		
26468 1017	House	American four-square	c.1910	C	Demo	
26469 1019	vacant lot	NA	NA	NC		
26470 102	William Burtch & William J Heberd Dry	Goo Federal	1828	C		
	23.	Italianate	1890	N		John W. Gaddis; architect
26471 104	Frank Fay Building	Romanesque Revival	1902	N		John VI. Oddaid, ar antece
26472 106	Bey Brothers Building	The state of the s	c.1900	C		
26473 110	commerical bldg	Italianate Vernacular	c.1900	c		
26474 114	commercial bldg	Vernacular	c.1880	c		
26475 116	McKenny Bank Bullding	Vernacular	c.1880	c		
26476 118	John B. Page Harness Shop	Vernacular	1912	N		
26477 120	William A. Weed Hardware Store	Italianate	1868	N		
26478 122	Heberd Store	Federal	c.1830	C		
26479 124	Cornoyer Building	Italianate		N		
26480 200	Adam Gimbel Block		1857/1904			
26481 200	Adam Gimbel Block	Italianate	1859/1878	N		
26482 200	Bernard Kuhn Building	Italianate	1859/1879	N		
26483 210	Isaac Kuhn Building	Vernacular	c.1895/1929	C		
26484 214	J.T. Oliphant Building	Neoclassical	1916	0		
26485 218	Montgomery Ward	Vernacular	1937	С		
26486 224	commerical bldg	Indeterminate	Indeter.	NC		
26487 226	S.S. Kresege	Contemporary	1961	NC		Garnes & Moore; architects
26488 302	American National Bank	Neoclassical	1917	0		John W. Gaddis; Architect
26489 302	Ostendorf-Oliphant Building	Indeterminate	1915/c.1970	NC		
26490 302	American National Bank	Vernacular	c.1905	N		
26491 312	Moses Wile Store	Italianate	1875	N		
26492 314	commerical bldg	Italianate	c.1880	C		
26493 318	Bernard Building	Vernacular	1929/c.1970	NC		
26494 320	William & Ulysses Heberd Building	Italianate	1873	0		
26495 324	commerical bldg	Indeterminate	c.1960	NC		
26496 326	commerical bldg	Indeterminate	c.1960	NC		
26497 330	commerical bldg	Indeterminate	c.1955	NC		
26498 400	commerical bldg	Vernacular	c.1960	NC		
26499 410	commerical bldg	Italianate	1887	C		
26500 414	E.J. Loten Building	Italianate	1887	N		
26501 416	Mrs. E. J Loten Building	Italianate	1883	C		Peter Sertel; builder

Main Street (South Side)

26502 418	Herman J. Werker Building	Vernacular	c.1910	N	
26503 420-424	commerical bldg	Vernacular	c.1900	C	
26504 428	Pantheon Theater	Renaissance Revival	1921	0	John B. Bayard; architect
26505 506	William Farrel Building	Italianate	1914	C	
26506 508-518	Henry Ebervine Building	Italianate	1894	C	
26507 522	commerical bldg	Indeterminate	Indeter.	NC	
26508 526	commerical bldg	Vernacular	c1910	С	
26509 528	commerical bldg	Vernacular	c.1950	NC	
26510 620	service station	Contemporary	c.1980	NC	
26511 NA	parking lot	NA	NA	NC	
26512 702	commerical bldg	Contemporary	c.1960	NC	
26513 NA	parking lot	NA	NA	NC	
26514 806	Andrew Weiler House	Queen Anne Cottage	1905	N	
26515 810	John J. Murphy House	Queen Anne Cottage	1907	N	
26516 812	commerical bldg •	Vernacular	c.1965	NC	
26517 828	Maryland Oil Company Station	Mission Revival	1928	N	
26518 NA	parking lot	NA NA	NA	NC	
26519 NA	parking lot	NA.	NA	NC	
26520 910	commerical bldg	Vernacular	c.1920	C	
26521 912	commerical bldg	Indeterminate	Indeter.	NC	
26522 914	commerical bldg	Italianate	c.1900	C	
		NA	NA	NC	
26523 NA	vacant lot	Vernacular	c.1910	C	
26524 920	commerical bldg	Vernacular	c.1955	NC	
26525 922	commerical bldg				
26526 924-926	commerical bldg	Vernacular	c.1955	NC	
26527 NA	parking lot	NA	NA	NC	
26528 1002	Albert Miller Drug Store	Vernacular	1911	C	
26529 1008	commerical bldg	Indeterminate	Indeter.	NC	
26530 NA	parking lot	NA	NA	NC	
26531 1022	commerical bldg	Vernacular	c.1970	NC	
26532 NA	parking lot	NA	NA	NC	
26533 NA	vacant lot	NA	NA	NC	
26534 NA	parking lot	NA	NA	NC	
26535 NA	Park	NA	NA	NC	
26536 201-203	German National Bank	Romanesque Revival	1905	N	
26537 205	commerical bldg	Indeterminate	1903	C	
26538 207-209	commerical bldg	Vernacular	c.1868	NC	*
26539 211-213	Victor Schoenfield Building	Italianate	1888	N	
26540 215	commerical bldg	Neoclassical	1904	N	
26541 217	First National Bank	Neoclassical	1913	0	
26542 221	Moore & Harris Drug Store	Italianate	1875/1885	0	Edward P. Clark; architect
26543 223		Indeterminate	indeter.	NC	Loward F. Clark, architect
	Oslo Building	Italianate	1878	0	J.H. Stern; architect
26544 227-229	Joseph L Bayard Building	Indeterminate	1905/1957	NC	J.n. Stern, architect
26545 231	commercial bldg	Vernacular	1925	C	
26546 301	Duesterberg & Kramer Building			NC	
26547 305 ·	commerical bldg	Vernacular	c.1910		
26548 307-309	J.C. Penny Building	Vernacular	1936	C	
26549 315	N. Smith & Sons Building	Indeterminate	1907/1963	NC	
26550 317	Huslage Building	Italianate	1876	N	
26551 319	Brokhage Building	Italianate	1899	C	LE-W C III
26552 321	Benoit Fritsch Building	Vernacular	1899	С	John W. Gaddis; architect
26553 323	Foelke Building	Italianate	c.1900	C	

Vigo Street (North Slde)

26554 325	commerical bldg	Italianate	1890	C
26555 329	commerical bldg	Indeterminate	Indeter.	NC
26556 331	Watson Building	Italianate	1856/1877/1	N
26557 401	Nicolas Smith Building	Indeterminate	1886/c.1960	NC
26558 405	commerical bldg	Vernacular	c.1925	C
26559 409	Emll Yunghahs Building	Vernacular	c.1890	N
26560 413	commerical bldg	Italianate	1904	N
26561 417	Edward Londner Saloon	Italianate	1895	C
26562 419-421	commerical bldg	Vernacular	c.1925	C
26563 423	commerical bldg	Indeterminate	Indeter.	NC
26564 425	Bishop Block	Neoclassical	1888	N
26565 NA	parking lot	NA	NA	NC
26566 505	Bonner-Allen House	Federal/Greek Revival	1842	0
26567 509	Paul C. Schultz Building	Neoclassical	1916	N
26568 513	Major Gould-Knights of Columbus Building	Italianate/Mission Revival	1883/1920	0
26569 521	Cyrus Allen House	Greek Revival	1865	0
26570 529	New Moon Theater	Art Deco	1939	0
26571 601	commerical bldg	Vernacular	c.1940	C
26572 NA	parking lot	NA	NA	NC
26573 NA	Bank drive -thru	Contemporary	c.1980	NC
26574 619	commerical bldg	Contemporary	c.1980	NC
26575 701	Risch & Heller Building	Italianate	1894	N
26576 NA	parking lot	NA	NA	NC
26577 711	Fort Sackville Theater	Art Deco	c.1940	N
26578 717	House	Queen Anne	c.1895	C
26579 729	William Hayes House	I-house/Greek Revival	1865	N
26580 803	St. John Rectory	Greek Revival	1857/1914	N
26581 811	St. John the Baptist Catholic Church	Gothic Revival	1851/1866/1	0
26582 901-905	commerical bidg	Vernacular	c.1935	C
26582 901-905	house	Bungalow	c.1935	c
26584 913	House	T-plan	c.1915	c
26585 915	House	T-plan	c.1915	C
		Vernacular	c.1935	C
26586 921	commerical bldg	NA	NA	NC
26587 NA	parking lot	Italianate	c.1892	C
26588 1001	Sebastian Risch Building		C.1910	C
26589 1003	commerical bldg	Italianate NA	C.1910 NA	NC
26590 NA	parking lot		c.1940	C
26591 1013	commerical bldg	Art Deco	Charles and the same of the sa	NC
26592 1023	commerical bldg	Indeterminate	Indeter.	100
26593 NA	parking lot	NA	NA	NC
26594 NA	parking lot	NA	NA	NC
2000 240	1.004	Contractor	c.1980	NC
26595 216	commerical bldg	Contemporary		NC
26596 NA	parking lot	NA	NA 1936	C
26597 424	Moffet Pontiac Showroom	Contemporary		NC
26598 426	commerical bldg	Contemporary	c.1970 NA	NC
26599 NA	parking lot	NA		
26600 504	gas station	Vernacular NA	c.1995 NA	NC NC
26601 NA	parking lot			
26602 516	commerical bldg	Vernacular	1936	C
26603 NA	parking lot	NA Contomporant	NA c.1970	NC
26604 702	commerical bldg	Contemporary		NC
26605 704	commerical bldg	Contemporary	c.1970	NC

Thomas Campbell; architect

Dietrich Bohlen; architect

John Gaddis, 1883 architect; John Bayard 1920 architect

	26606 708-710	house	Gable-front	c.1920	C
	26607 718	House	Vernacular	c.1880	C
		house	T-plan	c.1910	c
	26608 722		Gabled-ell	c1910	C
	26609 726	house	Vernacular	1953/1963	c
	26610 800 26611 828	Flaget Elementary School Sisters of Providence Home	Colonial Revival	1927	C
	26612 904	Joseph Faenger house	Free Classic	c.1910	c
		House	Bungalow	c.1925	C
	26613 910 26614 928	Vincinennes Fire Dept. Station no 1	Contemporary	c.1970	NC
			Vernacular	c.1930	NC
	26615 NA	storage building	Vernacular	c.1975	NC
15 - 5 15 - 1 5: J-1	26616 1030	storage building	Vernacular	C13/3	140
Vigo Street (South Side)	20017 NA	Lincoln Mannorial Bridge	NA	1933	0
	26617 NA	Lincoln Memorial Bridge		1990	NC
	26618 201	Vincennes City Hall	Contemporary NA	NA NA	NC
	26619 NA	parking lot	Queen Anne	c.1890	C
	26620 317	House		c.1970	NC
	26621 319	commerical bldg	Contemporary	NA	NC
	26622 NA	parking lot	NA	c.1970	NC
	26623 401	commerical bldg	Contemporary	NA	NC
	26624 NA	parking lot	NA		
	26625 415	commerical bldg	Contemporary	c.1975	NC
	26626 NA	parking lot	NA	NA - 1000	NC
	26627 513	commerical bldg	Contemporary	c.1980	NC
	26628 NA	parking lot	NA	NA	NC
	26629 NA	parking lot	NA	NA 1004	NC NC
	26630 703	commerical bldg	Contemporary	c.1994	C
	26631 709	house	. Hall-and-Parlor	c.1870	
	26632 709 1/2	house	Gabled-ell	c.1925	C
	26633 715	house	Queen Anne	c.1915	C
	26634 721	house	English Cottage	c.1930	c
	26635 729	house	Queen Anne Cottage	c.1890	
	26636 815	House	Queen Anne Cottage	c.1890	C
	26637 827	house	Hall-and-Parlor	c.1920	C
	26638 901	House	American four-square	c.1915	C
	26639 907	House	Bungalow	c.1915	C
	26640 911	House	Queen Anne Cottage	c.1900	C
	26641 917	House	Bungalow	c.1920	C
	26642 921	House	T-plan	c.1900	C
	26643 925	House	T-plan	c.1900	C
	26644 NA	storage building	Vernacular	c.1970	NC
The second of th	26645 1009	garage	Vernacular	c.1955	NC
Church Street (North Side)	250,000,000,000	000 Park - 172 - 1	752-40-00-00-00-00-00-00-00-00-00-00-00-00-		***
	26646 310	Mary O'Flynn House	Gable-front	c.18761	NC
	26647 312	Anna O'Flynn House	Queen Anne	1886	C
	26648 314	House	Queen Anne Cottage	c.1905	NC
	26649 316	House	Queen Anne Cottage	c.1915	C
	26650 322	House	Craftsman	c.1915	C
	26651 412	House	Queen Anne Cottage	c.1895	C
	26652 420	House	Vernacular	c.1895	C
	26653 422	House	Queen Anne	c.1905	C
	26654 426	House	Queen Anne Cottage	c.1900	C
	26655 NA	parking lot	NA	NA	NC
	26656 712	House	Ranch	1965	NC

William E. Parsons; architect, Raul Jossett, sculptor

Church Street (South Side)

26657 718	House	Queen Anne Cottage	c,1900	C
26658 724	House	American four-square	c.1915	C
26659 728	House	Central-passage	c.1920	C
26660 820	House	Bungalow	c.1920	C
26661 824	House	Bungalow	c.1920	C
26662 904	House	Queen Anne	c.1885	C
26663 906	House	Cruciform	c.1915	C
26664 910	House	Queen Anne Cottage	c.1900	C
26665 914	House	Free Classic	c.1905	C
26666 1022	City Electric Lighting Co. Power Plant	Romanesque Revival	1900	C
26667 NA	Pierre Gibault Statue	NA	1936	C
26668 201	St. Francis Xavier Catholic Church	Greek Revival	1826-1841	0
26669 203	Library	Greek Revival	1841	0
26670 205	St. Francis Xavier Rectory	Greek Revival	1841	0
26671 205	St. Gabriel's College	Federal	1837	0
26672 205	Bishop Simon Brute Library	Contemporary	1968	NC
26673 205	Old St. Rose Chapel	Gable-front		C
26674 205	Cemetery	NA		C
26675 205	Cemetery	NA	1846	C
26676 205	Janne Boneau Grave Marker	NA	1800	C
26677 205	Eliza F. Thomas Gravestone	NA		C
26678 205	Rev. Jean Francois Rivet historical Marker	NA	1757-1804	C
26679 205	Rev. Jean François Rivet historical Marker	NA	1757-1804	C
26680 205	Gravestone	NA		C
26681 205	Mrs. Eunice Voulion LeRoy Gravestone	NA	1826	C
26682 205	Caroline Benedict Gravestone	NA	1845	C
26683 205	Our Lady of Lourdes Grotto	NA	1951	NC
26684 205	Old Cathedral Bell	NA	1839	C
26685 NA	parking lot	NA	NA	NC
26686 NA	St. Francis Xavier Parochial School	Italianate	1884	0
26687 303	House	Queen Anne	c.1900	C
26688 307	House	American four-square	c.1925	C
26689 313	House	American four-square	c.1925	C
26690 313	John Moore Historical Marker	NA	1820-23	c
26691 313	Mary O'Donnell House	Colonial Revival	1907	0
26692 409	John Klein House	Queen Anne	c.1890	N
26693 415	House	Vernacular	c.1915	C
26694 421	House	Central-passage/Greek Rev.		N
26695 509	House	American four-square	c.1887	C
26696 513	Henry Duesterberg & Sons Bldg	Vernacular	c,1897	c
26697 519	House	Queen Anne	c.1895/1905	C
		Free Classic	1905	c
26698 529	house	NA	NA NA	NC
26699 NA	parking lot	T-plan	c.1900	C
26700 609	House	Cruciform	c.1890	C
26701 611-613	House	Hall-and-Parlor	c.1883	C
26702 617 26703 621	Henry Tehar House Edwin L. Glass house	Bungalow	1898	C
		Ranch	c.1960	NC
26704 625 26705 703	House	Craftsman	c.1960	C
		Vernacular		NC
26706 711	George Keinklaus House		1878/1925/1	C
26707 713	house	T-plan	c.1900	
26708 721	House	Cruciform	c.1900	C

Thomas Campbell; architect

Albin Ploasek, sculptor NR, HABS, John Rogers, architect NR, HABS NR, HABS NR, HABS

Dietrich Bohlen, architect

	26709 727	House	Contemporary	c.1980	NC	
	26710 NA	garage	Vernacular	c.1930 ·	С	
	26711 NA	vacant lot	NA	NA	NC	
	26712 815	house	Ranch	c.1955	NC	
	26713 NA	garage	Gable-front	c.1935	C	
35	26714 1017	house	Hall-and-Parlor	c.1900	c	
	26715 1023	house	Vernacular	c.1910	NC	
Barnett Street (North Side)	20/13 1023	Tiouse	vernocalai	0.2520	,,,	
Darriett Street (Moral Sloe)	26716 210	Gibault School	Colonial Revival	1924/1963	N	John Bayard; architect
	26717 310	House	Double-pile	c.1910	С	ERAMINET AT LOS INCHINATES.
	26718 312-318	House	Craftsman	c.1915	c	
	26719 320	House	T-plan	c.1905	c	
	26720 408	House	Vernacular	c.1900	c	
	26721 416	House	American four-square	c.1910	c	
	26722 418		Vernacular	c.1900	NC	
	26722 418	House	Bungalow	c.1900	C	
		House		c.1900	c	
	26724 522	House House	Bungalow Bungalow	c.1910	c	
	26725 610 26726 614	House	Bungalow	c.1910	C	
	26727 618	House	Bungalow	c.1910	c	
	26728 626	House	Double-pen	c.1910	c	
	26729 630	House	Gabled-ell	c.1895	C	
			NA	NA	NC	
	26730 714 26731 720	Playground	T-plan	c.1885	NC	
		House	Gabled-ell	c.1890	C	
	26732 810	House House	Free Classic	c.1900	N	
	26733 818 26734 822	House	Bungalow	c.1920	C	
			Central-passage	1845	C	
	26735 1002	Herman Kruger House	Charles and a second and a second	c.1910	c	
	26736 1010	House	T-plan	c.1910	C	
	26737 1014	House	T-plan		C	
	26738 1018	House	Bungalow	c.1945 1910	C	
	26739 1022	William Schlomer House	Hall-and-Parlor		C	
	26740 1028	House	Hall-and-Parlor	c.1895	C	
Barnett Street (South Side)		200	¥ -1-±	+ 1010	-	
	26741 311	House	T-plan	c.1910	C	
	26742 319	House	American four-square	c.1920	C	
	26743 407	House	Cottage	c.1920	C	
	26744 411	George R. Gardner House	Gabled-ell	1890	C	
	26745 415	House	Ranch	1956	NC	
	26746 515	house	Bungalow	c.1910	С	
	26747 607	House	Bungalow	c.1910	С	
	26748 613	House	Gabled-ell	c.1910	NC	
	26749 621	House	Ranch	c.1960	NC	
	26750 817	House	Bungalow	c.1910	С	
	26751 821	House	Contemporary	c.1960	NC	
	26752 829	House	Hall-and-Parlor	c.1860	С	
	26753 923	House	Gabled-ell	⊏.1940	NC	
	26754 925	Paul Doddridge House	Bungalow	1912	С	
	26755 929	house	T-plan	c.1910	NC	
	26756 1001	House	Ranch	c.1970	NC	
	26757 NA	vacant lot	NA	NA	NC	
	26758 1019	house	Bungalow	c.1930	C	
	26759 1023	house	Bungalow	c.1920	C	

		********	Secretary Control	c.1920	C
S. L. J. St. March S. J. S.	26760 1027	house	Bungalow	C.1920	C
Dubois Street (North Side)	20201 202	hausa	Bungalow	c1930	C
	26761 202	house		c1930	C
	26762 204	house	Bungalow Cable front		C
	26763 312	House	Gable-front	c.1920	
	26764 NA	vacant lot	NA	NA	NC
	26765 410	commerical bldg	Vernacular	c.1895	C
	26766 510	House	American four-square	c.1915	C
	26767 514	House	American four-square	c.1915	C
	26768 612	House	American four-square	c.1910	C
	26769 614	House	T-plan	c.1900	C
	26770 618	House	Bungalow	c.1920	C
	26771 620	House	Bungalow	c.1920	C
	26772 NA	parking lot	NA	NA	NC
	26773 NA	vacant lot	NA	NA	NC
	26774 818	House	T-plan	c.1910	C
	26775 902	Wayne Fitzgerald house	Vernacular	1936	NC
	26776 924-926	Duplex	Gable-front	c-1940	NC
	26777 932-934	Duplex	Bungalow	c.1940	.c
	26778 936	House	English Cottage	c.1920	C
	26779 1002-1010	apartment bldg	Ranch	c.1970	NC
	26780 1014	House	Hall-and-Parlor	c.1880	C
	26781 1020	House	Bungalow	c.1920	c
	26782 1026	House	Bungalow	c.1920	C
	26783 1032	House	Bungalow	c.1920	c
Dubois Street (South Side)	20703 2032	House			
Dubbis Street (South Side)	26784 301	House	Contemporary	c1960	NC
	26785 311	House	Bungalow	c.1910	NC
	26786 313	House	Gable-front	c.1900	NC
	26787 317	House	Gable-front	c.1890	C
	26788 319-321	Duplex	Vernacular	c.1970	NC
	26789 323	House	Queen Anne Cottage	c.1890	C
	26790 409	House	Italianate	c.1875	N
				c.1890	C
	26791 413	House	Cottage	c.1910	c
	26792 419	House	Bungalow		N
	26793 505	House	American four-square	c.1900	NC
	26794 513	house	Gabled-ell	c.1930	100
	26795 517	House	Ranch	c.1950	NC
	26796 607-611	commerical bldg	Contemporary	02223	NC
	26797 615	commerical bldg	Ranch	c.1970	NC
	26798 911-913	House	double-pen	c.1880	С
	26799 917	House	Gable-front	c.1950	NC
	26800 923	House	Vernacular	c.1900	C
	26801 939	House	Hall-and-Parlor	c.1880	C
	26802 1001	commerical bldg	Vernacular	c.1950	C
	26803 1021	house	Cottage	c.1900	C
	26804 NA	vacant lot	NA	NA	NC
Nicholas Street (North Side)					
	26805 312	house	Bungalow	c.1920	C
	26806 326	house	Bungalow	c.1920	C
	26807 410	house	Gabled-ell	c.1900	NC
	26808 504	house	Ranch	c.1955	NC
	26809 510	house	T-plan	c.1900/c.198	C
			DOI:52-6550		

	26810 514	house	Contemporary	c.1970	NC
	26811 518	House	Indeterminate	c.1890/1990	NC
	26812 522	House	T-plan	c.1890/1960	C
	26813 600	apartment bldg	Contemporary	c.1980	NC
	26814 910	House	Colonial Revival	c.1940/c.196	NC
	26815 920	House	Bungalow	c.1920/1980	NC
	26816 1010	House	Indeterminate	c.1900	NC
	26817 1012	House	Hall-and-Parlor	c.1870	C
	26818 1024	House	Bungalow	c.1920	C
	26819 1028	House	Contemporary	c.1945	NC
Nicholas Street (South Side)					
	26820 203	House	Indeterminate	indeter.	NC
	26821 205	House	Indeterminate	c.1900	NC
	26822 309	House	Bungalow	c.1905	C
	26823 315	House	Bungalow	c.1910	C
	26824 321	commerical bldg	Contemporary	c.1970	NC
	26825 411	House	Bungalow	c.1920	C
	26826 419	House	T-plan	c.1890	NC
	26827 427	House	Queen Anne Cottage	c.1890	С
	26828 515	House	Ranch	c.1970	NC
	26829 NA	parking lot	NA	NA	NC
	26830 NA	parking lot	NA	NA	NC
	26831 NA	parking lot	NA	NA	NC
	26832 911	House	Bungalow	c.1920	C
	26833 917	House	Bungalow	c.1929	C
	26834 1005	House	T-plan	c.1885	C
	26835 1017	House	T-plan	c.1885	C
	26836 1021	House	Central-passage	c.1860	NC
	26837 1027	House	Bungalow	c.1920	С
Bayou Street (North Side)	20001 2001				
	26838 318	House	Dutch Colonial	c.1910	C
	26839 322	House	Indeterminate	c.1980	NC
	26840 410	House	Vernacular	1883/1912	C
	26841 414	house	Vernacular	1883/1912	C
	26842 502	House	Hall-and-Parlor	c.1870	NC
	26843 510	House	Vernacular	c.1890	NC
	26844 514	Dr. J.P. Reynolds House	Vernacular	1844	NC
	26845 520	House	Queen Anne Cottage	c.1890	C
	26846 914	House	Contemporary	c.1950	NC
Bayou Street (South Side)					
	26847 319	House	Hall-and-Parlor	Indeter.	NC
	26848 327	house	Gabled-ell	indeter.	NC
	26849 407	house	Bungalow	c.1920	C
	26850 411	house	Gabled-ell	c.1900	C
	26851 413	house	shotgun	c.1890	C
	26852 421	house	Hall-and-Parlor	c.1900	C
	26853 425	house	Hall-and-Parlor	c.1890	C
	26854 NA	parking lot	NA .	NA	NC
	26855 515	commerical bldg	Ranch	c.1980	NC
			Contemporary	c.1960	NC
	26856 1003	abartment blug			
	26856 1003 26857 1019	apartment bldg commerical bldg	Control of the Contro	1975	
	26856 1003 26857 1019 26858 NA	commerical bldg parking lot	Contemporary NA		NC NC

	35050 535	200 CONTRACTOR (1970)	Db	c.1970	NIC
	26859 626	commerical bldg	Ranch		NC
	26860 NA	parking lot	NA	NA	NC
CO. NO. CO. CO. CO. CO. CO. CO. CO. CO. CO. C	26861 920	House	Central-passage	c.1880	C
Prairie Street (South Side)			9		
	26862 611	house	Pyramidal-roof	c.1920	NC
	26863 615	house	Gabled-ell	c.1905	C
	26864 623	house	Queen Anne Cottage	c.1900	C
	26865 625	house	shotgun	c.1900	C
	26866 627	house	Indeterminate	c.1890	NC
	26867 711	house	Gabled-ell	c.1900	C
	26868 715	house	Gable-front	c.1880/c.191	C
	26869 717	house	Gabled-ell	c.1950	NC
	26870 723	house	Bungalow	c.1940	NC
	26871 727	house	shotgun	c.1900	NC
	26872 731	house	Gabled-ell	c.1900	C
	26873 803	house	American four-square	c.1910	C
	26874 807	house	Bungalow	c.1920	C
	26875 811	house	T-plan	c.1900	C
	26876 815	house	T-plan	c.1890	C
	26877 819	house	T-plan	c.1890	C
	26878 823	house	Ranch	c.1900	NC
	26879 903	house	Bungalow	c.1920	C
	26880 907	house	T-plan	c.1890	NC
	26881 911	house	Gabled-ell	c.1890	NC
	26882 915	house	Dutch Colonial	c.1890	NC
	26883 917	commerical bldg	Vernacular	c.1900	NC
	26884 921	house	Free Classic	c.1910	NC
Willow Street					
	26885 312	gas station	Craftsman	c.1920	C
0	26886 412	house	Bungalow	c.1920	NC
	26887 414	house	Gable-front	c.1950	NC
	26888 426	house	Vernacular	c1950	NC
	26889 NA	vacant lot	NA	NA	NC
	26890 510	commerical bldg	Vernacular	c.1950	NC
	26891 610	house	Vernacular	c.1970	NC
	26892 708	commerical bldg	Vernacular	c.1970	NC
	26893 714	commerical bldg	Vernacular	c,1980	NC
	26894 810	house	Vernacular	c.1950	NC
	26895 822	house	Vernacular	c.1950	NC
	26896 920	house/commercial bldg	Vernacular	c.1940	NC
	26897 924	House	Bungalow	c.1920	NC
	26898 928	commerical bldg	Vernacular	c.1950	NC
	26899 NA	Greenlawn Cemetery	NA	1788-presen	C
	26900 NA	Red Banks Trace Historical Marker	NA	c.1780	C
	20000 1174	The same index instantial relations	and)	2127.000	~

Vincennes Historic District 2013 Inventory Data

-- North/South Streets

Survey #	St. #	Type	Style	Const. dt.	rating	2013 Status N	lotes
Culbertson Boulevard (West Side)	Philippine I manufacture and the		MONTH SHARTON STATE AND	e Telephone Manager and	MACHINE.	APPENDED TO SERVICE STATE SHE	Control of the Contro
	26901 NA	concrete wall	NA	1930	C		
	26902 NA	Pumphouse	Vernacular	c.1950	NC		
	26903 NA	House	Hall-and-parlor	c.1900	С		
Culbertson Boulevard (East Side)							
, , , , , , , , , , , , , , , , , , , ,	26904 NA	Brick street	NA	1913	C		
North 1st Street (West Side)			A2543	THE RESERVE			
	26905 NA	Charles Gratior Historical Marker	NA	1779	C		
	26906 NA	George Rogers Clark historical Marker	NA	1779	c		
	26907 NA	George Rogers Clark historical Marker	NA	1779	c		
	26908 NA	Parking lot	NA	NA	NC		
	26909 2	Hellert Saloon	Italianate	c.1900	C		
	26910 16	Terre Haute Brewing Company	Mission Revival	1902	N	т	homas Campbell, architect
	26911 20	Commercial bldg	Vernacular	1890	c		norms campoen, arantees
	26912 NA	Commercial bldg	Vernacular	c.1975	NC		
	26913 26	Allen B. Daniel Building	Federal	1839	N		
	26914 104	Commercial bldg	Vernacular	c.1915	C		
	26915 104	Atlas Mills	Vernacular	c.1920	c		
	26916 104	Baltic Mills	NA	1936	C		
	26917 NA	Parking lot	NA	NA	NC		
	26918 NA	brick sidewalk	NA NA	NA NA	NC		
	26919 NA	Vacant lot			NC		
	26920 406		NA	NA 1885/1984		Deve	
		Vincennes Foundry & Machine Co.	NA		N	Demo	
	26921 NA	Parking lot	NA	NA 1000	NC		
	26922 406	Medical Bldg	Contemporary	1988	NC		
	26923 NA	Parking lot	NA	NA	NC		
	26924 NA	Parking lot	NA	NA	NC	0-2000000000	
	26925 518	House	American four-square	c.1910	c	Demo	
	26926 528	House	Central-passage	c.1895	С		
	26927 602	Commercial bldg	Vernacular	c.1890	C		
	26928 NA	Vacant lot	NA	NA	NC		
North 1st Street (East Side)					580		
	26929 NA	Northwest Territory Monument	NA	1787	N		
	26930 NA	Knox County Gold Star Honor Roll Monument	NA	1937	N		
	26931 NA	Commercial bldg	Vernacular	c.1890	NC.		
	26932 19	John M. Murphy Tavern	Italianate	1899	N		
	26933 27	Commercial bldg	Vernacular	c.1890	C		
	26934 29	Commercial bldg	Vernacular	c.1885	С		
	26935 NA	brick sidewalk	NA	1913	c		
4.)	26936 NA	Vacant lot	NA	NA	NC		
	26937 NA	brick sidewalk	NA	1913	C		
	26938 NA	Parking lot	NA	NA	NC		
	26939 NA	Parking lot	NA	NA	NC		
	26940 NA	Shed	NA	c1970	NC		
	26941 401	Commercial bldg	Vernacular	c.1930	c		
	26942 407	Elizabeth Leeds House	Shotgun	c.1880	N		
	26943 409	Anna Butler-Jennie Clark House	Shotgun	c.1880	C		
	26944 411	House	Gable-front	c.1885	C		
	26945 413	Commercial bldg	Vernacular	c.1900	C		

South 2nd Street (West Side)

26946 NA	Parking lot	NA	NA	NC	
26947 NA	Jefferson Davis Historical Marker	NA	NA	С	
26948 509	Michel Brouillet House	Creole Cottage	c.1806	0	NR; HABS
26949 515	house	Side-hall/Italianate	1906	С	
26950 517	George W. Hanes House	l-house	c.1880	С	
26951 601	House	Central-passage	c.1860	С	
26952 605	House	Bungalow	c.1925	c	
26953 611	House	Gabled-ell	c1900	C	
26954 615	Paul Schultz House	Gabled-ell	c.1910	c	
26955 617	Christian W. Schultz House	Queen Anne Cottage	1903	c	
20555 017	Constian V. Schule House	queen Aime cottage	1303	C	
26956 519	Helen Allen House	Vernacular	1914	NC	
26957 401	Park	NA	1933	С	
26958 425	House	Contemporary	c.1950	NC	
26959 401	Clark Memorial Visitor's Center	Vernacular	c.1960	C	
26960 NA	Fort Sackville Historical marker	NA	NA NA	C	
	Francis Vigo Statue	NA	1936	N	John Angel , sculptor
26961 NA	Wabash River Historical Marker	NA NA	NA	C	Joint Anger, Sculptor
26962 NA					
26963 NA	Park	NA NA	NA	NC C	
26964 NA	Fort Sackville Historical marker	NA Namini	NA 1022		ND Fraderic C Disease architect
26965 NA	George Rogers Clark Memorial	Neoclassical	1932	0	NR; Frederic C. Hirons, architect
26966 NA	USS Vincennes Historical Marker	NA	NA	NC	
26967 NA	Francois marie Bissot, Sieur de Vincennes H		NA 1017	C	
26968 2	Second National Bank	Neoclassical	1912	8.372	
26969 10	Cincinnati & St. Louis Exchange Saloon	Vernacular	c.1858	С	
26970 12	Phillip Schumacher Building	Italianate	1872	С	
26971 14	Commercial bldg	Vernacular	c.1920	С	
26972 16	Commercial bldg	Vernacular	c.1935	С	
26973 20	Commercial bldg	Vernacular	c.1935	С	
26974 24	Commercial bldg	Italianate	c.1905	N	
26975 28	Commercial bldg	Contemporary	c.1965	NC	
26976 NA	Parking lot	NA	NA	NC	
26977 NA	Francis Vigo House Historical Marker	NA	1800	C	
26978 NA	Grand Opera House Historical Marker	NA	1858	С	
26979 NA	brick sidewalk	NA	c.1994	NC	
26980 NA	Second State Bank Historical Marker	NA	NA	C	
26981 114	Second State Bank	Greek Revival	1838/1966	0	NR; HABSI
26982 118	Commercial bldg	Vernacular	c.1930	C	
26983 202	Commercial bldg	Contemporary	c.1979	NC	
26984 NA	Parking lot	NA	NA	NC	
26985 NA	Vacant lot	NA	NA	NC	
26986 302-310	Commercial bldg	Contemporary	c.1915/c.1985	C	
26987 NA	Parking lot	NA	NA	NC	
26988 328	E. Blerhaus & Sons Grocery	Romanesque Revival	1901	N	Thomas Campbell, architect
26989 402-404	John Hoffman Store	Italianate	1892	N	Peter Sertel, contractor
26990 410	House	Vernacular	c.1915	C	The state of the s
26991 414	House	Queen Anne	c.1900	C	
26992 418	House	American four-square	c.1915	c	
26993 424	House	Bungalow	c.1925	c	
26994 426	House	Free Classic	c.1895	N	
26995 430	House	Free Classic	c.1895	С	
26996 504-506	House	Free Classic	c.1900	N	

( <u>*</u>						
	26998 510	House	Colonial Revival	c.1915	N	
	26999 520	House	American four-square	c.1910	C	
	27001 524	House	American four-square	c.1910	С	
	27002 602	House	Queen Anne Cottage	c.1890	С	
	27003 610	House	American four-square	c.1900	C	
	27004 616	House	Gable-front	c.1910	NC	
	27005 NA	Parking lot	NA	NA	NC	
	27006 624	J.M. Duesterberg Building	Italianate	1893	C	
	27007 706	Commercial bldg	Vernacular	c.1920	C	
	27008 NA	Parking lot	NA	NA	NC	
	27009 NA	Parking lot	NA	NA	NC	
South 2nd Street (East Side)						
***************************************	27010 526	House	Vernacular	c.1910	NC	
	27011 516	House	Gabled-ell	c.1900	C	
	27012 512	House	Queen Anne Cottage	c.1890	С	
	27013 424	House	t-plan/Queen Anne	c.1895	NC	
	27014 422	House	Contemporary	c.1980	NC	
	27015 408	House	Double-pen	c.1880	С	
	27016 404	House	Ranch	c.1965	NC	
	27017 306	House	Gable-front	c.1900	C	
	27018 302	Robert H. Perry House	Gabled-ell	1907	c	
	27019 NA	Park	NA NA	NA .	c	
	27020 12	Hoffman House	Vernacular	1946	c	
North 2nd Street (East Side)	27020 12	Tionnarriouse	Vertideator	22,10	77	
Horat Zila Sacce (case side)	27021 11-13	John Ebner Building	Vernacular	1860/1895	N	Thomas Campbell, architect
	27022 NA	Parking lot	NA	NA	NC	
	27023 101	John Morone Saloon	Vernacular	c.1898/1967	C	
	27024 NA	Ellis Mansion Historical Marker	NA	1838	С	HABSI
	27025 111	Judge Abner T. Ellis House	Greek Revival	1838	N	
	27026 119	Samuel Judah Building	Vernacular	c.1860	C	
	27027 121	Samuel Judah Building	Indeterminate	1878	NC	
	27028 125	Commercial bldg	Indeterminate	Indeter.	NC	
	27029 127	Samuel Judah Building	Italianate	1860	c	
	27030 207	E. Bierhaus & Sons Building	Italianate	1891	N	
	27031 211	Commercial bldg	Italianate	1893	С	
	27032 219	Commercial bldg	Italianate	1894	C	
	27033 225	Allen B. Daniels House	I-house/Greek Revival	1849	N	
	27034 307	Commercial bldg	Contemporary	c.1980	NC	
	27035 NA	Parking lot	NA	NA	NC	
	27036 321	L. Park Colenbaugh Building	Vernacular	1907	С	
	27037 NA	Parking lot	NA	NA	NC	
	27038 401	Commercial bldg	Vernacular	c.1870	С	
	27039 NA	Parking lot	NA NA	NA NA	NC	
	27040 415	L. Park Colenbaugh Building	Colonial Revival	1911	C	
	27041 421	House	Vernacular	c.1890	c	
	27042 425	House	Central-passage	c.1860	c	
	27043 427	House	American four-square	c.1910	c	
	27043 427	House	Bungalow	c.1920	c	
	27045 501	Esco Walk house	Queen Anne	1893	c	
	27046 509	House	Gable-front	c.1900	c	
	27040 503	House	Ranch	c.1985	NC	
	27048 515	P.J. Barns House	T-plan	1910	c	Campbell & osterhage, architects
	27048 515	House	Queen Anne Cottage	c.1895	c	
	W. C. L. J. J. L.	1,5000	Tarania antespe	300.5124,505	Sec. A.	

	27050 603	House	Free Classic	c.1900	C
	27051 607	House	Vernacular	c.1900	C
	27052 609	House	Contemporary	c.1980	NC
	27053 613	Samuel Judah-John I. Baty House	Double-pile	1824/1840	C
	27054 615	Dr. J. T. Baty Historical Marker	NA	c.1830	C
	27055 619	House	Contemporary	c.1970	C
	27056 703-705	J & F Merchant Building	Vernacular	1912	C
	27057 707	Commercial bldg	Vernacular	c.1948	C
	27058 NA	Parking lot	NA	NA	NC
	27059 713	Pomil house	Italianate	1903	С
	27060 715	Peter Pomil Building	Italianate	c.1880	NC
	27061 717	Ralph Westfall Building	Vernacular	1947	С
	27062 805-807	August Bolk Building	Vernacular	1917/1930	С
	27063 809	Commercial bldg	Contemporary	c.1975	NC
	- 27064 821		Contemporary	c.1975	NC
	27065 901-903	garage Albert E. Schory Building	Vernacular	c.1898/1967	c
		- 1/10 T. C.	Pyramidal-roof	c.1890	c
	27066 905	House	Pyramidal-roof	c.1900	c
	27067 909	House	Vernacular	c.1880	C
	27068 911	House	Gable-front	c.1910	C
	27069 913	House		1990	NC
- N - 1- 161 161 161 1	27070 925	Commercial bldg	Contemporary	1990	INC
South 3rd Street (West Side)	37074 534	Having	Ruperlaur	c.1920	C
	27071 531	House	Bungalow		C
	27072 529	House	Bungalow	c.1920	C
	27073 527	House	Shotgun	c.1900	C
	27074 523	House	Hall-and-parlor	c1900	C
	27075 519	House	Bungalow	c.1920	C
	27076 515	House	Queen Anne Cottage	c.1905	C
	27077 511	House	Vernacular	c.1910	
	27078 503	House	Gabled-ell	c.1920	NC
	27079 423	House	Central-passage	c.1900	C
	27080 417	House	Queen Anne	c.1900	C
	27081 415	House	Vernacular	c.1905	C
	27082 411	Schotz House	Dutch Colonial	c.1912	C
	27083 403	House	American four-square	c.1910	C
	27084 313	House	I-house	c.1880	С
	27085 309	Commercial bldg	Vernacular	c.1920	NC
	27086 305	House	Bungalow	c.1925	C
	27087 301	House	Bungalow	c.1925	C
	27088 NA	Parking lot	NA	NA	NC
	27089 NA	Clock	NA	NA	C
	27090 19	Commercial bldg	Vernacular	c.1905	С
	27091 15	Commercial bldg	Italianate	c.1895	C
	27092 NA	Commercial bldg	Vernacular	c.1940	NC
North 3rd Street (East Side)					
	27093 20	Commercial bldg	Vernacular	c.1945	NC
	27094 NA	Parking lot	NA	NA	NC
	27095 102	Commercial bldg	Contemporary	c.1965	NC
	27096 NA	Parking lot	NA	NA	NC
	27097 NA	Parking lot	NA	NA	NC
	27098 210	Apartment Building	Craftsman	c.1905	C
	27099 218	House	Free Classic	c.1905	С
	27100 302	House	Bungalow	c.1920	C

Campbell & Osterhage, architects

Peter Sertel, builder

			\$ 5C#		es.V.
	27101 302	House	American four-square	1915	С
	27102 304	House	American four-square	1915	C
	27103 306	House	American four-square	1915	C
	27104 308	House	American four-square	1915	C
	27105 322	House	American four-square	1915	C
	27106 326	House	American four-square	1915	C
	27107 402	House	American four-square	1915	C
	27108 406	House	Vernacular	c.1915	C
	27109 410	House	Side-hall plan	c.1905	C
	27110 416	House	Prairie	c.1930	C
	27111 420	House	Gabled-ell	c.1950	NC
	27112 506	Henry Cauthorn House	Italianate	1866	N
	27113 520	House	Colonial Revival	c.1940	C
	27114 522	House	Italianate	c.1875	С
	27115 602-604	Apartment Building	Contemporary	c.1955	NC
	27116 612	Benjamin Knirihm House	Central-passage	1876	C
	27117 622	Dora Hackman House	Italianate	1880	C
	27118 708	House	Queen Anne Cottage	c.1900	C
	27119 712	House	Queen Anne Cottage	1900	C
	27120 906	House	Gabled-ell	c.1910	C
	27121 NA	Vacant lot	NA	NA	NC
	27122 912	House	T-plan	c.1910	C
	27123 914	House	T-plan	c.1910	C
	27124 916	House	T-plan	c.1910	C
	27125 928	House	Contemporary	c.1950	NC
South 3rd Street (East Side)					
	27126 528	House	Contemporary	c.1890/c.1980	NC
	27127 524	House	T-plan	c.1900	C
	27128 520	House	Queen Anne Cottage	c.1890	C
	27129 514	House	T-plan	c.1900	C
	27130 510	House	Bungalow	c.1920	C
	27131 506	House	Bungalow	c.1920	C
	27132 502	House	Bungalow	c.1920	С
	27133 420	John D. LaCroix House	Federal	c1855/c1938	N
	27134 412	Jacob Cassell House	Side-hall plan/Greek Revival	1886	С
	27135 314	John Dedrie House	French Colonial	c.1867	0
	27136 304	House	Central-passage/Federal	c.1840	N
	27137 226	House	Queen Anne	c.1903	C
	27138 222	House	Free Classic	c.1903	С
	27139 216	House	Colonial Revival	c1940	C
	27140 118	House	Vernacular	c.1865	C
	27141 104	Commercial bldg	Contemporary	c1990	NC
	27142 NA	Parking lot	NA	NA	NC
North 3rd Street (East Side)		0.30 9.0	11.2	110	
	27143 NA	Parking lot	NA	NA	NC
	27144 27	Commercial bldg	Vernacular	c.1900	C
	27145 101	Commercial bldg	Contemporary	c.1965	NC
	27146 NA	Parking lot	NA	NA	NC
	27147 NA	Parking lot	NA Santamanana	NA 6 1970	NC NC
	27148 201-203	Apartment Building	Contemporary	c.1970	C
	27149 217	Bowers-Lescher Sanitorium House	Vernacular American four-square	c.1910 c.1910	c
	27150 221	J. B. LaPlante House	Italianate	1888	C
	27151 303	1. p. raniante nonze	Italianace	1000	C

South 4th Street (West Side)

North 4th Street (West Side)

27452 707	1.5.1.51. 1.77		1000	
27152 307 27153 311	J. B. LaPlante House J. B. LaPlante House	Queen Anne Free Classic	1888 1889	N C
	Charles LaPlante House	Queen Anne	1873	C
27154 317				C
27155 321	Charles LaPlante House	Free Classic	1893 1893	c
27156 329	Charles LaPlante House	Queen Anne		
27157 401	P.E. LaPlante House	T-plan	c.1890	C
27158 403	P.E. LaPlante House	T-plan	c.1890	C
27259 411	House	Colonial Revival	c.1925	С
27160 415	House	Contemporary	c.1980	NC
27161 419	House	Prairie	c.1910	С
27162 423	House	Ranch	c.1985	NC
27163 429	House	Vernacular	c.1890	С
27164 501	Henry V. Somes House	American four-square	1901	C
27165 509	House	Pyramidal-roof	c.1910	NC
27166 515	House	Cottage	c.1880	C
27167 523	Duplex	Italianate	c.1875	C
27168 611	House	Free Classic	c.1910	C
27169 623	House	Gable-front	c.1900	C
27170 709	House	Free Classic	c.1905	N
27171 711	House	Bungalow	c.1915	C
27172 803	Commercial bldg	Contemporary	c.1925/1985	NC
27173 NA	Parking lot	NA	NA	NC
27174 903	Commercial bldg	Shotgun	c.1910	C
27175 909	Commercial bldg	Ranch	c.1990	NC
27176 911-915	Duplex	Vernacular	c.1910	C
27177 917	House	Contemporary	c.1975	NC
27178 611	House	Vernacular	c.1960	NC
27179 601	House	Bungalow	c.1935	C
27180 533	House	Colonial Revival	c.1955	NC
27181 527	House	Vernacular	c.1945	NC
27182 NA	Vacant lot	NA	NA	NC
27183 519	W. F. Holman House	I-house	c.1895	C
27184 513	House	T-plan	c.1895	C
27185 509	House	T-plan	c.1900	C
27186 501	House	T-plan	c.1910	C
27187 425	House	Gabled-ell	c.1910	C
27188 421	House	Bungalow	c.1910	C
27189 415	House	T-plan	c.1910	C
27190 307	Apartment Building	Contemporary	c.1900	NC
27191 235	House	Gable-front	c.1900	C
27192 225	House	Vernacular	c.1910	C
27193 219	House	Side-hall plan	c.1880	C
27194 211	House	Ranch	c.1960	NC
27195 207	Anton Kapps House	Vernacular	1886	C
27196 NA	Parking lot	NC	NA	NC
27197 NA	Park *	NC	NA	NC
27198 15	Commercial bldg	NC	c.1900	NC
27199 7	Commercial bldg	NC	c.1900/1970	NC
27200 18-30	Commercial bldg	Modern	c.1930/1970	NC
27201 102	Maxwell Showroom	Vernacular	1915	c
27202 NA	Parking lot	NA	NA	NC
	The state of the s			

Louis Osterhage, architect

South 4th Street (East Side)

27203 NA	Parking lot	NA	NA	NC
27204 222	William Heberd House	Double-pen/Greek Revival	1863/1931	N
27205 NA	Niblack Mansion Historical Marker	NA	1813-1834	C
27206 318	House	Gabled-ell	c.1915	c
27207 324	John T. Boyd House	Queen Anne	1898	N
27208 404	William J. Wise House	Federal/ Italianate	1859	0
27209 420	House	Dutch Colonial	c.1900	C
27210 422	Frank L. Oliphant House	Colonial Revival	1905	0
27210 422	House	Free Classic	c.1910	c
27212 430	John T. Oliphant House	Queen Anne Cottage	1911	N
27212 430	General Henry Knirihm House	Side-hall plan/Italianate	c.1872	C
27213 504	House	American four-square	c.1910	c
27215 518	House	American four-square	c.1910	c
27215 518	House	Vernacular	c.1900	C
27217 612	House	Bungalow	c.1920	NC
27217 612	House	Gable-front	c.1900	C
27219 622	House	Craftsman	c.1900	N
			c.1870	C
27220 704	House	Hall-and-parlor	77.77.77.77	C
27221 708	House	Cottage	c.1900 c.1910	N
27222 720	August Heinekamp house	Colonial Revival	c.1910	NC
27223 804	House	Hall-and-parlor		C
27224 814	House	American four-square	c.1910	C
27225 820	House	Gabled-ell	c.1900 c.1900	C
27226 824	House John Kilfoil house	gable-front/Queen Anne		NC
27227 828	John Kilfoli house	Vernacular	1890	NC
27228 608	House	Vernacular	€1950	NC
27229 504	House	Colonial Revival	c.1940	C
27230 534	House	Queen Anne Cottage	c.1890	C
27231 532	Commercial bldg	Vernacular	c.1900/1980	NC
27232 530	House	Cottage	c.1900	C
27233 528	House	Gable-front	c.1890	C
27234 526	House	Cape Cod	c.1945	NC
27235 514	House	T-plan	c.1880	NC
27236 510	House	Bungalow	c.1920	C
27237 504	House	American four-square	c.1920	C
27238 422	Jacob Kuhn House	1-house	c.1870	N
27239 420	House	American four-square	c.1920	NC
27240 418	House	American four-square	c.1920	NC
27241 416	House	Bungalow	c.1920	C
27242 412	House	Bungalow	c.1920	C
27243 408	House	Bungalow	c.1920/1980	C
27244 404	House	Bungalow	c.1920/1980	NC
27245 320	Gardner Undertaking Garage	Vernacular	1910	C
27246 236	House	Vernacular	c.1880/1980	NC
27247 232	House	Vernacular	c.1880	C
27248 222	House	Central-passage	c.1850	C
27249 212	House	Bungalow	1910	N
27250 204	John Hartigan House	Eclectic	1898	0
27251 106	Commercial bldg	Vernacular	c.1965	NC
27252 NA	Parking lot	NA	NA	NC
27253 24	Commercial bldg	Vernacular	c.1880	NC
27254 NA	Parking lot	NA	NA	NC

Robert Laird, builder

	27255 12	a) Couleb P Cons Puilding	Negation	c.1907	C	
North Ath Street (Fast Side)	2/255 12	N. Smith & Sons Building	Neoclassical	C.1907	C	
North 4th Street (East Side)	27256 17	Mrs. E.J. Loten Building	Neoclassical	1901	C	John W. Gaddis, architect
	27257 19	Kixmiller Auto Showroom	Neoclassical	1919	c	John W. Gadois, architect
	27258 215	House	American four-square	c.1910	C	
		Samuel Wise House		1839	N	
	27259 303		Side-hall plan			
	27260 309	E. Clinton Reel House	Colonial Revival	c.1920	c	
	27261 315	House	American four-square	c.1910		
	27262 319	William E. Brown House	Greek Revival	1855/1936	N	
	27263 411	First Methodist Episcopal Church	Richarsonian Romanesque	1899/1918	0	Campbell & Osterhage, architects
	27264 417	Office	Contemporary	1959	NC	
	27265 NA	Parking lot	NA	NA:	NC	
	27266 503	Prosper Eluere House	Queen Anne	1886	N	
	27267 525	St. Rose Academy	Contemporary	1963	NC	Lester Routt, architect
	27268 603	House	Queen Anne	c.1890/1970	NC	
	27269 609	House	Central-passage	c.1860/c.1920	NC	
	27270 NA	Parking lot	NA	NA	NC	
	27271 615	House	American four-square	c.1910	C	
	27272 623	Will Heinekamp House	Bungalow	c.1915	C	
	27273 703	House	Ranch	c.1970	NC	
	27274 707	House	Queen Anne Cottage	c.1900	C	
	27275 713	House	Gable-front	c.1900/c.1980	NC	
	27276 813	House	American four-square	c.1910	NC	
	27277 817	House	Vernacular	c.1870	NC	
	27278 821	House	Bungalow	c.1920	NC	
	27279 823	House	Bungalow	c.1920	C	
	27280 825	House	Bungalow	c.1920	C	
	27281 NA	Vacant lot	NA	NA	NC	
South 5th Street (West Side)						
	27282 625	House	NA	c.1980	NC	
	27283 615	House	Indeterminate	c1900/c1980	NC	
	27284 529	House	Queen Anne	c.1890/c.1930	NC	
	27285 525	House	Queen Anne Cottage	c.1890	C	
	27286 NA	House	Bungalow	c.1920	C	
	27287 515	House	Hall-and-partor	c.1860	C	
	27288 421-419	House	Vernacular	c.1890	C	
	27289 415	House	Cruciform	c.1910	NC	
	27290 409	House	Ranch	c.1960	NC	
	27291 403	House	T-plan	c.1880/c.1980	NC	
	27292 307	Commercial bldg	Contemporary	c.1970	NC	
	27294 303	House	T-plan	c.1890	NC	
	27295 229	House	Queen Anne Cottage	c.1890/1960	NC	
	27296 223	House	Queen Anne Cottage	c.1890/1960	NC	
	27297 219	House	American four-square	c.1910	C	
	27298 215	House	Craftsman	c.1910	NC	
	27299 NA	Parking lot	NA	NA	NC	
	27300 27	Commercial bldg	Vernacular	c.1900	NC	
North 5th Street (West Side)						
	27301 26	Commercial bldg	Vernacular	c.1960	NC	
	27302 36	Commercial bldg	Contemporary	c.1930	NC	
	37303 102	Commercial bldg	Contemporary	c.1950	NC	
	27304 NA	Early Campus of Vincennes Historical marker	NA	1853-1953	C	
	27305 NA	Parking lot	NA	NA	NC	

	27306 NA	Commercial bldg	Art Moderne	c.1940	C	
	27307 302	Otto Ritterskamp House	Dutch Colonial	c.1909	C	
	27308 404	Henry Redelsheimer House	Free Classic	1910	C	
	27309 408	House	Dutch Colonial	c.1920	N	
	27310 414	House	Gable-front/ Greek Revival	c.1860	C	
	27311 418	House	Free Classic	c.1905	0	
	27312 422	John W. Gaddis House	Queen Anne	1890	N	John W. Gaddis, architect
	27313 428	John Wilhelm House	Queen Anne Cottage	1887	N	Peter Sertel, builder
	27314 NA	Parking lot	NA NA	NA	NC	, , , , , , , , , , , , , , , , , , , ,
	27315 602	St. John's Parsonage	Ranch	c.1960	NC	
	27316 612	St. John School	Romanesque Revival	1903	N	
	27317 NA	St. John School	Functional	1957	NC	
	27318 622	St. John Evangelical United Brethren Church	Gothic Revival	1886/1935	0	John W. Gaddis, architect
	27319 702	House	Free Classic	c.1900	N	John W. Gadela, Granica
	27320 708	House	Free Classic	c.1900	C	
	27321 NA	Vacant lot	NA	NA	NC	
	27322 802	House	American four-square	c.1910	nC	
				c.1900	NC	
	27323 804	House House	gable-front	c.1910	C	
	27324 808		American four-square		NC	
	27325 810	House	Queen Anne Cottage	c.1880 1857	C	
	27326 820	Catherine Goudy House	I-house/Greek Revival Bungalow	c.1920	NC	
	37327 824	House	THE STATE OF THE S	c.1920	C	
	27328 828 27329 NA	House Vacant lot	Bungalow NA	NA NA	NC	
		House	Double-pile	c.1900	C	
	27330 906	Commercial bldg	Contemporary	c.1980	NC	
South 5th Street (East Side)	27331 910	Commercial blug	Contemporary	C1360	INC	
South 5th Street (East Side)	27332 NA	Parking lot	NA	NA	NC	
			Vernacular	c.1890	C	
	27333 526	House		NA	NC	
	27334 520	Vacant lot	NA National and an also	C1910	C	
	27335 512	House	Hall-and-parlor		NC	
	27336 508	House	Free Classic	c.1905		
	27337 504	House	Queen Anne	c.1890	N	
	27338 420	House	Greek Revival	c.1850	NC	
	27339 416	Jacob Weissenbach House	Central-passage	1872	0	
	27340 404	Frank Weiler House	Colonial Revival	1909	N	
	27341 314	House	Vernacular	c.1920	NC	
	27342 308	House	I-house	c.1870	С	
	27343 232	House	American four-square	c.1910	C	
	27344 226	House	Cottage	c.1880	C	
	27345 222	House	Crudform	c.1900	NC C	
	27345 214	House	Cruciform	c.1910 c.1960	NC	
	27347 202	House	Vernacular			
	27348 NA	Parking lot	NA	NA NA	NC NC	
North Fab Carron (From Cide)	27349 NA	Parking lot	NA	NA	INC	
North 5th Street (East Side)	27250 404	16 B 1 C 1 C 1	Gothic Revival	1884/1899	0	John H. Stern & John W. Gaddis, architects
	27350 101	Vincennes Presbyterian Church				John H. Stern & John W. Gadois, architects
	27351 NA	Tennis Court	NA Superalaus	NA 5 1845	NC	
41	27352 423	House	Bungalow	c.1945	NC	
	27353 427	Eugene Hack House	Queen Anne	1888	0	
	27354 NA	Parking lot	NA Control	NA -1000	NC	
	27355 607-609	Duplex	Contemporary	c.1960	NC	
	27356 615	House	Ranch	c.1960	NC	

	27357 713	House	American four-square	c.1920	C		
	27358 717	House	American four-square	c.1920	C		*
	27359 723	House	Bungalow	c.1915	C		
	27360 805	House	Colonial Revival	c.1915	c		
	27361 809	House	American four-square	c.1900	С		
	27362 813	House	Gable-front	c.1900	C		
	27363 815	House	Hall-and-parlor	c.1860	c		
	27364 819	House	Gable-front	c.1865	C		
	27365 903	House	Double-pen	c,1860	C		
South 6th Street (West Side)	21005 505	110000	Desire por	9,2000			
30001 001 30 001 (11 030 3130)	27366 801	Commercial bldg	Contemporary	c.1900	NC		
	27367 NA	Parking lot	NA	NA	NC		
	27368 527	House	Queen Anne Cottage	c.1890	C		
	27369 525	House	Queen Anne Cottage	c.1890	c		
	27370 521	House	Queen Anne Cottage	c.1890	C		
				c.1896	c		
	27371 519	House	T-plan	c.1980	NC		
	27372 501	Commercial bldg	Contemporary	c.1980	NC		
	27373 429	Commercial bldg	Contemporary	NA	NC		
	27374 NA	Parking lot	NA Burnelow		NC		
	27375 407	House	Bungalow	c.1900			
	27376 405	House	Bungalow	c.1920	NC		
	27377 403	House	Bungalow	c.1920	NC		
	27378 313	House	Vernacular	c.1910	NC		
	27379 309	House	Craftsman	c.1910	NC		
	27380 303	House	Free Classic	c.1900	C		
	27381 227	Commercial bldg	Indeterminate	indeter.	NC		
	27382 223	House	Cottage	c.1900	NC		
	27383 219	House	Pyramidal-roof	c.1910	C		
	27384 211	House	Queen Anne	c.1900	C		
	27385 103	Citizen's Bank Of Vincennes	Contemporary	c1980	NC		
	27386 29	Gas Station	Contemporary	c1990	NC		
North 6th Street (West Side)							
	27387 122	Commercial bldg	Contemporary	c.1970	NC		
	27388 216	William P. Ritterskamp house	Queen Anne	1901	0		Thomas Campbell, architect
	27389 222	House	T-plan	c.1880	C		
	27390 300	Clark Middle School	Collegiate Gothic	1927/1963	N		
	27391 400	Dr. George Von Knappe house	Romanesque Revival	1904	0		
	27392 408	House	Colonial Revival	1920	C		
	27393 414	C.H. DeBolt House	Queen Anne	1892	N		
	27394 424	Charles Bierhaus House	Queen Anne/Colonial Rev.	1894	0		Samuel K. Hannaford, architect
	27395 NA	Parking lot	NA	NA	NC		
	27396 602	William H. Vollmer House	Queen Anne	1909	N		
	27397 608	House	Free Classic	c.1910	C		
	27398 612	House	Gabled-ell	c.1910	C	Demo	
	27399 618	House	Queen Anne Cottage	c.1900	C		
	27400 622	Margaret Simpson house	Queen Anne Cottage	1898	C		
	27401 702	House	Italianate	c.1880	C		
	27402 708	House	Bungalow	c.1910	C		
	27403 710	L.B. Smith House	Second Empire Cottage	1877	C		
	27404 714	L.B. Smith House	Second Empire Cottage	1877	C		
	27405 722	House	Free Classic	c.1905	N		
	27406 810	House	T-plan	c.1895	c		
	27407 812	House	American four-square	c.1910	C		

	27408 816	House	Gable-front	c1900	C		
	27409 818	House	Gable-front	c1900	C		
	27410 820	House	T-plan	c.1895	C		
	27411 822	House	T-plan	c.1895	C		
	27412 824	Commercial bldg	Contemporary	c.1995	NC		
South 6th Street (East Side)		,,,,,,,,,,,,,,,,,,,,,,,,,,,,,,,,,,,,,,,					
	27413 702	Commercial bldg	Vernacular	c.1930	C		
	27414 626	Commercial bldg	Vernacular	c.1920	C		
	27415 NA	Parking lot	NA	NA	NC		
	27416 NA	Parking lot	NA	NA	NC		
	27417 NA	hospital	Contemporary	c.1970	NC		
	27418 402	Commercial bldg	Italianate	c.1895/1961	C		
	27419 314	Erhard Bogner House	Gable-front	1877	C		
	27420 304	House	Cruciform	c.1900	С		
	27421 226	House	Gable-front	c.1880	C		
	27422 222	House	American four-square	c.1910	C	Demo	Demo 1996
	27423 NA	Parking lot	NA	NA	NC		
	27424 202	Commercial bldg	Contemporary	c.1970	NC		
	27425 NA	Parking lot	NA	NA	NC		
	27426 NA	Parking lot	NA	NA	NC		
	27427 102	Commercial bldg	Art Moderne	c.1940	С		
	27428 18	Commercial bldg	Contemporary	c.1990	NC		
	27429 14	Commercial bldg	Vernacular	c.1935	С		
North 6th Street (East Side)	21 100 21	Commercial orag	A. H. M. H.		10		
nord our sections side,	27430 NA	Commercial bldg	Contemporary	c.1990	NC		
	27431 NA	Parking lot	NA	NA	NC		
	27432 NA	Parking lot	NA	NA	NC		
	27433 103	Commercial bldg	Contemporary	c.1994	NC		
	27434 117	House	Double-pile	c.1880	C		
	27435 211	Apartment Building	Contemporary	c.1975	NC		
	27436 215	House	Gable-front	c.1920	С		
	27437 221	House	Gabled-ell	c.1905	C		
	27438 223	J. S. Spiker House	Queen Anne	1909	c		
	27439 301	Clark Jr. High School	Neoclassical	1916	0		John W. Gaddis, architect
	27440 421	Vincennes Fortnightly Club	Renaissance Revival	1928	0		Lester Routt, architect
	27441 505	H.E. Peck-Joseph L. Bayard House	Italianate	c.1910	0		
	27442 521	House	Central-passage	c.1855	c		
	27443 603	House	Free Classic	c.1900	C		
	27444 609	House	Queen Anne	c.1910	N		
	27445 617	House	Queen Anne Cottage	c.1900	c		
	27446 619	House	American four-square	c.1910	c		
	27447 621	House	Gable-front	c.1890	C		
	27448 703	Duplex	Craftsman	1910	c		
	27449 709	House	American four-square	c1910	C		
	27450 711	House	Gable-front	c.1900	С		
	27451 713	House	Bungalow	c.1925	С		
	27452 715	House	Bungalow	c.1920	C		
	27453 801	House	Free Classic	c.1915	c		
	27454 813	House	Free Classic	c.1915	C		
	27455 815	House	Queen Anne Cottage	c.1915	c		
	27456 819	House	Queen Anne	c.1915	C		
	27457 825	Mifflin K. Thomas House	I-house	c.1870/1894	C		
	27458 827	House	Central-passage	c.1860	C		
		1702 Sec. 2		0.0304.03489			

	27459 901	Commercial bldg	Functional	c.1970	NC
	27460 911	House	Bungalow	c.1915	C
	27461 913	House	Bungalow	c.1920	C
	27462 927	Commercial bldg	Contemporary	c.1980	NC
South 7th Street (West Side)					
	27463 711	House	Ranch	c.1960	NC
	27464 625-621	Commercial bldg	Contemporary	c.1970	NC
	27465 615	House	Gable-front	c.1920/1990	NC
	27466 409	House	T-plan	c.1910	C
	27467 NA	Parking lot	NA	NA	NC
	27468 401	House	Bungalow	c.1925	C
	27469 305	Apartment Building	Ranch	c.1965	NC
	27470 303	House	Central-passage	c.1880	С
	27471 227	House	American four-square	c.1920	c
	27472 927	House	Contemporary	c.1960	NC
	27473 NA	Parking lot	NA	NA	NC
	27474 NA	Parking lot	NA	NA	NC
	27475 NA	Parking lot	NA .	NA	NC
	27476 NA	Parking lot	NA	NA	NC
North 7th Street (West Side)	73-10 (F-2170)		5.57-57.		(0.5/00)
	27477 NA	Parking lot	NA	NA	NC
	27478 NA	Parking lot	NA	NA	NC
	27479 30	Planke Brothers Building	Neoclassical	c.1913	N
	27480 102	Court House Annex	Contemporary	c.1970	NC
	27481 112	Commercial bldg	Indeterminate	indeter.	NC
	27482 114-116	C.G. McCord Building	Italianate	1902	C
	27483 118	Commercial bldg	Vernacular	c.1960	NC
	27484 120	Commercial bldg	Vernacular	c.1960	NC
	27485 122	Commercial bldg	Vernacular	c.1960	NC
	27486 124-132	Lazarus Noble Block	Vernacular	1869	C
	27487 208	Commercial bldg	Vernacular	c.1930	NC
	27488 NA	Parking lot	NA	NA NA	NC
	27489 402	Hall Brothers Building	Italianate	1874	C
	27490 404	Henry Hall Building	Italianate	1910	č
	27491 406	Commercial bldg	Vernacular	c.1880	NC
	27492 NA	Parking lot	NA .	NA .	NC
	27493 502	Vincennes Public Library	Collegiate Gothic	1919	0
	27494 502	Knox County Public Library	Contemporary	1978	NC
	27495 614	C.P> McGrady House	Gothic Revival	1859	C
	27496 622	Edward Watson House	Italianate	1878	0
	27497 704	House	Prairie	c.1915	0
	27498 720	House	Gabled-ell	c.1945	c
	27499 722	John Matters House	Side-hall plan	1860	c
	27500 804-806	Duplex	Italianate	c.1870	N
	27501 812	House	Free Classic	c.1890	C
	27502 820	Herman Wiegelt House	Vernacular	1883	C
	27503 822	House	Ranch	c.1950	NC
	27504 830	Commercial bldg	Indeterminate	c.1950/1970	NC
	27505 902	Commercial bldg	Vernacular	c.1915	C
	27505 902 27506 NA	Commercial bldg	Vernacular	c.1945	C
	27507 NA	Commercial bldg	Vernacular	c.1935	C
	27508 NA	Parking lot	NA NA	NA NA	NC
5	WIWOU INC.	Tarishing for	100	1103	144

South 7th Street (East Side)

	27509 520	Good Samaritan Hospital	Contemporary	1971	NC		
	27510 302	LaSalle School	Collegiate Gothic	1927	N		
	27511 228	House	T-plan	c.1900	NC		
	27512 226	House	Queen Anne	c.1910	C		
	27513 218	House	Bungalow	c.1925	C		
	27514 214	House	Ranch	c.1950	NC		
	27515 120	House	Central-passage	c.1900	C	Demo	
	27516 114	House	Double-pen	c.1870	NC		
	27517 NA	Parking lot	NA	NA	NC		
	27518 NA	Commercial bldg	Gable-front	c.1900	NC		
North 7th Street (East Side)		•					
,	27519 101	Knox County Courthouse		1873-1874	0		HABSI; Edwin May, architect
	27520 NA	Civil War Monument	NA	1861-1865	N		37
	27521 NA	Ten Commandments Monument	NA	1958	NC		
	27522 211	House	Craftsman	c.1925	С		
	27523 311	House	Hall-and-parlor	c.1900	NC		
	27524 317	House	American four-square	c.1910	C		
	27525 NA	Parking lot	NA .	NA	NC		
	27526 403	Allen McGrady House	Central-passage	c.1855	C		
	27527 409	House	Vernacular	c.1850/1910	c		
	27528 415	House	Colonial Revival	c.1915	C		
	27529 421	House	I-house/Federal	c.1840	N		
	27530 501	GAR Building	Vernacular	c.1900	C		
	27531 505	Commercial bldg	Vernacular	c.1950	NC		
			Vernacular	c.1960	NC		
	27532 511	Library Building		1888	C		Peter Sertel, builder
	27533 519	Frederic Hall House	Gabled-ell		NC		reter serter, bullder
	27534 523	Commercial bldg	Vernacular	c.1940/1970 1888	C		
	27535 527	John H. Schulze Building	Italianate		NC		
	27536 603	House	Central-passage	c.1860	C		John W. Gaddis, architect
	27537 607	J.M. Clark House	Queen Anne	1892	C		Joini W. Gaddis, ardinect
	27538 611	House	Queen Anne	c.1910	c		
	27539 617-619	Duplex	Vernacular	c.1895			
	27540 621	House	Craftsman	c.1920	NC		
	27541 NA	Parking lot	NA	NA 1250			
	27542 709-711	House	Double-pen/Greek Revival	c.1860	C		
	27543 715	House	Queen Anne Cottage	c_1900			
	27544 801	House	Indeterminate	indeter.	NC C	12	
	27545 805	House	Prairie	c.1920 c.1930	C		
	27546 809-811	House	Double-pen				
	27547 813-815	Jack Marsh Duplex	Vernacular	1883	C		
	27548 829	Commercial bldg	Contemporary	c.1975/1985	NC		
	27549 903	Commercial bldg	Contemporary	c.1975	NC		
	27550 917	Commercial bldg	Contemporary	c.1994	NC		Thomas Comphall prohitest
	27551 927	Joseph Risch Building	Vernacular	1903	C		Thomas Campbell, architect
200 200 200 200 200 200 200 200 200 200	27552 NA	Rotary Park Floral Urn	NA	1915	N		Louis Osterhage, architect
South 8th Street (West Side)	Carton trace (salara)	949700M		4000			
	27553 727	House	Hall-and-parlor	c.1900	C		
	27554 719	House	Shotgun	c.1900	C		
	27555 711	House	Colonial Revival	c.1930	C		
	27556 NA	Vacant lot	NA	NA	NC		
	27557 NA	Parking lot	NA Variation	NA a 1040	NC		
	27558 NA	Medical Building	Vernacular	c.1940	NC		
	27559 NA	Parking lot	NA	NA	NC		

	27560 231	House	Colonial Revival	c.1940	C
	27561 223	House	Queen Anne	c.1915	C
	27562 217	House	T-plan	c.1900	C
	27563 215	House	Bungalow	C,1910	C
	27564 209	House	Craftsman	c.1910	C
	27565 207	House	American four-square	c.1910	C
	27566 115	House	T-plan	c.1910	c
	27567 111	House	Queen Anne Cottage	c.1910	C
	27568 21	House	Queen Anne Cottage	c.1910	c
	27569 17	House	Ranch	c.1965	NC
	27570 9-13	Apartment Building	Contemporary	c.1990	NC
North 8th Street (West Side)	21510.5-15	Apar dirent banding	Contemporary	4250	110
(10.07.00.00.00.	27571 420	House	Vernacular	c.1935/1970	C
	27572 504	House	Italianate	c1874	N
	27573 510	House	Gabled-ell	c1910	С
	27574 520	House	Central-passage	c.1886	C
	27575 604	John Schulze House	Queen Anne	1901	c
	27576 608	House	Central-passage	c.1870	N
	27577 610	House	T-plan	c.1915	c
	27578 618	House	Hall-and-parlor	c.1900	C
	27579 702	Bethany Presbyterlan Church	Gothic Revival	1907	0
	27580 708	House	Gable-front	c.1915	c
	27581 712	House	American four-square	c.1920	c
	27582 716-718		Pyramidal-roof	c.1910	c
		Duplex			c
	27583 724	House	T-plan	c.1870/1890 1879	C
	27584 800	house	T-plan		C
	27585 808	house	Central-passage	c.1890	
	27586 812	House	Central-passage	c.1900	C
	27587 818	House	Ranch	c.1965	NC
	27588 824	House	Hall-and-parlor	c.1900	C
	27589 828	House	Central-passage	C1875	С
	27590 NA	Vacant lot	NA	NA	NC
	27591 908	House	Gabled-ell	c,1880	C
	27592 912	House	Hall-and-parlor	c,1910	С
	27593 916	House	Central-passage	c_1900	С
E N SV E YE SVY	27594 922	House	Central-passage	C1920	C
South 8th Street (East Side)	National Company	T400-300	02Ya40095075550 aVV500	1000000	
	27595 720	House	Vernacular	c.1870	NC
	27596 712	House	Queen Anne	c.1900	С
	27597 630	House	Colonial Revival	c.1940	С
	27598 624	House	Colonial Revival	c.1935	C
	27599 618	House	Colonial Revival	c.1935	С
	27600 NA	Parking lot	NA	NA	NC
	27601 NA	Parking lot	NA	NA	NC
	27602 312	House	Vernacular	c.1900	NC
	27603 308	House	Free Classic	c.1910	C
	27604 304	House	Queen Anne Cottage	c.1900	С
	27605 228	House	Ranch	c.1955	C
	27606 222	House	Ranch	c.1950	NC
	27607 218	House	Queen Anne Cottage	c.1905 _	C
	27608 214	House	Side-hall plan	c.1870	N
	27609 204	House	Vernacular	c.1900	C
	27610 208	House	American four-square	c.1915	C

	27611 124	House	Queen Anne Cottage	c.1905	C		
	27612 118	Joseph Hershey House	American four-square	1910	N		
	27613 112	House	American four-square	c.1915	N		
	27614 108	House	Contemporary	c.1980	NC		
	27615 102	House	Vernacular	c.1900	C		
North 8th Street (East Side)							
**************************************	27616 3	Commercial bldg	Contemporary	1970	NC		
	27617 NA	Commercial bldg	Contemporary	1970	NC		
	27618 135	Knox County Law Enforcment Center	Contemporary	1982	NC		Wayne & Larry Donovan . Architects
	27619 147	Knox County Sheriff's Residence/ Jail	Romanesque Revival	1903	0		John W. Gaddis, architect
	27620 NA	House	Queen Anne	c.1895	N		
	27621 303	House	Ranch	c.1965	NC		
	27622 503	House	American four-square	1915	c		
	27623 507	House	Cottage	c.1910	C		
	27624 603	House	T-plan	c.1900	C		
	27625 607	House	T-plan	c.1900	C		
	27626 611	House	Double-pen	c.1900	NC		
	27627 617	House	Gable-front	c.1900	C		
	27628 619	House	American four-square	c.1915/1994	NC		
	27629 703	St. John Lutheran School	Vernacular	c.1925/1958	NC		
	27630 707	St. John Evangelical Lutheran Church	Gothic Revival	1876	0		Wefel, architect
		House	I-house	c.1920	c		Treien di diffeet
	27631 803 27632 807	House	T-plan	c.1900/1965	C		
	27633 813	House	1-house	c.1890	c		
	27634 819	House	Gable-front	c.1880	c		
	27635 823	House	Bungalow	c.1925	c		
			Greek Revival	c.1865	C		
	27636 827	Henry Roesche House		c.1890	C		
	27637 903-905	Duplex	Double-pen		C		
	27638 909	House	Double -pen	c.1890			
	27639 911	House	American four-square	c.1910	C		
	27640 915	House	Double -pen	c.1890	C		
	27641 917	House	Queen Anne Cottage	c.1900	C		
	27642 923	August Kixmiller House	Queen Anne Cottage	1898	C		
South 9th Street (West Side)	27517 744	CAR (1.73)(200)	Francisco de Francisco	- 1005	N		
	27643 741	House	Second Empire	c.1895	C		
	27644 731	House	T-plan	c.1900	c		
	27645 727	House	Gable-front	c.1905	c		
	27646 725	House	T-plan	c.1900			
	27647 709	House	T-plan	c,1895	С		
	27648 703	House	Double-pen	c.1900	C		
	27649 629	House	Ranch	c.1960	NC		
	27650 627	House	T-plan	c.1900/c.1965	NC		
	27651 617	House	Queen Anne Cottage	c1900	C		
	27652 615	House	Vernacular	c.1905/c.1945	C		
	27653 601	House	Colonial Revival	c.1920	N		
	27654 NA	Parking lot	NA .	NA - 1070	NC		
	27655 425	House	Contemporary	c.1970	NC		
	27656 NA	Parking lot	NA .	NA - 1000	NC		
	27657 401	House	Ranch	c.1980	NC		
	27658 311	House	Queen Anne	€1900	C		
	27659 225	House	Vernacular	c.1910	C		
	27660 217	House	Queen Anne	c.1905	N		
	27661 211	House	Queen Anne Cottage	c1905	C	Demo	

		Q14_MATMATC	A 0.000 P. 0.000 A 0.000 P. 0.000		-	
	27662 207	House	Queen Anne Cottage	c.1905	C	
	27663 205	House	Ranch	c.1965	NC	
	27664 123	House	Vernacular	c.1900	C	
	27665 111	House	Central-passage	c.1900	C	
	27666 NA	Parking lot	NA	NA	NC	
North 9th Street (West Side)						
	27667 16	W.B. Robinson Carriage House	Vernacular	1879	C	
	27668 220	Commercial bldg	Vernacular	c.1920/c.1980	NC	
	27669 220	House	Vernacular	c.1905	C	
	27670 610	House	Bungalow	c.1930	C	
	27671 614	House	Gable-front	1920	C	
	27672 704	House	Ranch	c.1958	NC	
	27673 NA	playground	NA	NA	NC	
	27674 NA	Parking lot	NA	NA	NC	
	27675 802	Henry Knauth House	Bungalow	1923	N	
	27676 808	House	Bungalow	c.1915	C	
	27677 812	House	Bungalow	c.1915	C	
	27678 816	House	American four-square	c1910	C	
	27679 820-820 1/2	House	Gable-front	c.1910	C	
	27680 824	House	Bungalow	c.1925	C	
	27681 828	House	Bungalow	c.1920	C	
	27682 902	House	Central-passage	c.1895	NC	
	27683 906	House	Vernacular	c.1910	C	
	27684 914	House	Hall-and-parlor	c.1895	NC	Demo
	27685 916	House	Gabled-ell	c.1910	C	
	27686 918	House	Italianate	c.1880	C	
	27687 924	House	Bungalow	c.1920	C	
South 9th Street (East Side)		33.753	3.5.0			
	27688 NA	Vacant lot	NA	NA	NC	
	27689 736	House	T-plan	c.1880/c.1900	C	
	27690 730	House	Ranch	c.1900/1970	NC	
	27691 724	House	Ranch	c.1950	NC	
	27692 722	Alfred LaGros house	Queen Anne Cottage	1910	C	
	27693 630	House	Bungalow	c.1930	C	
	27694 626	House	Bungalow	c.1930	C	
	27695 620	House	T-plan	c.1900/c.1990	NC	
	27696 618	House	Gabled-ell	c.1910	С	
	27697 614	House	Queen Anne	c1910	С	
	27698 610	House	American four-square	c.1910	C	
	27699 606	House	American four-square	c.1910	c	
	27700 602	House	American four-square	c.1910	C	
	27701 528	House	Queen Anne Cottage	c.1895	С	
	27702 514	House	Ranch	c.1965	NC	
	27703 510	House	Central-passage	c.1940	C	
	27704 NA	Vacant lot	NA	NA	NC	
	27705 416	House	Bungalow	c.1920/1994	NC	
	27706 414	House	Bungalow	c.1920	C	
	27707 412	House	Queen Anne	c.1905	C	
	27708 410	House	Queen Anne Cottage	c.1900/1970	NC	
	27709 402	House	Queen Anne Cottage	c.1900	C	
	27710 308	House	Bungalow	c.1925	NC	
	27711 304	House	American four-square	c.1920	C	
	27711 304 27712 NA	park	NA	NA NA	NC	
	ZIIIZ IVA	hair	IVA	INA	CAC	

	27713 16	House	Queen Anne	c.1895	N	
	27714 10-6	Commercial bldg	Vernacular	c.1950	NC	
	27715 4	Commercial bldg	Neoclassical	c.1925	C	
North 9th Street (East Side)						
the second secon	27716 17	House	Prairie	c.1920	C	
	27717 109	Commercial bldg	Vernacular	c.1920	NC	
	27718 115	House	Ranch	c.1965	NC	
	27719 215	House	American four-square	c.1915	C	
	27720 311	House	Bungalow	c.1925	C	
	27721 315	House	Gable-front	c.1915	C	
	27722 317	House	American four-square	c.1915	C	
	27723 413	House	Vernacular	c.1920	NC	
	27724 601	House	gable-front	c.1915	C	
	27725 607	House	Queen Anne Cottage	c.1905	C	
	27726 613	House	Vernacular	c.1905	NC	
	27727 621	Thomas Campbell House	Queen Anne	c.1910	C	
	27728 703	House	Bungalow	c.1925	c	
	27729 709	House	Greek Revival	c.1860	C	
	27730 713	House	Central-passage	c.1870/c.1920	C	
	27731 715	House	Vernacular	c.1910	NC	
	27732 721	House	Central-passage	c.1860/c.1910	C	
	27733 803	House	Hall-and-parlor	c.1910	C	
	27734 807	House .	Double-pen	c.1910	C	
	27735 815	House	Gabled-ell	c.1915/c.1970	NC	
	27736 817	House	Central-passage	c.1895	C	
	27737 821	House	T-plan	c.1900	C	
	27738 829	House	Central-passage	c.1910	C	Demo
	27739 903	House	Queen Anne Cottage	c.1900	C	
	27740 907	House	Gabled-ell	c.1900	C	
	27741 911	House	T-plan	c.1900	NC	
	27742 915	House	I-house	c.1900	C	
	27743 919	House	Gabled-ell	⊂1880	C	
	27744 925	House	Central-passage	c.1880	C	
South 10th Street (West Side)			1000 NOVE - 1000 N			
	27745 749	House	T-plan	c.1900	C	
	27746 747	House	Queen Anne Cottage	c.1910	C	
	27747 737	House	Gabled-ell	c.1910	C	
	27748 735	House	Contemporary	c_1950	C	
	27749 717	House	Gable-front	c.1930	C	
	27750 715	House	Gable-front	c.1950	C	
	27751 713	House	Gable-front	c.1930	C	
	27752 711	House	Gable-front	c.1930	C	
	27753 709	House	Vernacular	c.1915	C	
	27754 707	House	Gable-front	c.1900	C	
	27755 631	House	Shotgun	c.1890	N	
	27756 619	House	Queen Anne Cottage	c.1900	C	
	27757 617	House	Vernacular	c.1900	C	
	27758 613	House	Shotgun	c.1875	N	
	27759 609	House	Shotgun	c.1875	N	
	27760 NA	Vacant lot	NA	NA	NC	
	27761 603	House	Shotgun	c.1905	NC	
	27762 531	House	Hall-and-parior	c.1890/c.1915	C	
	27763 527	House	Bungalow	c.1925	NC	

	27764 523	House	Bungalow	c.1925	C	
	27765 519	House	Bungalow	c.1925	C	
	27766 515	House	Bungalow	c.1925	С	
	27767 511	House	Bungalow	c.1925	C	
	27768 507	House	Craftsman	c.1925	C	
	27769 503	House	Craftsman	c.1925	C	
	27770 429	House	Central-passage	c.1890/c.1920	C	
	27771 417	House	American four-square	c.1920/c.1990	c	
	27772 403	House	Double-pen	c.1930	c	
	27773 123	House	Bungalow	c.1915	C	
	27774 119	House	Bungalow	c.1920	C	
	27775 115	C.B. Goodwin House	American four-square	1918	C	
	27776 NA	Parking lot		NA	NC	
North 10th Street (West Side)	2000	Taning ist				
1101 01 2001 30 000 (11000 3100)	27777 102	House	Ranch	c.1950	NC	
	27778 114	House	Gabled-ell	c.1910/1965	C	
	27779 304	House	T-plan	c.1905/c.1920	NC	
	27780 308	House	Bungalow	c.1915	C	
	27781 312	House	Gabled-ell	c.1902/1990	c	
	27782 416	House	Indeterminate	c.1910	NC	
	27783 508	House	Shotgun	c.1900	NC	
	27784 604	House	Vernacular	c.1935	C	
	27785 608	House	Vernacular	c.1935	c	
	27786 612	House	Gabled-ell	c.1910	C	
	27787 616	House	T-plan	c.1910	C	
	27788 706	House	T-plan	c.1900	NC	
	27789 712	House	Hall-and-parlor	c.1915	C	
	27790 716	House	Central-passage	c.1910	c	
	27791 720	House	Central-passage	c.1910	NC	
	27792 802	Sarah M Clarke house	Italianate	1887	N	
	27793 810-808	Duplex	Double-pen	c.1920	NC	
	27794 812	House	Central-passage	c.1900	C	
	27795 822	House	Gabled-ell	c.1900/c.1980	C	
	27796 824	House	Gabled-ell	c.1900/c.1980	c	
	27797 826	House	Queen Anne Cottage	c.1890	C	
	27798 NA	Commercial bldg	Contemporary	c.1970	NC	
South 10th Street (East Side)	27750 117	Commercial blug	Contemporary	CADIO	140	
Journ 2001 Judet (case side)	27799 632	House	Hall-and-parlor	c.1880/c.1920	C	
	27800 628	House	Queen Anne Cottage	c.1910	c	
	27801 NA	Vacant lot	NA	NA	NC	
	27802 612	House	Bungalow	c.1920	C	
	27803 608	House	Bungalow	c.1920	c	
	27804 NA	Vacant lot	NA	NA	NC	
	27805 NA	Vacant lot	NA	NA	NC	
	27806 526	House	Bungalow	c.1910	c	
	27807 NA	Vacant lot	NA	NA	NC	
	27808 516	House	Bungalow	c.1920	c	
	27809 512	House	Gable-front	c.1920/1995	C	
	27810 430	House	Bungalow	c.1925	c	
	27811 428	House	Bungalow	c.1925	C	
	27812 416	House	Bungalow	c.1925	C	Demo
	27813 410	Commercial bldg	Vernacular	c.1900	C	
	27814 406	House	Queen Anne Cottage	c.1900	c	
		Page Williams		New Contraction	1000	

	27015 404	Marine.	Dauble see	c.1900	C	
	27815 404	House	Double-pen	1897	C	
	27816 402	Frank Krack Building	Vernacular		NC	
N. Control of the Con	27817 312	Apartment Building	Ranch	c.1950	C	
	27818 216	House	T-plan	c.1905		
	27819 212	Apartment Building	Contemporary	c.1970	NC	
	27820 208	House	T-plan	c.1900	С	
	27821 204	House	Bungalow	c.1915	C	
	27822 128	House	Gable-front	c.1890/c.1915	C	
	27823 120-122	Duplex	American four-square	c.1920	C	
	27824 116	House	Gable-front	c.1930	C	
	27825 112	House	Gable-front	c.1915	C	
	27826 104	Gerhart Recker House	Gable-front	1874	N	
	27827 34	House	Central-passage	c.1900/c.1970	C	
	27828 26	House	Craftsman	c.1915	C	
North 10th Street (East Side)						
	27829 11	Commercial bldg	Functional	c.1960	NC	
	27830 13	Commercial bldg	Vernacular	C1970	NC	
	27831 217	Apartment Building	Contemporary	c.1970	NC	
	27832 303	Apartment Building	Queen Anne	c.1910	NC	
	27833 307	House	T-plan	c.1910	c	
	27834 311	House	T-plan	c.1910	C	
	27835 317	House	T-plan	c.1910	N	
	27836 515	House	Central-passage	c.1915	С	
	27837 603	House	Queen Anne Cottage	c.1900	C	
	27838 607	House	Queen Anne Cottage	c.1880/1900	c	
	27839 611	House	Queen Anne Cottage	c.1880/1900	c	
	27840 621	House	Hall-and-parlor	c.1910	C	
	27841 623	House	Queen Anne Cottage	c.1900	c	
	27842 705	House	Vernacular	c.1920/c.1985	NC	
		House	T-plan	c.1970/c1950	C	
	27843 709		T-plan	c.1905	C	
	27844 717	House	Free Classic	c.1910	c	
	27845 805	House			NC	
	27846 811	House	Gabled-ell	c.1910	NC	
	27847 817-817 1/2	House	Gabled-eli	c.1905		
	27848 823	House	Hall-and-parlor	c.1880	NC	
	27849 827	House	Double-pen	c.1880	NC	
	27850 NA	Vacant lot	- NA	NA	NC	
	27851 913	House	Hall-and-parlor	c.1910	C	
	27852 917	House	Queen Anne Cottage	c.1910	C	
	27853 923	House	Gabled-ell	c.1910	NC	
	27854 925	Commercial bldg	Contemporary	c.1960	NC	
South 11th Street (West Side)						
	27855 635	House	Ranch	c.1960	NC	
	27856 633	House	Gable-front	c.1910	C	
	27857 NA	House	Bungalow	c.1925	C	
	27858 NA	Parking lot	NA	NA	NC	
	27859 NA	House	T-plan	c.1905	C	
	27860 523	House	T-plan	c.1910	C	
	27861 519	House	T-plan	c.1910	NC	Demo
	27862 515	House	Gabled-ell	c.1935	C	
	27863 505	House	Vernacular	c.1940	NC	
	27864 217	House	Hall-and-parlor	c.1900	C	
North 11th Street (West Side)					- 1	

#### Additional Documentation, 9/2013

27865 608	House	Hall-and-parlor	c.1900	C
27866 612	House	Central-passage	c.1860	C
27867 624	House	Gable-front	c.1900	C
27868 704	House	T-plan	c.1900	C
27869 706	House	Vernacular	c.1955	NC
27870 710	House	Vernacular	c.1910	NC
27871 712	House	Ranch	c.1980	NC
27872 NA	Vacant lot	NA	NA	NC
27873 902	House	Gabled-ell	c.1900	C
27874 908	House	Gable-front	c.1900	NC
27875 914	House	Double-pen	c.1900	C
27876 918	House	Double-pen	c.1900	C
27877 922	House	Queen Anne Cottage	c.1900	C
27878 928	House	Hall-and-parlor	c.1880	C

YINCENNES HISTORIC DISTRICT ADDITION DOCUMENTATION, 9/2013 KNOX CO. IN

BOUNDARY (AS LISTED & CURRENT)



### North-South Streets

VINCENNES

HESTORIC

DISTRICT

ADDITIONAL

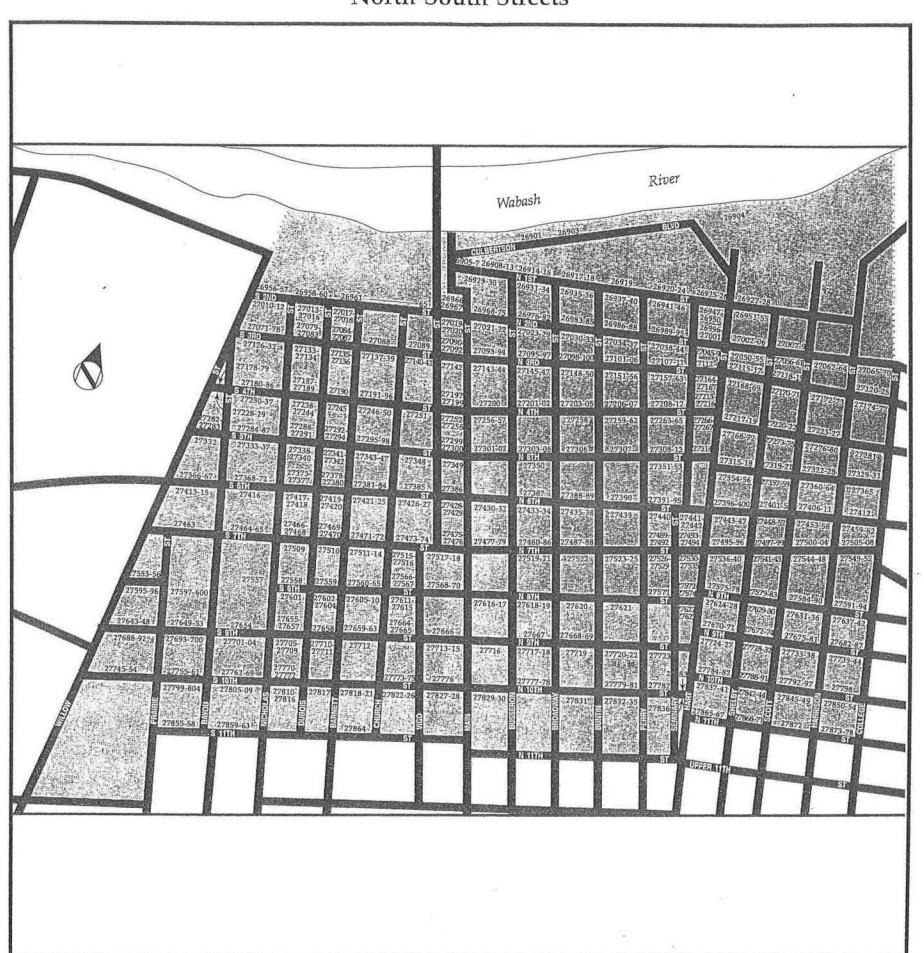
DOCUMENTATION

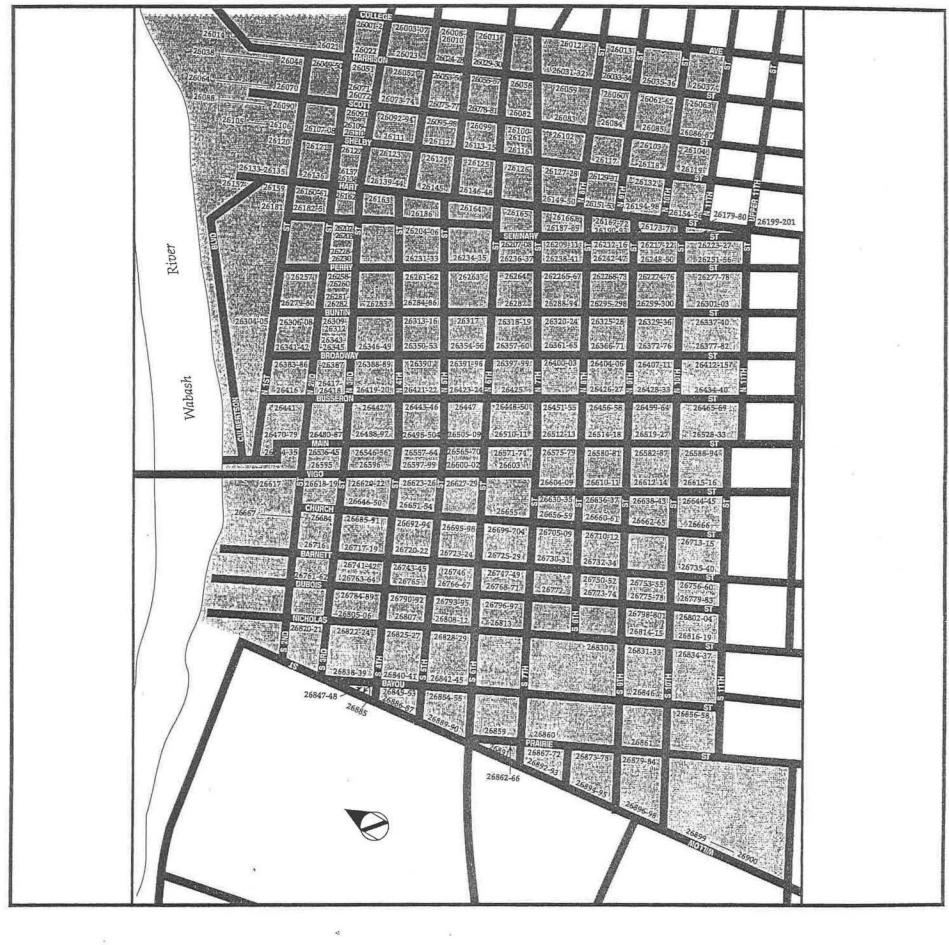
KNOX CO., IN

INVENTORY #

LOCATIONS,

N-S COE.





KINCENTES HIMTORICA ADDITIONAL ADDITIONAL TOCUMENTANTOL KNOX CO. IN WHENTORY # LOCATIONS



























#### National Register of Historic Places Memo to File

# Correspondence

The Correspondence consists of communications from (and possibly to) the nominating authority, notes from the staff of the National Register of Historic Places, and/or other material the National Register of Historic Places received associated with the property.

Correspondence may also include information from other sources, drafts of the nomination, letters of support or objection, memorandums, and ephemera which document the efforts to recognize the property.

Property Vincennes &	Vistoria	District	KNOK, CO.
		11.15,74.2001	
TECHNICAL  Photos 13  Maps 2			CONTROL Cm (K 11, 22.74
Interesting map	, I		HISTORIAN Accept 10. Eline
They would very much	Sign	ARCHITEC ifiance spacent.	TURAL HISTORIAN  ACCORD LEBOVICUT 11-2-74
like this			ARCHEOLOGIST
the book.			OTHER
This ise included sur Bile July			HAER Inventory Review
su na fut to		R	EVIEW UNIT CHIEF  ACCEPT  COLE 12/30/174
		8	BRANCH CHIEF
		3	KEEPER U
National Register Write-up . Federal Register Entry	1/31/25 MAR 4,1975	Send-back Re-submit	Entered DEC 3 1 1974

Knix Co.

JAN 2 0 1967

H34-RH

. . . . . .

The Reverend Leo J. Conti Old Cathedral P. O. Box 37 Vincennes, Indiana 4757/ Knot

Dear Father Conti:

Thank you for your recent letter concerning the Old Cathedral and Library at Vincennes, Indiana.

P.L. 89-517, authorizing the Secretary of the Interior to accept a donation by the State of Indiana of the George Rogers Clark Memorial for establishment as the George Rogers Clark Mational Historical Park, provided also for cooperative agreements with owners of other properties in Vincennes historically associated with Clark and the Northwest Territory. The act did not specify these other properties, but the National Park Service will undertake a study to determine which properties should be included in the park. When the study is concluded, the owners will be notified and negotiations will be undertaken to conclude cooperative agreements with them.

We appreciate the interest which prompted your letter, and we will be happy to notify you when the contemplated study is completed.

Sincerely yours,

A. CLASS STAGITON

Acting Director

Regional Director, NE w/c of inc. RH w/c of inc. RH - Mr. Sarles w/c of inc.

FBSarles:tn 1/18/67

### Bld Cathedral

P. G. Box 37 Pincennes, Indiana

RH JAN 17 1967

H34

JANUARY 11, 1967

OFFICE OF THE DIRECTOR NATIONAL PARK SERVICE DEPT. OF INTERIOR WASHINGTON, D. C.

DEAR SIR,

I HAVE BEEN GIVEN TO UNDERSTAND THAT UNDER PROVISIONS OF THE GEORGE ROGERS CLARK NATIONAL PRK. BILL, SIGNED INTO LAW BY THE PRESIDENT THIS PAST SUMMER, THAT INCLUDED AREAS MAY BE DISIGNATED AS HISTORIC LANDMARKS OF INTEREST IN YOUR GUIDE AND INFORMATION LITERATURE.

THE OLD CATHEDRAL AND THE LIBRARY ADBOINING ARE INCLUDED IN THE DESIGNATED AREA.

WOULD YOU BE GOOD ENOUGH TO SEND ME AN APPLICATION FOR OFFICIAL DESIGNATION. | WOULD APPRECIATE IT VERY MUCH.

VERY GRATEFULLY YOURS,

REV. LEO J. CONTI

PASTOR AND LIBRARY CURATOR

LJC:TC

JIM 23 10 43 111 67



**INDIANAPOLIS, 46204** 

## DEPARTMENT OF NATURAL RESOURCES JOSEPH D. CLOUD DIRECTOR

November 6, 1974

Dr. William J. Murtagh
Keeper of the National Register
United States Department of the Interior
Room 3209
1100 "L" Street, N.W.
Washington, D.C. 20005



Dear Dr. Murtagh:

As the State Historic Preservation Officer for Indiana I am pleased to send you herewith the nomination forms for:

Vincennes Historic District (Knox County) Vincennes, Indiana

This nomination has been carefully discussed and reviewed at several meetings of the Indiana Professional State Consulting Committee and it is unanimously recommended.

We feel that this application has unusual Bicentennial significance.

Sincerely,

Joseph D. Cloud

Director

ndiana Department of

JDC:mfs

#### ENTRIES IN THE NATIONAL REGISTER

STATE

INDIANA

Date Entered

DEC 3 1 1974

Name

Location

Vincennes Historic District

Vincennes Knox County

Also Notified

Hon. Vance Hartke Hon. Birch Bayh Hon. Philip Hayes

Regional Director, Midwest Region

MMott/bsh 1/14/75

State Historic Preservation Officer Mr. Joseph D. Cloud, Director Department of Natural Resources State of Indiana 608 State Office Building Indianapolis, Indiana

	FEDERAL	ASSISTANCE	2. APPLI- CANT'S	NUMBER	3. STATE APPLICA-	7807031342	
-	1. TYPE P	EAPPLICATION	APPLI-	b. DATE	TION b. DA		
		PLICATION	CATION	Year month day 19 78 11 10	FIER AS	SIGNED 1978 10 20	
	(Mark ap-   NI	TIFICATION OF INTENT (Opt)	Leave				
	propriate	REPORT OF FEDERAL ACTION Blank					
	4. LEGAL APPLICANT/RECIPIENT				5. FEDERAL EMPLOYER IDENTIFICATION NO.		
	a. Applicant Name :State of Indiana				35-6000158		
	b. Organization Unit	:Dept. of Nat	ources	6. PRO- a. NUMB	<u> </u>		
	c. Street/P.O. Box	(00 0 000			ldina	MBER  1 5 • 9 0 4	
	d. City	:Indianapolis		A 14.1 (4); T. 10.7 (4)	GRAM b. TIT		
	f. State :Indiana g. ZIP Code:			1. ( 0 0 1.		storic Preservation	
	h. Contact Person (Name Joseph D. Cloud, SHPO				Federal Catalog)		
<	& telephone No.) : (317) -633-6344						
ENT DATA	] 등 하면 : 5이라면 5이라이어에는 프로마인 : 10이라면 하면 하면 하면 하면 하면 하면 하면 하면 5이라면 하면				8. TYPE OF APPLIC	CANT/RECIPIENT	
	Michel Brouillette House(Vincennes Historic				A-State B-Interstate	H-Community Action Agency I- Higher Educational Institution	
6	District) ( Restoration) Fridse 1. Froject   Di				C-Substate District	J-Indian Tribe K-Other (Specify):	
/RE	consists of site investigation, site plan- E-City				D-County E-City		
3	ning, and partial reconstruction of the				F-School District		
HAPPLICANT/RECIPIENT	Michel Brouillette house, a French colonial District				District	Enter appropriate letter [A]	
	cottage owned by the Old Northwest Bicent- 9. TYPE OF ASSIST.						
	ennial Corporation, a non-profit historical				A-Basic Grant D-Insurance B-Supplemental Grant E-Other Enter appro-		
SECTION	trust. C-Loan				13/13/13/14	priate letter(s) A	
8	The state of the section of the sect			11. ESTIMATED NUM- BER OF PERSONS	12. TYPE OF APPLICATION  A-New C-Revision E-Augmentation		
	Vincennes,			BENEFITING		owal D-Continuation	
	Knox County, Indiana			19,867		Enter appropriate letter A	
	13. PROPOSED FUNDING 14. CONGRESSIONAL DISTRICTS OF:					GE (For 12c or 12e) F-Other (Specify):	
	a. FEDERAL \$	15,000 .eo a. APPLICANT b. PROJECT			B-Decress Dollars C-Increase Duration N/A		
	b. APPLICANT	15,341 .00 state	WIDE ECT START	8th	D-Decrease Duration E-Cancellation	N/A	
	e. STATE	DATE	Year month day	17. PROJECT DURATION		Enter appropriate letter(s)	
	d. LOCAL .00 1978  e. OTHER .00 18. ESTIMATED DATE TO			Year month day	19. EXISTING FEDERAL IDENTIFICATION NUMBER		
	f. TOTAL S	BE S	JEMITTED TO	19 78 11 10	25. EXIO.IIIO I EISE	TOTAL IDENTIFICATION NO.	
	20. FEDERAL AGENCY TO RECEIVE REQUEST (Name, City, State, ZIP code) Dept. of Interior, 21. REMARKS ADDED						
	Heritage Conservation Recreation Svc/Washington DC 20240 XX Yes □ No						
-	22. a. To the best of my knowledge and belief. b. If required by OMB Circular A-95 this application was submitted, pursuant to in- No re-						
CATION		in this preapplication/application are structions therein, to eppropriate clearinghouses and all responses are attached: sponsend correct, the document has been				are attached: sponse attached	
5	APPLICANT duly a	uly authorized by the governing body of State Planning Se			rvices Agency 🔲 🖎		
ERT	THAT ▶ with t	plicant and the applicant will comp he attached assurances if the assis			Commission 🔲 💢X		
II—CERTIFI		ance is approved. (3)					
5	CEPTIEVING . TYPED NAME AND TITLE JOSEPH Cloud, b. SIGNATURE					c. DATE SIGNED Year month day	
SECTION	CERTIFYING State Historic			X all March		19 78 11 5	
	24. AGENCY NAME	Preservation Officer				25. APPLICA. Year month day	
N.	DEPARTMENT OF THE INTERIOR					TION RECEIVED 1978-11-15	
	26. ORGANIZATIONAL UNIT HERITAGE 27. ADMINISTRATIVE				FICE GRANTS	28. FEDERAL APPLICATION	
	CONSERVATION AND RECREATION SERVICE ADMINISTRATION				Olumizo	IDENTIFICATION	
ACTION	29. ADDRESS					30. FEDERAL GRANT	
SECTION III-FEDERAL AGENCY	WASHINGTON, D. C. 20240					IDENTIFICATION	
	31. ACTION TAKEN 32. FUNDING				Year month day	18-09318 34. Year month day	
	T . AWARDED	a. FEDERAL \$ 15,0	000.	33. ACTION DATE >	979 1 10	CTARTING	
	D. REJECTED	b. APPLICANT 15,3	341 .00	35. CONTACT FOR ADD		36. Year month day	
	C. RETURNED FOR	c. STATE	.00		cynone number)	ENDING 19 80 09 30	
	AMENDMENT	d. LOCAL	.00 Stephen D. N			37. REMARKS ADDED	
OF.	d. DEFERRED	e. OTHER	.00	202-343-4941	Į	200	
SEC	. WITHDRAWN	1. TOTAL \$ 30,3	341 .00			☐ Yes XXXNo	
	38.	a. In taking above action, any sidered, if agency response is du	comments received to	from clearinghouses wase con-	b. FEDERAL AGENCY A (Name and teleph		
	FEDERAL AGENCY It has been or is being made.				SAME AS BLOCK #35		
	A JUNE NOTION				O		

4

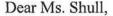
# DIR Indiana Department of Natural Resources

Division of Historic Preservation & Archaeology • 402 W. Washington Street, W274 • Indianapolis, IN 46204-2739 Phone 317-232-1646 • Fax 317-232-0693 • dhpa@dnr.IN.gov • www.IN.gov/dnr/historic

July 29, 2013

Carol D. Shull Interim Keeper of the National Register National Park Service 2280 National Register of Historic Places 1201 "I" (Eye) Street, N.W. Washington D.C. 20005

Re: Vincennes Historic District, Knox County, Indiana



Enclosed is additional information for the National Register of Historic Places nomination for the Vincennes Historic District, Knox County, Indiana. The enclosed discs contain continuation pages for the nominated area and an inventory of resources for the district. A separate disc with photos of 20<sup>th</sup> century resources is included. The purpose of the additional documentation is to define the period of significance as c.1787 – 1955. No increase or diminution of the boundary is contemplated.

Please address any questions you or your staff may have about this nomination to my National Register staff, Paul Diebold, Frank Hurdis, or Holly Tate.

Sincerely,

Cameron F. Clark

State Historic Preservation Officer

CFC:PCD:pcd

enclosure: 2 discs



