National Register of Historic Places Inventory—Nomination Form

For NPS use only FEB 2 1984 date entered

See instructions in *How to Complete National Register Forms*Type all entries—complete applicable sections

1. Nan	1 e						
historic							
and/or common	Downtown Lawrer	nceburg	, Historio	c Distric	t		
2. Loca	ation			c	i ans	· · · · · · · · · · · · · · · · · · ·	· · · · · · · · · · · · · · · · · · ·
street & number	Roughly bounded	d by:Cl	narlotte,			N/A not for pu	ıblication
city, town	Lawrenceburg		N/Avici	nity of			
state	Indiana	code	018	county	Dearborn	cod	e 029
3. Clas	sification)					
Category X district building(s) structure site object	Ownership X public X private both Public Acquisition in process being consider	n .	StatusX_ occupie unoccupie work in Accessible yes: resX yes: uni no	pied progress tricted	Present Use agriculture _X commercial educational _X entertainment _X government industrial military	X religio	e residence ous dific portation
4. Own	er of Pro	pert	У				
name	Multiple Owners	hip					
street & number							
city, town			N/A vici	nity of	state	e	
5. Loca	ation of Lo	egal	· · · · · · · · · · · · · · · · · · ·		n	<u>.</u>	
		County	Recorder'	s Office			
street & number	h	lest Hi	gh Street				
city, town	L	.awrenc	eburg		state	e Indiana	47025
6. Rep	resentatio	on ir	Exis	ting S	urveys		
Indiana title	a Historic Sites Structures Inve		h	as this prop	erty been determined	eligible?	yes X no
date	Summer, 1982				federal _X_ s	state count	ylocal
depository for su	urvey records India	ına Dep	artment o	of Natura	l Resources		
city, town	India	napoli	S		state	e Indiana	

7. Description		· · · · · · · · · · · · · · · · · · ·
Condition	Check one	Check one Not Applicable
excellent X_NGOdS deteriorate	d unaltered	original site
X Nachod ruins	_X_ altered	moved date

Describe the present and original (if known) physical appearance

unexposed

fair

The Lawrenceburg Historic District comprises the City's central business district (CBD) and its adjacent residential properties. The district is an area approximately three and one-half blocks long and over five blocks wide, containing approximately 300 principal buildings. The commercial portion of the District is relatively compact, being confined, principally, to two streets, Walnut and High, which intersect near the Ohio River, forming a T-shaped commercial area. The top of the T is formed by High Street which runs parallel to the Ohio River, from the northeast to the southwest. Walnut Street runs perpendicular to this. The B & O Railroad bisects the district, with its tracks running down the center of Williams Street.

The original 1803 plat of Lawrenceburg contained 196 lots, which are generally contained within the Historic District boundary. The downtown commercial area of Lawrenceburg was densely developed and is relatively large for a city of its size. Downtown buildings are generally two and three stories, and typically share common party walls. The commercial blockfaces of Walnut and High Streets create a relatively tight building fabric of 19th century storefronts, as shown in photographs 1-6, Walnut Street; and 14-16, 19-20, High Street. Residential areas are also generally quite dense, although most are free-standing structures.

The physical architectural and environmental character of Lawrenceburg's downtown Historic District is not unlike that of downriver Madison, Indiana, (National Register, 1973), though on a somewhat smaller scale. Both cities share a number of common economic and cultural characteristics, including similar architectural styles, building types, and scale, as well as similar geographic characteristics. For example, both are Ohio River towns that were built on flood plains. Lawrenceburg was one of the first towns to be settled in the Indiana Territory, and Dearborn County was the first county to be platted. Lawrenceburg's oldest buildings range from 1818 to the mid-1880's. Like Madison, Lawrenceburg contains a number of different architectural periods and styles ranging from Federal and Greek Revival to Italianate and Queen Anne.

Downtown Lawrenceburg, as it was built up by the mid-1880's, has remained essentially intact. There have been relatively few 20th century intrusions within the downtown Historic District, with the overriding physical character of the downtown remaining much as it did at the turn of the century. Downtown buildings, because of their age, placement, size, scale, and relationship, combine to create a relatively uniform pattern of commercial storefronts, surrounded by pleasant residential streets. The type of architectural intrusions within the Historic District include relatively small, onestory modern office-type buildings, as shown in the foreground of photographs No. 20 and 14; also, several modern homes have been built in the residential section of the Historic District. Other types of non-contributing buildings include structural alterations and the addition of modern commercial storefront veneers. Two local savings and loan buildings on Walnut Street are in this category (see photograph No. 10.). Overall, however, the several architectural intrusions found within downtown Lawrenceburg do not detract, unduly, from the City's otherwise cohesive historic building fabric.

The city's early development pattern paralleled the river along High Street. This development pattern was followed by growth outward from the river, in the direction of Walnut Street and its parallel streets of Short and Vine. This pattern is evident in the fabric there today.

8. Significance

Period prehistoric 1400–1499 1500–1599 1600–1699 1700–1799 X 1800–1899 1900–	Areas of Significance—C — archeology-prehistoric — archeology-historic — agriculture — X architecture — art — commerce — communications	community planning la conservation la economics life education mengineering mengineering planning la conservation mengineering mengineering planning mengineering planning mengineering planning mengineering planning mengineering mengineering planning mengineering me	erature sculpture ilitary social/ usic humanitarian
Specific dates	1802-c. 1940	Builder/Architect Various	

The Lawrenceburg Historic District is significant for several reasons. Settled in 1802, it is one of the oldest cities in the State of Indiana. It was founded by a Revolutionary War hero, Captain Samuel C. Vance, who named the city in honor of his wife. The Historic District comprises significant examples of 19th century architecture built primarily from 1815 to the 1890's, and it remains remarkably intact, thus retaining its unique sense of history. Finally, the Historic District contains the boyhood home of famous bridge engineer, James Buchanon Eads, and of Louis Skidmore, a founder of the renowned architectural firm of Skidmore, Owings and Merrill.

Lawrenceburg was one of the first towns to be settled in the Indiana Territory. The founder of Lawrenceburg, Captain Samuel Vance, had obtained his first commission in the Army from General George Washington. He served under Washington as an aide to General Anthony Wayne in his campaigns against the Indians. Vance afterwards commanded Fort Washington. The war over, Vance returned to civilian life, married Miss Lawrence, grand-daughter of General St. Clair, and settled in Lawrenceburg.

The first house erected in Lawrenceburg was a double log house built by Dr. Jabez Percival in 1802. It was followed by log houses constructed by Samuel Vance and James Hamilton. By 1806, Lawrenceburg was a thriving community, its principal buildings being a ferry house on the bank of the Ohio River, and a warehouse on the opposite side of the street, plus numerous small commercial and industrial establishments, and numerous houses. The residents at this time included Benjamin Chambers, General Jones Dill, James Hamilton, Michael Jones, Dr. Percival, Jesse Thomas, Reverend Baldridge and Samuel Vance. By this time, it had a chair manufacturer, grocery, blacksmith shop, livery, and tavern.

From 1815 to 1820 a number of substantial buildings were erected, including the Jesse Hunt Hotel, reported to be the first three-story building in Indiana. During the same period the town had its first newspaper, <u>The Dearborn Gazette</u>, and the first bank was chartered. By the 1820's Lawrenceburg had become the major business center for the surrounding area. By the end of the decade the town's population was 700 people, and there were 150 brick and frame residences, nine stores, five taverns, a variety of merchants, three physicians, and six lawyers.

By 1835 Lawrenceburg had become an aggressive and thriving commercial center. In that year, George H. Dunn promoted a railroad, the Charlestown South Carolina and Upper Mississippi Railroad, which would run from Lawrenceburg to Indianapolis. By the late 1840's, substantial work had been completed on this line. In 1838, the Whitewater Canal was completed and ran from the Ohio River at Lawrenceburg to Brookville. The canal basin was constructed at the foot of Elm Street and an extensive flour mill was erected along with other manufacturing establishments to take advantage of the power furnished by the water from the canal. The canal added new impetus to the businesses of the town. However, with the development of the railroads, the canal was soon abandoned. In 1848 the Baltimore and Ohio Southwestern Railroad was begun, and in 1868 the Whitewater Valley Railroad was completed.

9. Major Bibliographical References

Please see continuation sheet

Acreage of nominated property Approx. 65 acres Quadrangle name Lawrenceburg Quadrangle scale 1:24,000 UTM References A 1.6 68.5 9.80 4.3 2.887.30 B 1.6 68.5 7.30 4.3 2.898.0 Northing Cone Easting Northing Northing Cone Easting Northing Northing Cone Easting Northing	10. G	eograp	hical D	ata		 			
Zone Easting Northing C 1 6 6 8 5 5 8 6 0 4 2 9 5 5 0 0 E 1 6 6 8 5 5 8 6 0 4 2 9 5 5 0 0 E 1 6 6 8 6 8 6 5 8 6 0 E 1 6 6 8 6 8 6 5 6 0 E 1 6 6 8 6 8 6 5 6 0 E 1 6 6 8 6 8 6 5 6 0 E 1 6 6 8 6 8 6 5 6 0 E 1 6 6 8 6 8 6 5 6 0 E 1 6 6 8 6 8 6 5 8 6 0 E 1 6 6 8 6 8 6 5 8 6 0 E 1 6 6 8 6 8 6 5 6 0 E 1 6 6 8 6 8 6 5 8 6 0 E 1 6 6 8 6 8 6 5 8 6 0 E 1 6 6 8 6 8 6 8 6 8 6 0 E 1 6 6 8 6 8 6 8 6 8 6 0 E 1 6 6 8 6 8 6 8 6 8 6 0 E 1 6 6 8 6 8 6 8 6 8 6 0 E 1 6 6 8 6 8 6 8 6 8 8 6 0 E 1 6 6 8 6 8 6 8 6 8 8 6 0 E 1 6 6 8 6 8 6 8 6 8 8 6 0 E 1 6 6 8 6 8 6 8 6 8 8 6 0 E 1 6 6 8 6 8 6 8 6 8 8 6 0 E 1 6 6 8 6 8 6 8 8 6 0 E 1 6 6 8 6 8 6 8 8 6 0 E 1 6 6 8 6 8 6 8 8 6 0 E 1 6 6 8 6 8 6 8 8 6 0 E 1 6 6 8 6 8 6 8 8 6 0 E 1 6 6 8 6 8 6 8 8 6 0 E 1 6 6 8 6 8 6 8 8 6 0 E 1 6 6 8 6 8 6 8 8 6 0 E 1 6 6 8 6 8 6 8 8 6 0 E 1 6 6 8 6 8 6 8 8 6 0 E 1 6 6 8 6 8 6 8 8 6 0 E 1 6 6 8 6 8 6 8 8 6 0 E 1 6 6 8 6 8 6 8 8 6 0 E 1 6 6 8 6 8 6 8 8 6 0 E 1 6 6 8 6 8 6 8 8 6 0 E 1 6 8 6 8 6 8 8 6 0 E 1 6 8 6 8 6 8 6 8 8 6 0 E 1 6 8 6 8 6 8 8 6 0 E 1 6 8 6 8 6 8 8 6 0 E 1 6 8 8 6 8 8 6 0 E 1 6 8 8 6 8 8 8 6 0 E 1 6 8 8 6 8 8 8 8 8 8 8 8 8 8 8 8 8 8 8	Acreage of no Quadrangle na	minated proper	ty Approx.			(Quadrangle	e scalel:	24,000
c 1 6 6 8 5 8 6 0 4 3 2 9 5 0 0 5 1 6 6 8 6 3 8 0 4 3 2 9 4 6 0 6 1 6 8 6 8 6 3 8 0 4 3 2 9 4 6 0 7 6 1 6 8 6 8 6 8 6 8 6 8 6 8 6 8 6 8 6 8	A 1 6 6	8 ₁ 5 9 ₁ 8 ₁ 0	4 ₁ 3 2 ₁ 8 7	1310			7,3,0		810
Please see continuation sheet List all states and counties for properties overlapping state or county boundaries state N/A code county code 11. Form Prepared By name/title David W. Shaw, Consultant organization Lawrenceburg Development Corp. date June 14, 1983 street & number 227 Walnut Street telephone 812/537-0614 city or town Lawrenceburg state Indiana 47025 12. State Historic Preservation Officer Certification The evaluated significance of this property within the state is: n@ional state	c 1 ₁₆ 6	8,5 8,6,0	[4 ₁ 3 2 ₁ 9 5		D [1 ₁ 6]		3 ₁ 8 ₁ 0		16 ₁ 0]
state N/A code county code 11. Form Prepared By David W. Shaw, Consultant	Verbal bound		-		eet				
The evaluated significance of this property within the state is: n@fional state	List all state	s and countie	es for propert	ies overlap	ping state or c	ounty bou	ındaries		
11. Form Prepared By David W. Shaw, Consultant	state N	/A	co	ode	county			code	····
David W. Shaw, Consultant David W. June 14, 1983 Bale January 24, 1984 David W. Shaw, Consultant D	state		co	ode	county			code	· · · · · · · · · · · · · · · · · · ·
Street & number 227 Walnut Street telephone 812/537-0614 City or town Lawrenceburg state Indiana 47025 12. State Historic Preservation Officer Certification The evaluated significance of this property within the state is: n@ionalstateX_local As the designated State Historic Preservation Officer for the National Historic Preservation Act of 1966 (Public Law 89-665), I hereby nominate this property for inclusion in the National Register and certify that it has been evaluated according to the criteria and procedures set forth by the National Park Sarvice. State Historic Preservation Officer signature Little Indiana State Historic Preservation Officer	11. Fo	orm Pre	pared	Ву					
street & number 227 Walnut Street Lawrenceburg state Indiana 47025 12. State Historic Preservation Officer Certification The evaluated significance of this property within the state is:	name/title	David W.	Shaw, Consu	ıltant					
Lawrenceburg State Historic Preservation Officer Certification The evaluated significance of this property within the state is: n@ional	organization	Lawrenceb	urg Develop	ment Corp	• · · d	ate	June 14	, 1983	
12. State Historic Preservation Officer Certification The evaluated significance of this property within the state is: n@ionalstate	street & numb	_{er} 227 Walnu	t Street		te	elephone	812/537	-0614	
The evaluated significance of this property within the state is: n@ionalstateXlocal As the designated State Historic Preservation Officer for the National Historic Preservation Act of 1966 (Public Law 89–665), I hereby nominate this property for inclusion in the National Register and certify that it has been evaluated according to the criteria and procedures set forth by the National Park Service. State Historic Preservation Officer signature White Indiana State Historic Preservation Officer	city or town	Lawrenceb	urg		S	tate	Indiana	4702	5
As the designated State Historic Preservation Officer for the National Historic Preservation Act of 1966 (Public Law 89–665), I hereby nominate this property for inclusion in the National Register and certify that it has been evaluated according to the criteria and procedures set forth by the National Park Sarvice. State Historic Preservation Officer signature This is a state Historic Preservation Officer date January 24, 1984 For NPS use only I hereby certify that this property is included in the National Register Intered in the Sarvice date Attest: Attest	12. St	ate His	storic I	Presei	vation	Offic	er C	ertifica	ation
As the designated State Historic Preservation Officer for the National Historic Preservation Act of 1966 (Public Law 89–665), I hereby nominate this property for inclusion in the National Register and certify that it has been evaluated according to the criteria and procedures set forth by the National Park Service. State Historic Preservation Officer signature Little Indiana State Historic Preservation Officer The NPS use only I hereby certify that this property is included in the National Register Little Indiana State Historic Preservation Officer Little Indiana State Historic	The evaluated	significance of	this property v	vithin the sta	e is:				
State Historic Preservation Officer signature Attest: Historic Preservation Officer Historic Pr		næional	stat	te _X	_ local				
For NPS use only I hereby certify that this property is included in the National Register Milous Rysus Entered in the date 3/1/84 Keeper of the National Register Attest: date	665), I hereby (according to tl	nominate this p he criteria and p	roperty for incl procedures set	lusion in the l forth by the ¶	National Register National Park Se	and certify			
I hereby certify that this property is included in the National Register Allow Byers Entered in the date 3/1/84 Keeper of the National Register Attest: date date	title Indian	a State His	toric Prese	ervation	ficer		date	January 24,	, 1984
Attest: date	I hereby	certify that this	Eyen	Enter	ed to at-	9.75	date	3/1/	84
		the National Re	egfister.						
	100 200 200 200 200 200 200 200 200 200	alstration					gate		

Continuation sheet

United States Department of the Interior National Park Service

National Register of Historic Places Inventory—Nomination Form

Downtown Lawrenceburg

Historic District

Item number

6

For NPS use only received date entered

Page ¹

The following properties are already listed in the National Register:

Dearborn County Courthouse (Listed 1981)

Hamline Chapel (Listed 1982)

National Register of Historic Places Inventory—Nomination Form

Downtown Lawrenceburg

Continuation sheet Historic District

Item number

7

For NPS use only received date entered

Page 2

During the initial period of settlement between 1803 and 1806, buildings in Lawrenceburg were constructed of logs. From 1806 to 1835, permanent wood frame and brick buildings, primarily of the Federal style, replaced the original log structures. These were characterized by two-story construction, gable roofs with brick end chimneys, and limestone window sills and lintels. There remain a number of outstanding examples of these two-story brick, Federal style homes, as well as commercial structures (see photographs 16, 20, 29 and 51). These buildings are generally in good condition, and many are unaltered.

A second style of architecture, the Greek Revival, was introduced in Lawrenceburg around 1835 and continued into the mid-1860's (photographs 9, 28, 38). There are a number of outstanding examples of Greek Revival commercial buildings along the three blocks of Walnut Street from Tate Street to the levee. From the 1860's to the end of the 1880's, a third period of Lawrenceburg's architecture included late Greek Revival, Italianate, Queen Anne, and Second Empire styles (see photographs 2, 3, 6, 7). There are a number of outstanding examples of each style from this period along Walnut Street south of Tate. By the end of the 1880's, the downtown area that comprises the Historic District was essentially developed.

The residential area adjacent to the commercial district developed in conjunction with the City's commercial growth and reflects generally the same architectural periods and styles. The adjoining residential area was included within the Historic District because of its close relationship with the commercial district, typical of the residential/commercial character of small midwestern towns. The residential environment that is included within the Historic District represents significant examples of 19th century architecture ranging from Federal to Carpenter Builder styles.

The general condition of commercial buildings within the Historic District is relatively good. The Historic District is the focus of an ambitious downtown revitalization program that is being carried out by the Lawrenceburg Development Corporation, a non-profit local development corporation, in cooperation with the City government. Some buildings in the adjoining residential district are in need of significant rehabilitation. Many of the residential buildings are renter-occupied. Major problems include the lack of adequate drainage and lack of timely building maintenance, particularly along East High Street and South Short Street. Rehabilitation activities that are programmed to be carried out within the Historic District include the establishment of a revolving rehabilitation loan program, augmented by low interest loans via a Community Development Block Grant. This is being carried out in conjunction with a technical assistance program spearheaded by the Lawrenceburg Development Corporation to provide architectural design/rehabilitation drawings, loan packaging, and application preparation to individual property owners.

Following is an inventory and description of buildings contributing to the character of the District. The addresses correspond to the addresses indicated on the map. The photographs are also identified by street address and are keyed to both the inventory of buildings and the map.

Continuation sheet

United States Department of the Interior National Park Service

National Register of Historic Places Inventory—Nomination Form

Downtown Lawrenceburg Historic District

Item number 8

data entered

received

For NPS use only

Page 3

Lawrenceburg's major transportation link with the rest of the country was still the Ohio River. River traffic was so large that the riverfront was normally lined with flatboats loading goods for trips south. The town's early development pattern thus paralleled the river along High Street. This development was followed by growth outward from the river in the direction of Walnut Street and its parallel streets, Short and Vine. Continued growth of the city was halted in the late 1930's due to the construction of an earth embankment levee. Construction began because of a number of costly and devastating floods which plagued the town; but the levee also eliminated the town's river-related economy, making it totally dependent upon the railroads and highways.

Today's Downtown Historic District provides a sense of continuity with the past of this small, 19th century, midwestern river town. What is unique is that it has remained relatively intact, in spite of 20th century modernism. The range of its architectural styles forms an interesting and enjoyable chronicle of the City's development. The architectural details of various periods and styles reflect the sense of pride and workmanship during specific eras of the town's history. Indicative of the town's historic continuity is the fact that the Jesse Hunt Hotel (formerly the King Hotel), built in 1818, has been in continuous operation throughout the town's history and remains in business today (see photo 19).

Among the most significant buildings in the Historic District is the Dearborn County Courthouse (National Register, 1981), built in 1870 and designed by George H. Kyle (photographs 12 and 13). An excellent example of a limestone Classical Revival building with a central dome, it is Kyle's most important building. Kyle, a student of Francis Costigan, worked primarily in Vevay, designing the Benjamin Schenck House and the Craig House.

Another significant building is the Hamline Chapel (National Register, 1982), located at the southwest corner of Vine and High. Built in 1847, the church is one of the best examples of the Greek Revival style in the city, and is noted for the fine craftsmanship of its interior. It has also long served as a visual landmark from the River.

A pivotal group of historic commercial buildings are located on the north side of Walnut Street, in the 300 block, that include outstanding examples of Italianate style commercial architecture, as shown in photographs 1 through 3. Number 321 Walnut Street (photo 2, right), is an 1857 Italianate style commercial building with living quarters on the second and third floors. This three-story brick building is only slightly altered, having a stainless steel entranceway. The building has a pressed metal cornice with an inscribed date of 1857 in the center. The adjoining commercial building was built in 1880 and is also in excellent physical condition. This building and the building adjoining it, (311 Walnut Street) represent outstanding examples of unaltered 19th century architecture. The Trade and Industrial Building (photo 3) is a three-story Italianate brick building, with side chimneys, heavy pressed metal cornices, and window lintels of exquisite architectural detail. It has six bays with cast iron columns supporting the storefront. Its storefront windows have transoms. The date of 1881 is inscribed in the center of the cornice.

National Register of Historic Places Inventory—Nomination Form

Continuation sheet Downtown Lawrenceburg
Historic District

Item number

8

For NPS use only received date entered

Page 4

In the next block south, toward the River, is the Lawrenceburg Theater, a two-story, brick building built in 1875 (photo 6). The building, which represents an intriguing combination of styles, has the name, "Lawrenceburg," inscribed in heavy relief in the center of its unique castellated metal cornice. Eight cast iron columns support the front of the building, which incorporates two small commercial storefronts, located on opposite sides of the main theater entrance. A broad arch embraces the entrance, and the arch motif is repeated in the second story windows.

In the next block south on Walnut Street is the Harper Furniture Store, at 125 Walnut (photo 7). This commercial building provides an outstanding example of the variety and richness of Italianate style architecture within the City's central business district.

Examples of early 1830-40 Federal style residential architecture are found on East High Street. Typical of the group of homes on East High Street is 111-113, a two-story, Federal style building with paired end chimneys, limestone lintels and sills, and two-over-two window lights (photo 16, right).

Lawrenceburg is the birthplace and home town of two important builders, James Buchanan Eads and Louis Skidmore. James B. Eads, born in 1820, lived in Lawrenceburg until the age of 13, when his family moved to St. Louis, where, in 1869, he designed the James Eads Bridge. He later built jetties in the Mississippi River at New Orleans, enabling it to become a major port, and President Lincoln commissioned him to design and build iron clad gun boats for the Union forces during the Civil War. The frame house where Eads was born stood at the end of East High Street and was relocated when the flood levee was constructed around the City, to 225 West Williams Street, where it stands today.

Louis Skidmore, born in 1897, was one of the founders of the Chicago and New York architectural firm of Skidmore, Owings and Merrill, best known for the 1933 Century of Progress Exposition, the 1939 World's Fair, the Lever House, the City of Oak Ridge, Tennessee, and the Air Force Academy. In 1936 Louis Skidmore purchased his birthplace at 365 Elm Street for his mother (photos 35 and 36).

Significant for both its architecture and its history, the Lawrenceburg Historic District is symbolic of the City's struggles and dynamics during the 19th and early 20th century.

National Register of Historic Places Inventory—Nomination Form

For NPS time only received date entered

Downtown

Continuation sheet Lawrenceburg Historic Dist.

Item number

Page 5

History of Lawrenceburg, Indiana; Sesquicentennial Edition, 1953. Lawrenceburg Historical Society, Inc.

History of Dearborn County, Indiana, by Archibald Shaw. Editorial with biographical sketches of representative citizens and genealogical records of old families. B. F. Bowen & Company, Inc., Indianapolis, Indiana

History of Dearborn & Ohio Counties, Indiana from their earliest settlement. F. E. Weakley & Company, publishers, Chicago: 1885.

National Register of Historic Places Inventory—Nomination Form

Downtown Lawrenceburg
Continuation sheet Historic District

Item number

10

For NPS use only received data entered

Page 6

Beginning at the intersection of the northwesterly right-of-way of ConRail Railroad with the southwesterly property line of the property at 300 West High Street; thence N 45°00' W with that property line, across High Street to the southwest property line of the property at 301 West High Street; thence northwest along that line and continuing along the rear property lines of properties facing on the southwest side of Charlotte Street, crossing Center Street, to the southwest property line of the property at 303 West Center Street; thence following that line, being the line common to Outlots 32 and 33, 160'; thence with the rear line of portions of outlots fronting on Center Street the following eleven courses:

N 45°00' E, 338 feet N 45°00' W, 64 feet N 45°00' E, 121 Feet S 45°00' E, 64 feet N 45°00' E, 175 feet N 45°00' W, 121 feet N 45°00' E, 120 feet S 45°00' E, 16 feet

thence N 45°00' E to the line common to Outlots 37 and 38; thence N 45°00' W along that line to the southeasterly line of Tate Street; thence N 45°00' E with the southeasterly line of Tate Street 412'; thence N 45°00' W, 134'; thence N 45°00' E, 132'; thence S 45°00' E, 134'; thence N 45°00' E with the southeasterly line of Tate Street 346'; thence S 45°00' E with the southwesterly right-of-way of Elm Street 993'; thence N 45°00' E with the southeasterly right-of-way of William Street 840'; thence southerly with the westerly right-of-way of the aforesaid ConRail Railroad main track to the point of beginning.

The District is bounded on the southeast by the railroad and the Ohio River, an obvious edge. On the southwest, the residential character changes into one of mixed use, with numerous intrusions in terms of date as well as use. On the northwest, the district was terminated at Tate Street on Walnut because the size and density of commercial buildings changes in the next block, and integrity is reduced. On the northeast, the east side of Elm Street is now occupied by three large, modern housing complexes, and the architectural quality and integrity of the remaining houses do not merit extending the District.

	Outstanding Notable	R=Reference (Čontribu	ting)	,				G, INDIANA Inventory
	NC=Non-	contributing	021	131	House; Gothic Revival, c.1860 (C)	EAS	T CENT	ER STREET (N
Dhata	EAST TATE	STREET (North Side)	022	127	House; Gothic Revival, c.1860 (N)	031	31	First Southern E
Photo	# Addres	i S - House; Federal, c.1840 (C)	24 023	119	House; Italianate, c.1860 (N)			Gothic Revival,
25	002 31-35	Apartment Building; Italianate,	24 024	113	House; Italianate, c.1880 (R)	032	215-217	House; Carpente c.1880 (N)
		c.1860 (N)	025	107	House; Bungalow, c.1920 (C)	033	219	House; Federal,
	WEST TAT	E STREET (South Side)	24-026		Trinity Episcopal Church; Gothic Revival, 1905 (N)	034	223	House; Carpente
	003 16	House; Bungalow, c.1890 (C)	23027	77	Civic Building; Art Moderne, c.1950 (画(NC)	035	227	House; Federal,
	FAST TATE	E STREET (South Side)	23028	71	House; Gothic Revival, c.1860 (C)	036	233	House; Greek R
	004 12	House; Carpenter-Builder, c.1850	23029		German Methodist Church; Greek Revival, 1860 (O)	037	235	House; Greek R
1			030	NA	Vacant Lot; (NC)	WE	ST CEN	TER STREET (
WEST CENTER STREET (North Side)		,	*	··, (· · -,	038	108	House; Carpente	



AST CENTER STREET (North Side) First Southern Baptist Church; 31 31 Gothic Revival, c.1850 (C) 32 215-217 House; Carpenter-Builder: Eastlake, c.1880 (N) House; Federal, c.1830 () 33 219 House; Carpenter-Builder, c.1830 34 223 House; Federal, c.1830 () 35 227 House; Greek Revival, c.1840 (N) 36 233 House; Greek Revival, c.1840 (N) 37 235 **VEST CENTER STREET** (South Side) 38 108 House; Carpenter-Builder, c.1880

EAST CENTER STREET (South Side)

029

Industrial Building; Italianate, 1872 **20** 039 220 (N)

WEST WILLIAMSSTREET (North Side)

House; Federal, c.1830 (C) 040 225 041 209-207 House; Federal, c.1830 (C) House; Bungalow, c.1915 (C) 042 155 043 NA Vacant Lot; (NC) 044 115-113 House; Carpenter-Builder, c.1900 四(NC)

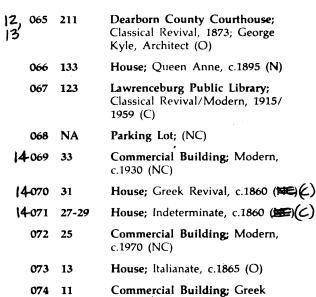
051




c.1860 (N)

	045	19	House; Bungalow, c.1930 (NC) 12,
	046	15	Commercial Building; Twentieth Century Functional, c.1920 (C)
	EAS	T WILL	IAM STREET (North Side)
	047	NA	Parking Lot; (NC)
	048	31	House; Italianate, c.1870 (C)
	049	57	Apartment Building; Indeterminate, c.1950 (NC)
	050	101	House; Italianate, c.1870 ()
	WE:	ST WILI	.IAM STREET (South Side)
22	051	154	Lawrenceburg Depot; Quee: Anne, c.1885 (O)
	052	114	Apartment Building; Moder c.1975 (NC)
42	053	20	House; Greek Revival, c.1800 (N)
	054	16	Commercial Building, Modern, c.1940 (NC)
	EAS	T WILL	IAM STREET (South Side)
	055	120-122	House; Indeterminate, c.1890 (ECNC)
	056	218	House; Colonial Revival, c.1925 (E(NC)
	057	222	House; Carpenter-Builder, c.1930 (学(NC)
	058	230	House; Ranch, c.1960 (NC)
	059	234	House; Italianate, c.1880 (NC)
7	WE:	ST HIGI	H STREET (North Side)

063	301	House; Carpenter-Builder, c.1885 (C)
064	221	Civic Building; Modern, c.1955 (NC)



Revival, c.1860 (C)




075	9	Commercial Building; Greek Revival/Italianate, c.1860 (C)
076	7	Commercial Building; Italianate, c.1880 (N)
077	5	Commercial Building; Federal/ Italianate, c.1835/c.1880 (C)
078	3	Commercial Building Federal, c.1835 (C)




EAST HIGH STREET (North Side)

L110		STREET (North State)
15 079	3	Commercial Building; Federal, c.1830/c.1850 (O)
15080	11	Commercial Building; Federal, c.1850 (N)
15081	13	Commercial Building; Italianate, c.1860 (N)
15082	27	Commercial Building; Italianate, c.1860 (N)
15 083	31	Commercial Building; Italianate, c.1880 (N)
084	33	Commercial Building; Queen Anne, c.1880 (N)
085	35	Commercial Building; Queen Anne. c.1880 (N)






	086	37	Commercial Building; Italianate, c.1860 (C)
	087	39	Commercial Building; Federal, c.1850 (C)
16	088	101	Commercial Building; Italianate, c.1860 (N)
16	089	111-113	Apartments; Federal, c.1840 (N)
	090	115	Apartments; Federal, c.1840 (C)
	091	123	House; Federal/Italianate, c.1835/c.1880 (N)
	092	125	House; Federal, c.1830 (N)
	093	127	House; Federal, c.1835 (N)
	094	129	House; Greek Revival/Italianate, c.1860 (N)
	095	133	House; Greek Revival/Italianate, c.1840/c.1880 (O)




096	211	Jesse Hunt House; Federal, 1857 (O)
097	227	House; Federal, 1857 (O)
098	237	House; Federal, c.1835 (N)
099	NA	Vacant Lot; (NC)
100	239	House; Italianate, c.1880 (N)
101	251	House; Queen Anne, c.1880 (NC)
102	265	House; Italianate, c.1870 (C)
103	273	House; Federal, c.1835 (C)



104	275-277	House; Federal, c.1840 (C)
105	285	House; Queen Anne, c.1875 (C)

WEST	HIGH	STREET	(South	Side))
------	------	--------	--------	-------	---

106	300	House; Italianate, c.1870 (C)
107	232	Mill Building; Nineteenth Century Functional, c.1900 (N)
108	226-230	Mill Building; Nineteenth Century Functional, 1866 (O)
109	210	Commercial Building; Modern, c.1960 (NC)
110	208	House; Second Empire, c.1880 (C)
111	202	Commercial Building; Modern, c.1977. (NC)



	112	128	Commercial Building: Modern, c.1970 (NC)
	113	126	Commercial Building: Neo- Colonial, c.1960 (NC)
	114	114	Commercial Building: Modern, c.1953 (NC)
١	115	110	Hamline Chapel; Greek Revival, c.1847 (O)
3	116	34	House; Second Empire, c.1870 (C)
В	117	32	House; Second Empire, c.1870 (C)
В	118	30	Commercial Building; Second Empire, c.1870 (N)



119	28	House; Federal, c.1830 (C)
120	NA	Parking Lot; (NC)
121	14	Commercial Building; Second Empire, c.1870 (C)
122	8	Commercial Building; Chicago Commercial, c.1890 (C)
123	6	Commercial Building; Italianate, 1853 (C)
124	4	Commercial Building; Italianate, 1853 (NC)

EAST HIGH STREET (South Side)

			•
19	125	6	Hotel; Federal/Italianate, 1818/c.1880 (C)
19	126	12	Masonic Temple; Romanesque Revival, 1893 (N)
19	127	14	Commercial Building; Federal, c.1835 (C)
	128	18	Commercial Building; Modern, c.1965 (NC)
	129	26	Commercial Building; Chicago Commercial, c.1920 (C)

130	32	McCullough Drug Building; Federal, c.1865 (N)
131	30	Commercial Building; Greek Revival, c.1870 (N)
132	NA	Parking Lot; (NC)
20 133	106	Commercial Building; 'Modern, c.1955 (NC)
20 134	110	Commercial Building; Modern, c.1955 (NC)
20 135	118	Knights of Pythias Lodge; Italianate, c.1870 (C)
20 136	120	Commercial Building; Italianate, c.1870/c.1965 (NC)
20 137	124	House; Federal, c.1830 (N)
ZO 138	126	House; Federal, c.1830 (N)
20 139	128	House; Federal, c.1830 (N)
20140	130	House; Federal, c.1830 (O)
20 141	136	House; Federal, c.1830 (N)
21 142	204	House; Queen Anne, c.1880 (N)
21 143	208	House; Federal, c.1830 (C)
21 144	216	House; Carpenter-Builder, c.1870 (R)
145	220	House; Ranch, c.1970 (NC)
146	224	House; Italianate, c.1880 (N)
147	228	House; Italianate, c.1880 (N)
148	236	House; Carpenter-Builder, c.1850 (R)



149	242	House; Carpenter-Builder, c.1860 (R)
150	252	House; Carpenter-Builder, c.1840 (知名) (と)

CHA	CHARLOTTE STREET (West Side)			
151	117	House;	Bungalow, c.1920 (C)	
152	119	House;	Bungalow, c.1910 (C)	
153	125	House;	Bungalow, c.1920 (R)	
154	129	House;	Greek Revival, c.1835 (N)	
155	135	House; (R)	Carpenter-Builder, c.1840	
156	201	House; (R)	Carpenter-Builder, c.1840	
157	NA	Vacant	Lot; (NC)	
158	207	House;	Greek Revival, c.1850 (C)	
159	209	House;	Greek Revival, c.1850 (C)	
160	211	House;	Greek Revival, c.1850 (C)	
161	217	House;	Bungalow, c.1915 (C)	
162	225-223	House; (C)	Carpenter-Builder, c.1880	
163	231-229	House;	Federal, c.1840 (C)	
164	235	House; (C)	Carpenter-Builder, c.1900	
165	241	House;	Bungalow, c.1910 (1996)	

CHARLOTTE STREET (East Side)

	166	NA	Vacant Lot; (NC)
	167	218	House; Greek Revival, c.1845 (C)
27	168	224	House ; Carpenter-Builder, c.1880 (R)
27	169	228	House; Italianate, c.1870 (C)
27	170	232	House; Italianate, c.1875 (N)
	171	236	House; Greek Revival, c.1830 (N)

COOK STREET (West Side)

172 321 House; Italianate, c.1865 (N)

COOK STREET (East Side)			
			No Sites
	MA	RY STR	EET (West Side)
	173	213-215	House; Federal, c.1830 (R)
26	174	217	House; Bungalow, c.1925 (C)
26	175	225	House; Federal, c.1830 (R)
	176	229	House ; Carpenter-Builder, c.1890 (C)
	177	235	House; Greek Revival/Italianate, c.1850 (C)
	178	237	House; Greek Revival, c.1850 (C)
	MA	RY STR	EET (East Side)
	179	NA	Vacant Lot; (NC)
	180	130	House; Italianate, c.1870 (N)
	181	212	House ; Carpenter-Builder, c.1875 (R)
	182	218	House; Greek Revival, c.1840 (C)
	183	226	House; Greek Revival, c.1840 (C)
	184	230	House; Carpenter-Builder, c.1880 (R)
	185	234	House; Bungalow, c.1925 (CC)
	186	236	House; Federal/Italianate, c.1830/c.1880 (N)
	LAK	E STRE	ET (West Side)
	187	317	House; Italianate, c.1870 (C)
	LAK	E STRE	ET (East Side)
			No Sites
	VIN	E STRE	ET (West Side)
	188	16?	Log Cabin; Neo-Pioneer, 1932 (C)
	189	NA	Vacant Lot; (NC)
			/ \

House; Italianate, c.1880 ()

House; Italianate, c.1880 (C)

1	192	209	Commercial Building; Modern, c.1975 (NC)
1	193	217	House; American Four-Square, c.1900 (R)
1	194	225	House; Italianate, c.1875 (R)
1	195	229	House; Stick Style, c.1880 (N)
]	196	237	House; Federal/Italianate, c.1845/c.1880 (O)
			196
	33		
	K .		7
		100	
		1	- Trail
	week and		miles and the second se
			The state of the s
		dest	Sec.
•			
	VIN	E STRE	ET (East Side)
	197	NA	Parking Lot; (NC)
	198	NA	Parking Lot; (NC)
43	199	138	House; Greek Revival, c.1860 (N)
	200	206	Commercial Building; Modern, c.1960 (NC)
	201	208	House; Gothic Revival, c.1855 (C.

	VINE STREET (East Side)			
	197	NA	Parking Lot; (NC)	
	198	NA	Parking Lot; (NC)	
43	199	138	House; Greek Revival, c.1860 (N	
	200	206	Commercial Building; Modern, c.1960 (NC)	
	201	208	House; Gothic Revival, c.1855 (C	
	202	216	House; Greek Revival, c.1840 (N	
	203	NA	Parking Lot; (NC)	
	204	NA	Parking Lot; (NC)	
	205	NA,	Parking Lot; (NC)	
	•			
WALNUT STREET (West Side)				

Vacant Lot; (NC)

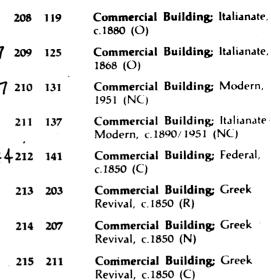
Modern, c.1860 (NC)

Commercial Building; Italianate/

206 NA

207 117

	20
	7 20
	7 21
5/	2
0 /	442
90	2
	2
7	. 2
(N) n,	*
(C) (N)	








208




190 203

5	216	215	Commercial Building; Italianate, c.1880 (R)
5	217	219	Commercial Building; Federal/ Italianate, c.1840/c.1875 (C)
5	218	221	Commercial Building; Federal/ Italianate, c.1840/c.1875 (C)
5,6	219	225	Lawrenceburg Theater; Italianate, c.1885 (O)
5	220	233	Commercial Building; Federal, c.1850 (N)
5	221	237	Commercial Building; Italianate, c.1870 (C)
4	222	MA 239	Bank; Neo-Classic, 1939 (O)
	223	301-305	Commercial Building; Greek Revival/Italianate, c.1850/c.1880 (N)









2,3	225	315	Commercial Building; Italianate, 1881 (O)
2	226	317	Commercial Building; Second Empire, c.1880 (O)
2	227	321	Commercial Building; Italianate, 1857 (O)
1	228	325	House; Federal, c.1830 (C)
1	229	327	Commercial Building; Twentieth Century Functional, c.1902 (C)
I	230	331	J.P. Falgraf's Saloon; Italianate, 1865 (N)
	231	NA	Vacant Lot; (NC)
	232	339	Commercial Building; Nineteenth Century Functional, c.1875 (C)






Klausing's Packard Garage; Art Deco, c.1930 (O) 233 345 Commercial Building: Federal, c.1840 (R) 234 353

77	

	WA	INUT S	TREET (East Side)				280
		NA.	Historical Marker; Site of Pre- Inaugural Speech from Train by Abraham Lincoln, 1861 (O)				
	255	24	Commercial Building: Indeterminate, c.1910 (C)				
	256	18	Commercial Building; Modern, c.1960 (NC)			1	
	257	14	Commercial Building; Modern, c.1956 (NC)				
	258	114	Commercial Building: Greek Revival, c.1850 (C)				
	259	118	Commercial Building; Modern, c.1970 (NC)				
	260	NA	Parking Lot; (NC)				
11	261	122-128	Commercial Building; Second Empire, c.1875 (N)				
11	262	126	Commercial Building; Federal, c.1830/c.1910 (C)				
	263	NA	Vacant Lot; (NC)		275	318-316	Commercial Building; Italianate, c.1870 (C)
44,11	264	138	Commercial Building: Italianate, c.1870 (C)		276	320	Commercial Building: Twentieth Century Functional, c.1930 (C)
	265	206	Commercial Building; Modern, c.1960 (C)		277	322	Commercial Building:
	266	208	Commercial Building; Federal, c.1840 (C)		278	326	Office Building; Modern, c.1960 (NC)
	267	210	Commercial Building; Federal, c.1850 (C)		279	338	Zion Church School; Neo-Classic, c.1945 (NC)
	268	212	Commercial Building; Italianate, c.1880 (C)	9	280	340	Zion Church; Romanesque Revival, 1867 (O)
	269	NA	Parking Lot; (NC)	9	281	344	House; Greek Revival, c.1850 (N)
10	270	230	Commercial Building; Modern, c.1970 (NC)		282	348	House; Carpenter-Builder, c.1850
10	271	240	Commercial Building; Italianate, c.1840/c.1940 (C)		283	350	House; Greek Revival, c.1845 (C)
	272	302	Commercial Building; Federal, c.1850 (C)	8	284	352	Theater; Art Moderne, 1925/1939 (N)
	273	306	Commercial Building; Modern,	8	285	358	House; Greek Revival, c.1840 (C)
			c.1980 (NC)	8	286	362	House; Italianate, c.1875 (R)
	274	NA	Vacant Lot; (NC)		207		Minisper Charles Codes Record, 2007/2008 (CD)

SHORT STREET (West Side)

m	ñ	\bar{n}	\bar{n}	Š
310 117	309 115	308	307 109	306 107
117	115		109	107
Carpenter's Union Meeting Hall;	House; Federal, c.1830 (C)	111-113 House; Federal, c.1830 (C)	House; Federal, c.1830 (C)	House; Federal, c.1820 (C)



316 NA 315 NA 314 135 Commercial Building: Modern, c.1965 (NC) Vacant Lot. (NC) Vacant Lot; (NC)

ōn

House; Federal c.1830 (C) House; Federal, c.1820 (C) 311 121

Commercial Building; Federal, c.1820 (C)

	317	213	House; Queen Anne, c.1890 (N)		SHC	ORT STR	REET (East Side)	38360	131	House; Greek Revival/Italianate,
	318	217	House; Carpenter-Builder, c.1870	34	336	112	Commercial Building; Nineteenth	2/1	BIA	c.1870 (N)
	319	NA	(C) Parking Lot; (NC)		337	NA	Century Functional, c.1880 (C) Parking Lot; (NC)		NA 141	Vacant Lot; (NC) House; Carpenter-Builder, c.1870
	320	228	Beecher Presbyterian Church;	34			• •	, , , , , , , , , , , , , , , , , , , ,	***	(R)
	320		Queen Anne, 1882 (O)	54	338	124	Fire Station; Queen Anne, 1885 (O)	363	NA ·	Vacant Lot; (NC)
	321	231	House; Queen Anne, c.1882 (C)		339	NA	Parking Lot; (NC)	364	NA	Vacant Lot; (NC)
	322	235	House; Greek Revival, c.1860 (N)		340	130	Post Office; Art Deco, 1934; Louis	365	207	House; Italianate, c.1870 (C)
30	323	237	House; Greek Revival, c.1860 (N)				A. Simon, Architect (N)	366	209	House; Carpenter-Builder, c.1875
	324 NA Vacan	Vacant Lot; (NC)		341	202	Commercial Building; Neo- Colonial Revival, c.1950 (NC)				
	325	309	House: Carpenter-Builder, c.1875		342	NA	Parking Lot; (NC)	367	213	House; Modern, c.1945 (NC)
			(M2)(C)	22				368	217-219	House; Federal, c.1820 (N)
	326	NA	Vacant Lot; (NC)	33	343	212-218	Apartment Building; Federal, c.1840 (C)	369	221	House; Carpenter-Builder, c.1870
	327	325	House; Federal, c.1820 (C)	33	344	226-230	House; Ranch, c.1965 (NC)	<i>3</i> 7 370	223	House; Carpenter-Builder, c.1870
	328	329	House; Federal, c.1820 (N)	33	345	236	House; Carpenter-Builder, c.1870	,		(E)(R)
	329	335	House; Greek Revival/Italianate, c.1840/c.1880 (C)	ند م			(R)	371	227	House; Federal, c.1840 (C)
	330	339	House; Federal, c.1830 (N)	33	346	238	House; Carpenter-Builder, c.1855 (R)	372	231	House; Federal, c.1825 📾 🖒
				33	347	240	House; Carpenter-Builder, c.1870	37373	235-237	House; Federal, c.1820 (R)
—	331	343	House; Stick Style, c.1880 (N)				(C)	37 374	239-241	House; Greek Revival, c.1840 (C)
29	332	349	House; Queen Anne, c.1880 (***)	-)	348	302	Commercial Building; Italianate,	375	301	Church; Gothic Revival, 1884 (N)+parish
28,29	333	353	House; Federal, c.1820 (N)				1869 (C)	376	309	House; Dutch Colonial Revival,
28	334	359	House; Greek Revival/Italianate, c.1870 (C)		349	310-312	, 0 , (,-;	(·)		c.1910 (C)
28	335	363	House; Second Empire, c.1870 (C)		350	318	House; Greek Revival, c.1830	(C) 377	315	House; Colonial Revival, c.1960 (AC)
,					351	320-322		378	323	House; Greek Revival/Italianate, c.1850 (N)
					352	NA	Vacant Lot; (NC)	379	329	House; Colonial Revival, c.1945 ((C)
			338		353	332	House; Greek Revival/Italianate, c.1870 (C)	380	337	House; Greek Revival, c.1840 (C)
	dia				354	334	House; Bungalow, c.1935 (C)		349	House; Greek Revival/Italianate,
	**		-		355	342-344	House; Greek Revival, c.1860 (C)	•••		c.1860 (C)
	- 4			32	356		House; Bungalow, c.1930 (C)	36 382	355	House; Bungalow, c.1930 (R)
	.II	94. V				350-352		36383	361	House; Federal, c.1830 (NC)
				-	•	360	• , ,	35,36384	365	House; Greek Revival, c.1840 (C)
							. ,	FIN	/ STRFF	T (East Side)
					ELN	1 STREE	STREET (West Side)			•
				38	359	127	House; Queen Anne, c.1890 (C)	<i>3</i> 85	NA	Historical Marker; Site of Whitewater Canal, 1836-47 (N)
							•	386	36	House; Federal, c.1820 (N)

17,40 367 108 William H. O'Brien House; Greek Revival, c.1840 (O)

393 386 118 House; Italianate, c.1860 (O)


399 130 House; Federal, c.1820 (N)

490 132 House; Greek Revival/Italianate, c.1835/c.1860 (N)

391 134 House; Carpenter-Builder, c.1890 (C)

492 136 House; American Four-Square, c.1920 (N)





200